Bridges and Major Retaining Structures









BUSCONNECTS DUBLIN CORE BUS CORRIDORS INFRASTRUCTURE WORKS

TALLAGHT/CLONDALKIN TO CITY CENTRE CORE BUS CORRIDOR SCHEME

BRIDGES & RETAINING STRUCTURES

DRAWING SERIES NUMBER(S)

BCIDA-ACM-STR IX-0809 XX 00-DR-CB-0001 BCIDA-ACM-STR KP-0809 XX 00-DR-CB-0001 BCIDA-ACM-STR GA-0809 BR 00-DR-CB-0201 BCIDA-ACM-STR GA-0809 BR 00-DR-CB-0202 BCIDA-ACM-STR_GA-0809_BR_00-DR-CB-0101 BCIDA-ACM-STR GA-0809 BR 00-DR-CB-0102 BCIDA-ACM-STR GA-0809 RW 00-DR-CB-0121 BCIDA-ACM-STR GA-0809 RW 00-DR-CB-0131 BCIDA-ACM-STR_GA-0809_RW_00-DR-CB-0141 BCIDA-ACM-STR_GA-0809_RW_00-DR-CB-0101 BCIDA-ACM-STR GA-0809 RW 00-DR-CB-0102 BCIDA-ACM-STR_GA-0809_RW_00-DR-CB-0111

DRAWING SERIES DESCRIPTION

TALLAGHT/CLONDALKIN TO CITY CENTRE. BRIDGES & RETAINING STRUCTURES. COVER SHEET TALLAGHT/CLONDALKIN TO CITY CENTRE. BRIDGES & RETAINING STRUCTURES. KEY PLAN TALLAGHT/CLONDALKIN TO CITY CENTRE. ST01 GREENHILLS ROAD PEDESTRIAN AND CYCLE BRIDGES. PLAN TALLAGHT/CLONDALKIN TO CITY CENTRE. ST01 GREENHILLS ROAD PEDESTRIAN AND CYCLE BRIDGES. DETAILS TALLAGHT/CLONDALKIN TO CITY CENTRE. ST02 NAAS ROAD PEDESTRIAN AND CYCLE BRIDGE. PLAN TALLAGHT/CLONDALKIN TO CITY CENTRE. ST02 NAAS ROAD PEDESTRIAN AND CYCLE BRIDGE. DETAILS TALLAGHT/CLONDALKIN TO CITY CENTRE. RW01 CALMOUNT ROAD RETAINING WALL NO.1. GENERAL ARRANGEMNT TALLAGHT/CLONDALKIN TO CITY CENTRE. RW02 CALMOUNT ROAD RETAINING WALL NO.2. GENERAL ARRANGEMENT TALLAGHT/CLONDALKIN TO CITY CENTRE. RW03 LONG MILE ROAD RETAINING WALL. GENERAL ARRANGEMENT TALLAGHT/CLONDALKIN TO CITY CENTRE. RW04 NAAS ROAD RETAINING WALL NO.1. PLAN TALLAGHT/CLONDALKIN TO CITY CENTRE. RW04 NAAS ROAD RETAINING WALL NO.1. DETAILS TALLAGHT/CLONDALKIN TO CITY CENTRE. RW05 NAAS ROAD RETAINING WALL NO.2. GENERAL ARRANGEMENT

confidential and the copyright in it is owned by NTA. This drawing must not be either loaned, copied or otherwise reproduced in whole or in part or used for any purpose without the prior permission of NTA. This drawing is to be used for the design element identified in the titlebox. Other information shown is to be considered

indicative only. The drawing is to be read in conjunction with all other relevant design drawings. O.S. data used for plans are printed under © Ordnance Survey Ireland Government of Ireland. All rights reserved. Licence Number 2023/OSi_NMA_180 National Transport Authority. All elevations are in metres and relate to OSi Geoid Model (OSGM15) Malin Head. All Co-ordinates are in Irish

Transverse Mercator Grid (ITM) as defined by OSi active local e. GPS station. Information concerning the position of apparatus shown on this drawing is based on drawings supplied by the utility owners and/or the utility works contractor, whilst every care has been taken in the preparation of this drawing, positions should be taken as approximate and are intended for general guidance only and no representation is made by the NTA as to the accuracy, completeness, sufficiency or otherwise of this drawing and the position of the apparatus. The information

contained herein does not purport to be comprehensive or final

as the apparatus is subject to being altered and/or superceded.

Recipients should not rely on this information. Any liabilities

are hereby expressly disclaimed.

The information contained herein has been provided by the NTA but does not purport to be comprehensive or final. Recipients should not rely on the information. Neither the NTA nor any of its directors, officers, employees, agents, stakeholders or advisers make any representation or warranty as to, or accept any liability or responsibility in relation to, the adequacy, accuracy, reasonableness or completeness of the information provided as part of this document or any matter on which the information is based (including but not limited to loss or damage arising as a result of reliance by recipients on the information or any part of it). Any liabilities are hereby expressly disclaimed.



Drn Chk'd App'd RM AD CA ISSUE FOR PHASE 4: PLANNING 23/03/23

Údarás Náisiúnta Iompair National Transport Authority

Project Code

BCIDA

N/A

Originator Code

ACM

Engineering Designer **AECOM**

Checked

A.DUGGAN

MACDONALD

Approved

BUSCONNECTS DUBLIN CORE BUS CORRIDORS INFRASTRUCTURE WORKS

BCIDA-ACM-STR IX-0809 XX 00-DR-CB-0001

TALLAGHT/CLONDALKIN TO CITY CENTRE SCHEME **BRIDGES & RETAINING STRUCTURES COVER SHEET**

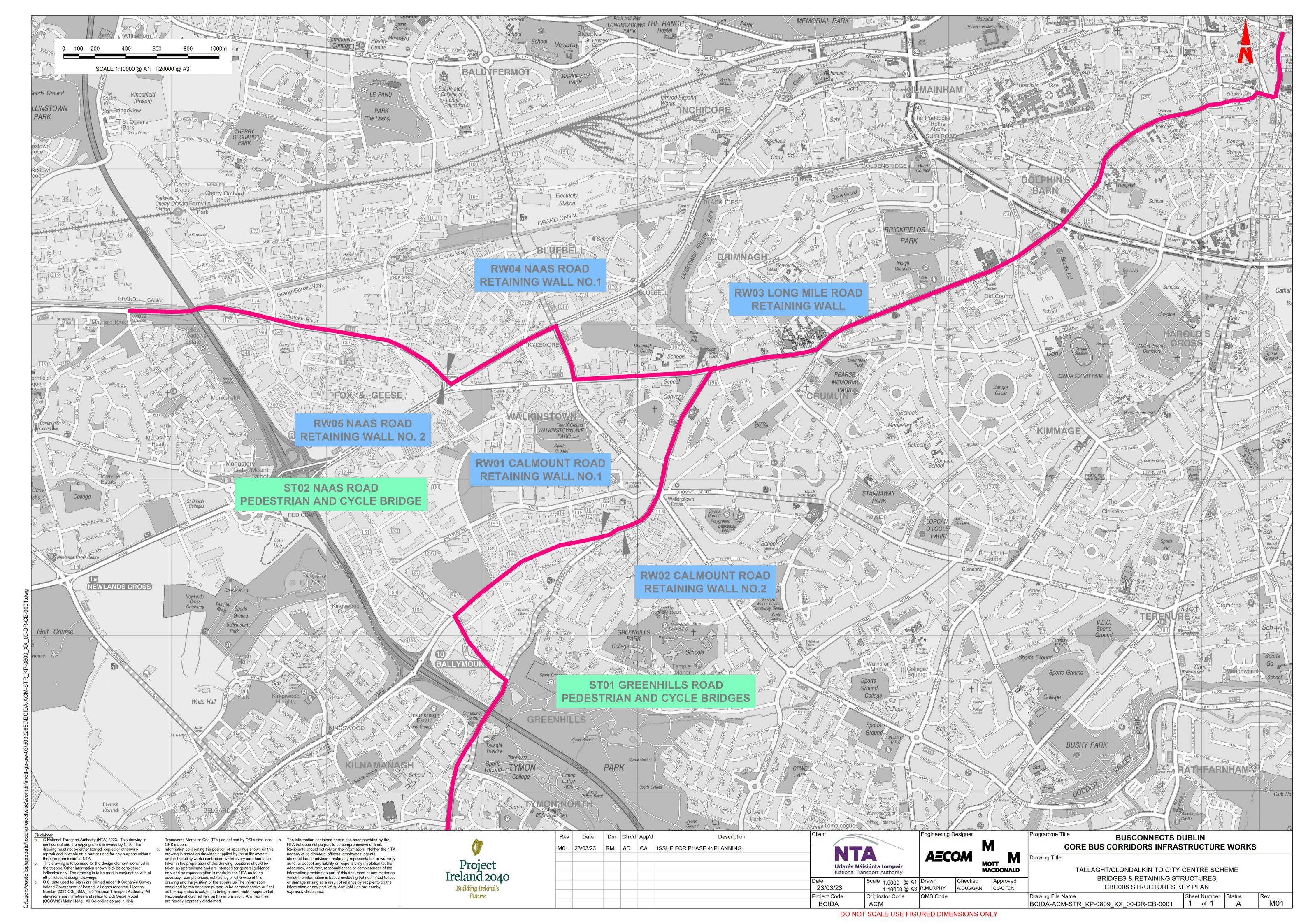
Sheet Number | Status

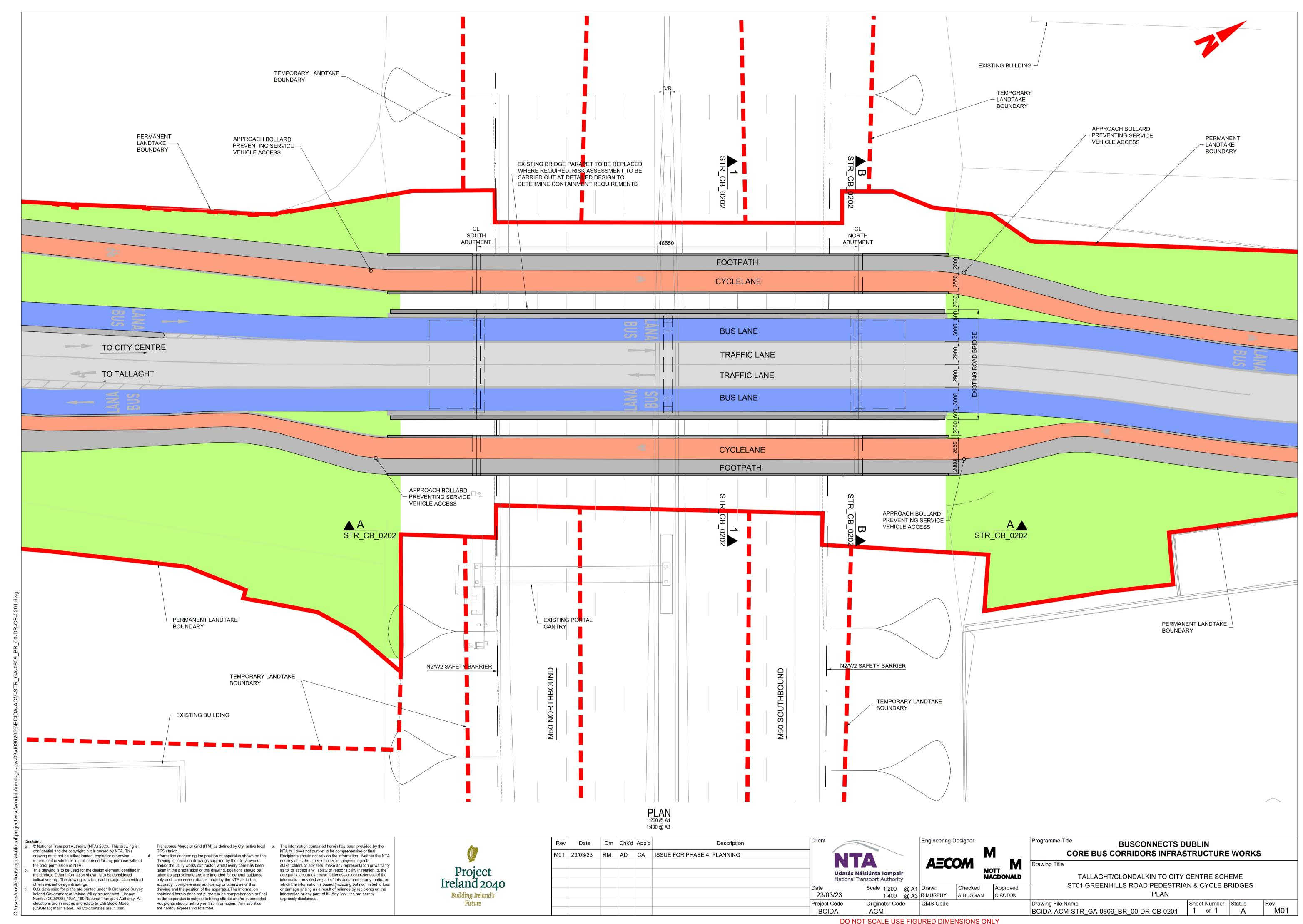
01 of 01

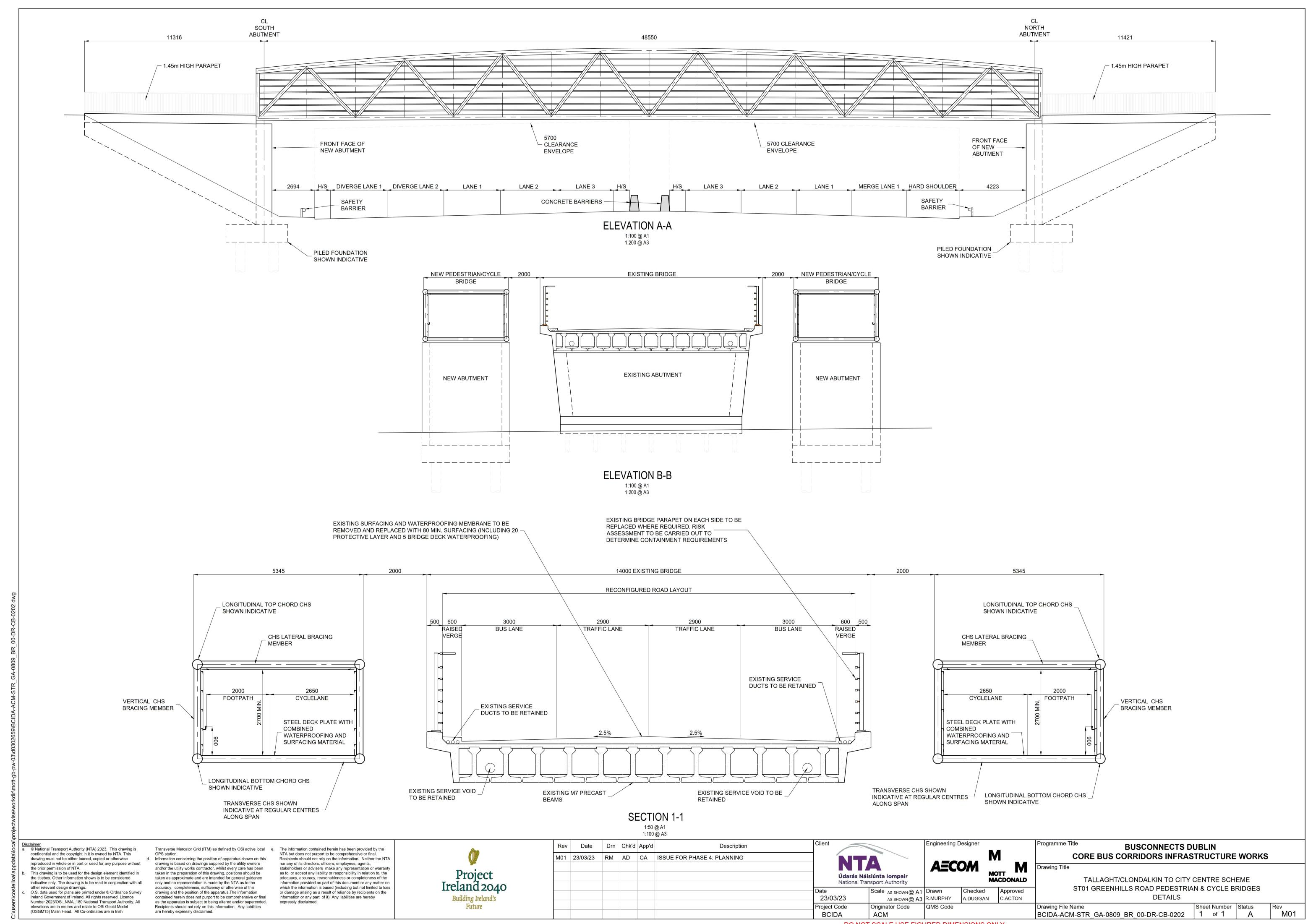
@ A1 | Drawn

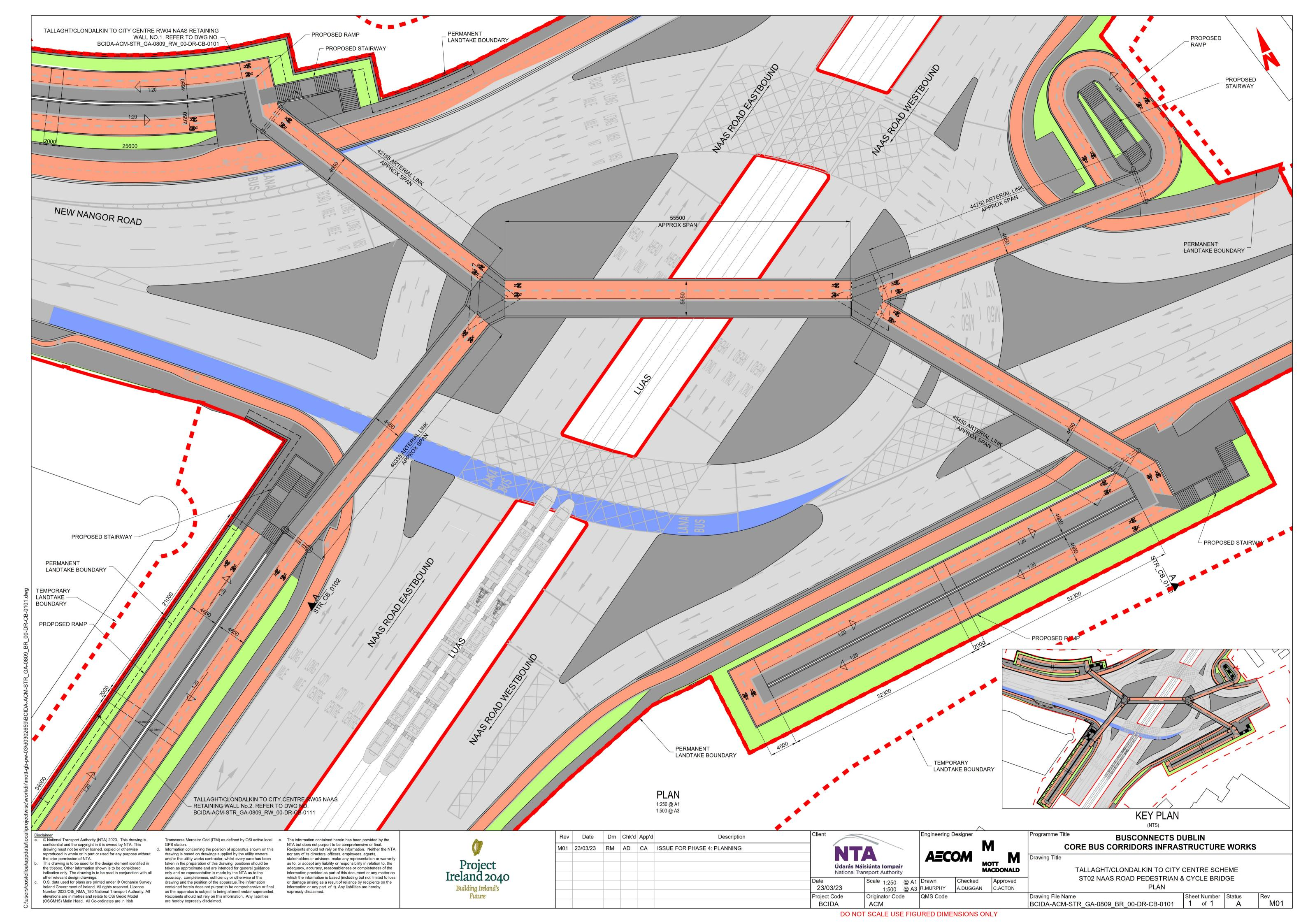
@ A3 R.MURPHY

QMS Code





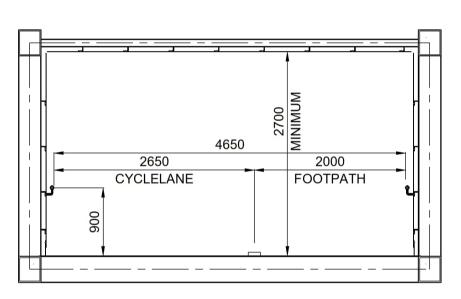




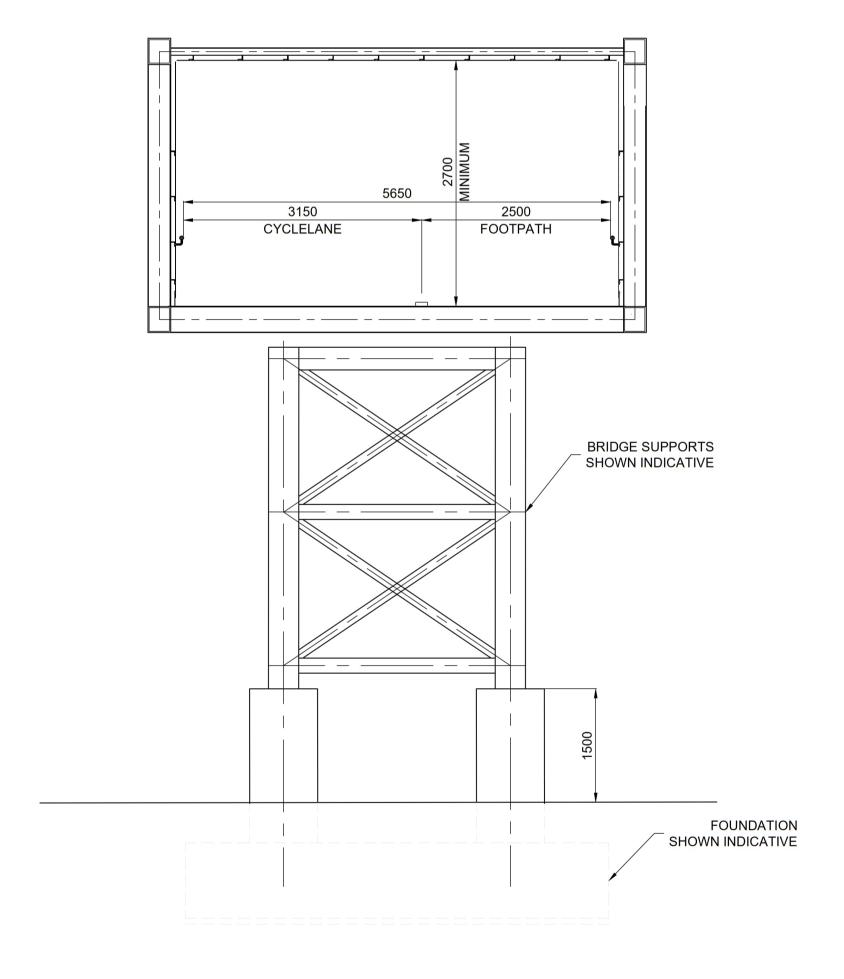
DEVELOPED ELEVATION A-A 1:250 @ A1 1:500 @ A3

CYCLELANE FOOTPATH

TYPICAL SECTION THROUGH CENTRAL SPAN 1:50 @ A1 1:100 @ A3



TYPICAL SECTION THROUGH ARTERIAL LINK SPAN 1:50 @ A1 1:100 @ A3



TYPICAL SECTION THROUGH MAIN FOOTBRIDGE SUPPORT 1:50 @ A1 1:100 @ A3

BCIDA-ACM-STR GA-0809 BR 00-DR-CB-0102

Sheet Number | Status

<u>Disclaimer</u>
a. © National Transport Authority (NTA) 2023. This drawing is confidential and the copyright in it is owned by NTA. This drawing must not be either loaned, copied or otherwise reproduced in whole or in part or used for any purpose without the prior permission of NTA. This drawing is to be used for the design element identified in the titlebox. Other information shown is to be considered

indicative only. The drawing is to be read in conjunction with all other relevant design drawings. O.S. data used for plans are printed under © Ordnance Survey drawing and the position of the apparatus. The information Ireland Government of Ireland. All rights reserved. Licence contained herein does not purport to be comprehensive or final Number 2023/OSi_NMA_180 National Transport Authority. All as the apparatus is subject to being altered and/or superceded. elevations are in metres and relate to OSi Geoid Model (OSGM15) Malin Head. All Co-ordinates are in Irish Recipients should not rely on this information. Any liabilities are hereby expressly disclaimed.

Transverse Mercator Grid (ITM) as defined by OSi active local e. The information contained herein has been provided by the GPS station. d. Information concerning the position of apparatus shown on this drawing is based on drawings supplied by the utility owners and/or the utility works contractor, whilst every care has been taken in the preparation of this drawing, positions should be taken as approximate and are intended for general guidance only and no representation is made by the NTA as to the accuracy, completeness, sufficiency or otherwise of this

NTA but does not purport to be comprehensive or final. Recipients should not rely on the information. Neither the NTA nor any of its directors, officers, employees, agents, stakeholders or advisers make any representation or warranty as to, or accept any liability or responsibility in relation to, the adequacy, accuracy, reasonableness or completeness of the information provided as part of this document or any matter on which the information is based (including but not limited to loss or damage arising as a result of reliance by recipients on the information or any part of it). Any liabilities are hereby expressly disclaimed.



F	Rev	Date	Drn	Chk'd	App'd	Description	Client
М	101	23/03/23	RM	AD	CA	ISSUE FOR PHASE 4: PLANNING	N
							Údar a Nation
							Date 23/03/23
							Project Code BCIDA

BUSCONNECTS DUBLIN CORE BUS CORRIDORS INFRASTRUCTURE WORKS **AECOM** MOTT MACDONALD TALLAGHT/CLONDALKIN TO CITY CENTRE SCHEME ST02 NAAS ROAD PEDESTRIAN & CYCLE BRIDGE Scale AS SHOWN @ A1 Drawn Checked Approved AS SHOWN @ A3 R.MURPHY **DETAILS** A.DUGGAN C.ACTON QMS Code Drawing File Name

Údarás Náisiúnta Iompair

National Transport Authority

Originator Code

ACM

