Bus Interchange





BUSCONNECTS DUBLIN CORE BUS CORRIDORS INFRASTRUCTURE WORKS

TALLAGHT/CLONDALKIN TO CITY CENTRE CORE BUS CORRIDOR SCHEME

DRAWING SERIES NUMBER(S)

BCIDA-ACM-BLD_IX-0809_XX_00-DR-AA-0001 BCIDA-ACM-BLD_AR-0809_IN_00-DR-AA-0001 BCIDA-ACM-BLD AR-0809 IN 00-DR-AA-0002 BCIDA-ACM-BLD AR-0809 IN 00-DR-AA-0003 BCIDA-ACM-BLD AR-0809 IN 00-DR-AA-0004 BCIDA-ACM-BLD_AR-0809_IN_00-DR-AA-0005 BCIDA-ACM-BLD_AR-0809_IN_00-DR-AA-0006

BUS INTERCHANGE

DRAWING SERIES DESCRIPTION

TALLAGHT/CLONDALKIN TO CITY CENTRE SCHEME. BUS INTERCHANGE TALLAGHT. COVER SHEET

TALLAGHT/CLONDALKIN TO CITY CENTRE SCHEME. BUS INTERCHANGE TALLAGHT. PROPOSED SITE PLAN

TALLAGHT/CLONDALKIN TO CITY CENTRE SCHEME. BUS INTERCHANGE TALLAGHT.PROPOSED GROUND PLAN AND ROOF PLAN

TALLAGHT/CLONDALKIN TO CITY CENTRE SCHEME, BUS INTERCHANGE TALLAGHT, PROPOSED LAYOUT SECTIONS

TALLAGHT/CLONDALKIN TO CITY CENTRE SCHEME. BUS INTERCHANGE TALLAGHT. PROPOSED DETAIL ELEVATIONS

TALLAGHT/CLONDALKIN TO CITY CENTRE SCHEME. BUS INTERCHANGE TALLAGHT. ARCHITECTURAL IMAGES

TALLAGHT/CLONDALKIN TO CITY CENTRE SCHEME. BUS INTERCHANGE TALLAGHT. PROPOSED UTILITIES PLAN

© National Transport Authority (NTA) 2023. This drawing is confidential and the copyright in it is owned by NTA. This drawing must not be either loaned, copied or otherwise reproduced in whole or in part or used for any purpose without the prior permission of NTA. This drawing is to be used for the design element identified in the titlebox. Other information shown is to be considered indicative only. The drawing is to be read in conjunction with all

d. Information concerning the position of apparatus shown on this drawing is based on drawings supplied by the utility owners and/or the utility works contractor, whilst every care has been taken in the preparation of this drawing, positions should be taken as approximate and are intended for general guidance only and no representation is made by the NTA as to the other relevant design drawings. accuracy, completeness, sufficiency or otherwise of this O.S. data used for plans are printed under © Ordnance Survey drawing and the position of the apparatus. The information Ireland Government of Ireland. All rights reserved. Licence contained herein does not purport to be comprehensive or final Number 2023/OSi_NMA_180 National Transport Authority. All as the apparatus is subject to being altered and/or superceded. elevations are in metres and relate to OSi Geoid Model Recipients should not rely on this information. Any liabilities (OSGM15) Malin Head. All Co-ordinates are in Irish are hereby expressly disclaimed.

GPS station.

Transverse Mercator Grid (ITM) as defined by OSi active local e. The information contained herein has been provided by the NTA but does not purport to be comprehensive or final. Recipients should not rely on the information. Neither the NTA nor any of its directors, officers, employees, agents, stakeholders or advisers make any representation or warranty as to, or accept any liability or responsibility in relation to, the adequacy, accuracy, reasonableness or completeness of the information provided as part of this document or any matter on which the information is based (including but not limited to loss or damage arising as a result of reliance by recipients on the information or any part of it). Any liabilities are hereby



Drn Chk'd App'd EM AD CA ISSUE FOR STAGE 4: PLANNING 23/03/23 Project Code

Údarás Náisiúnta Iompair National Transport Authority

BCIDA

N/A

Originator Code

ACM

AECOM

Checked

A.DUGGAN

Engineering Designer

@ A1 | Drawn

@ A3 E.MINCHER

QMS Code

MOTT MACDONALD

Approved

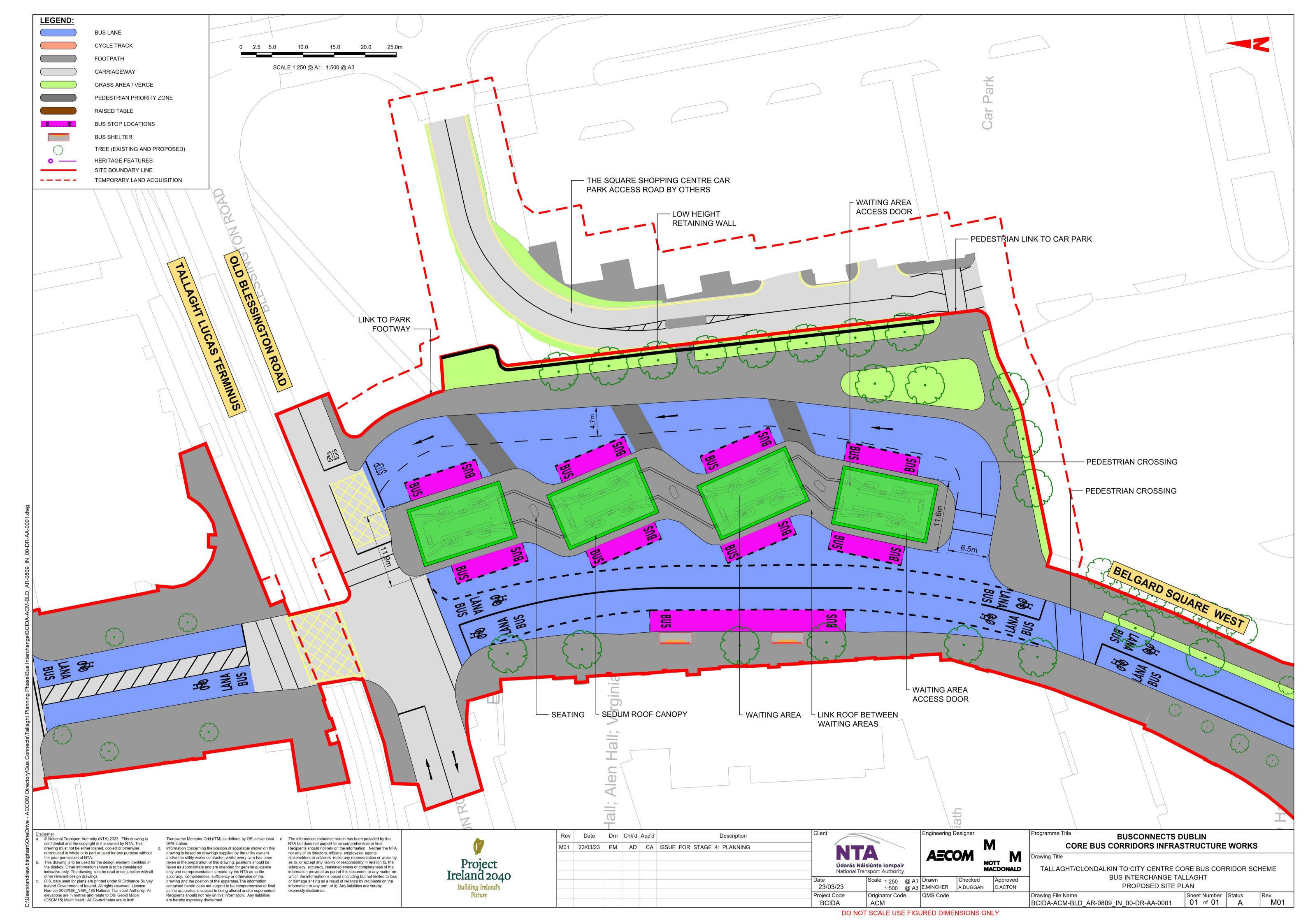
BUSCONNECTS DUBLIN CORE BUS CORRIDORS INFRASTRUCTURE WORKS

TALLAGHT/CLONDALKIN TO CITY CENTRE SCHEME **BUS INTERCHANGE COVER SHEET**

Sheet Number | Status

01 of 01 A

BCIDA-ACM-BLD IX-0809 XX 00-DR-AA-0001

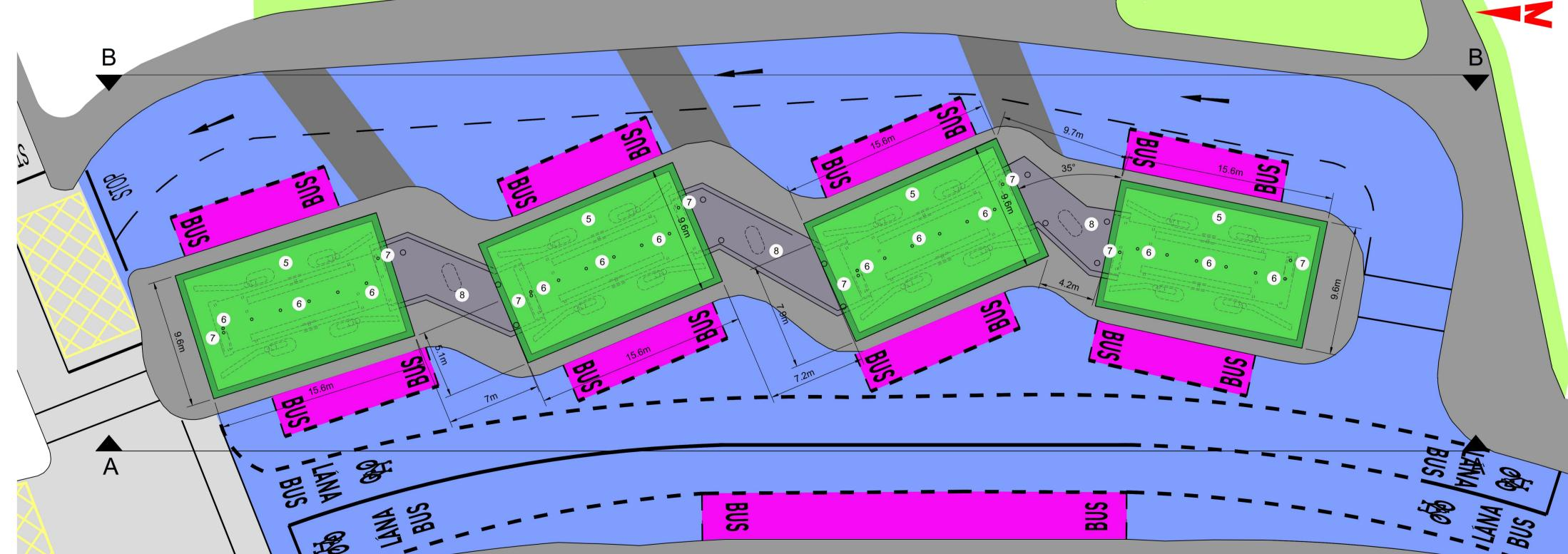




0002

PROPOSED GROUND FLOOR PLAN

1:200



02

PROPOSED ROOF PLAN

0002

1:200

 Stational Transport Authority (NTA) 2023. This drawing is confidential and the copyright in it is owned by NTA. This drawing must not be either loaned, copied or otherwise reproduced in whole or in part or used for any purpose without the prior permission of NTA. This drawing is to be used for the design element identified in

the titlebox. Other information shown is to be considered indicative only. The drawing is to be read in conjunction with all other relevant design drawings.
O.S. data used for plans are printed under © Ordnance Survey Ireland Government of Ireland. All rights reserved. Licence Number 2023/OSi_NMA_180 National Transport Authority. All elevations are in metres and relate to OSi Geoid Model (OSGM15) Malin Head. All Co-ordinates are in Irish

Transverse Mercator Grid (ITM) as defined by OSi active local e. The information contained herein has been provided by the GPS station. d. Information concerning the position of apparatus shown on this drawing is based on drawings supplied by the utility owners and/or the utility works contractor, whilst every care has been taken in the preparation of this drawing, positions should be taken as approximate and are intended for general guidance only and no representation is made by the NTA as to the accuracy, completeness, sufficiency or otherwise of this drawing and the position of the apparatus. The information contained herein does not purport to be comprehensive or final as the apparatus is subject to being altered and/or superceded.

Recipients should not rely on this information. Any liabilities

are hereby expressly disclaimed.

NTA but does not purport to be comprehensive or final.
Recipients should not rely on the information. Neither the NTA nor any of its directors, officers, employees, agents, stakeholders or advisers make any representation or warranty as to, or accept any liability or responsibility in relation to, the adequacy, accuracy, reasonableness or completeness of the information provided as part of this document or any matter on which the information is based (including but not limited to loss or damage arising as a result of reliance by recipients on the information or any part of it). Any liabilities are hereby expressly disclaimed.



					·	
M01	23/03/23	EM	AD	CA	ISSUE FOR STAGE 4: PLANNING	
						Úda Nati
						Date
						23/03/23
						Project Code
.						BCIDA

Description

Rev Date Drn Chk'd App'd

Údarás Náisiúnta Iompair National Transport Authority

Originator Code

Engineering Designer M **AECOM**

MOTT MACDONALD Scale 1:200 @ A1 Drawn Checked Approved 1:400 @ A3 E.MINCHER A.DUGGAN C.ACTON Approved

BUSCONNECTS DUBLIN CORE BUS CORRIDORS INFRASTRUCTURE WORKS

TALLAGHT/CLONDALKIN TO CITY CENTRE CORE BUS CORRIDOR SCHEME BUS INTERCHANGE TALLAGHT

SCALE 1:200 @ A1; 1:400 @ A3

BCIDA-ACM-BLD_AR-0809_IN_00-DR-AA-0002

LEGEND:

BUS LANE

CYCLE TRACK

CARRIAGEWAY

RAISED TABLE

BUS SHELTER

NUMBERED LEGEND:

3 - WAITING ROOM ACCESS

6 - FALL ARREST SYSTEM

8 - LINK CANOPY

4 - SEATING

2 - TOUCH SCREEN AND TIMETABLE DISPLAY

5 - SEDUM OR EQUIVALENT GREEN ROOF

7 - CONCEALED RAIN WATER OUTLET

GRASS AREA / VERGE

BUS STOP LOCATIONS

HERITAGE FEATURES

SITE BOUNDARY LINE

PEDESTRIAN PRIORITY ZONE

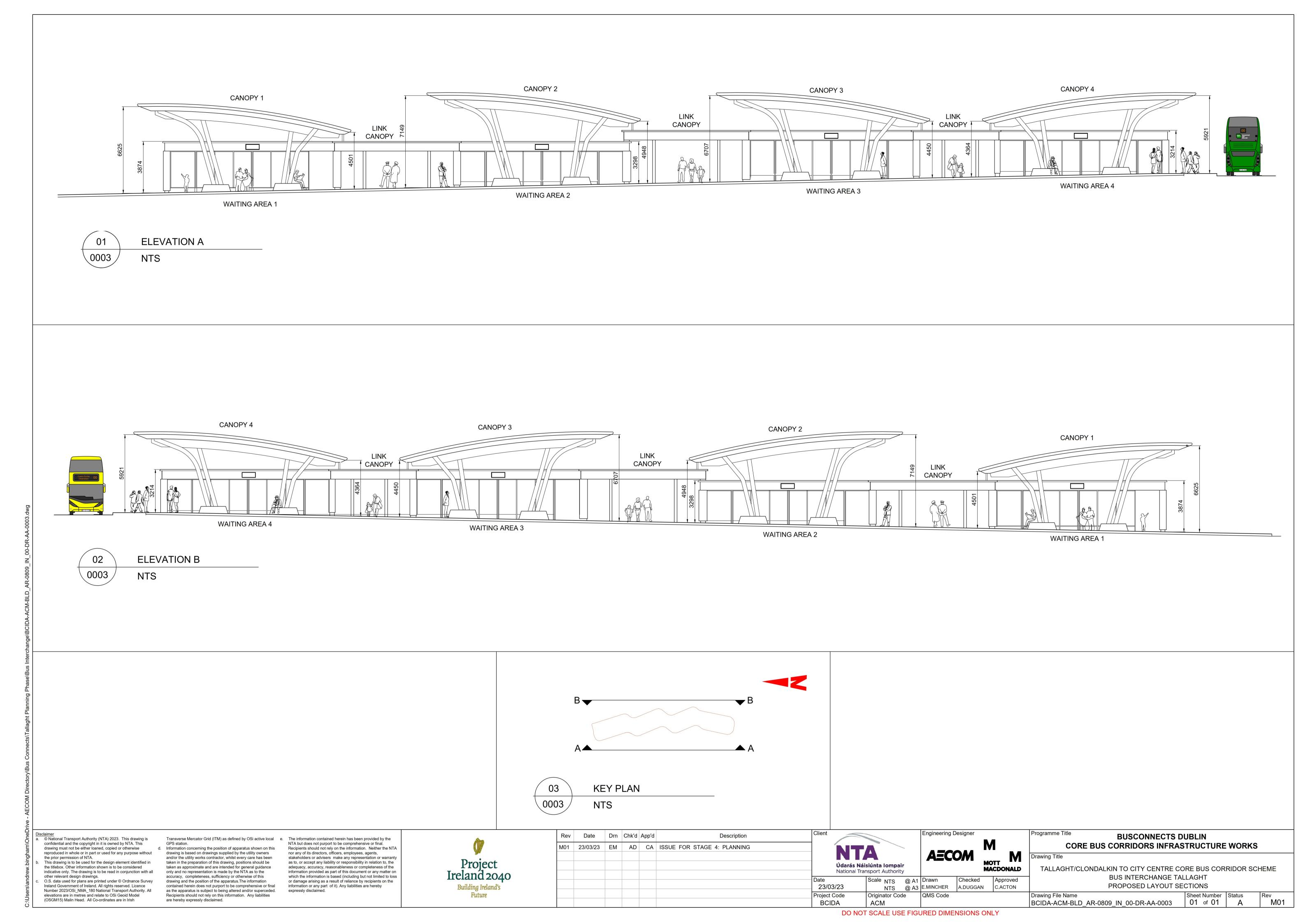
TREE (EXISTING AND PROPOSED)

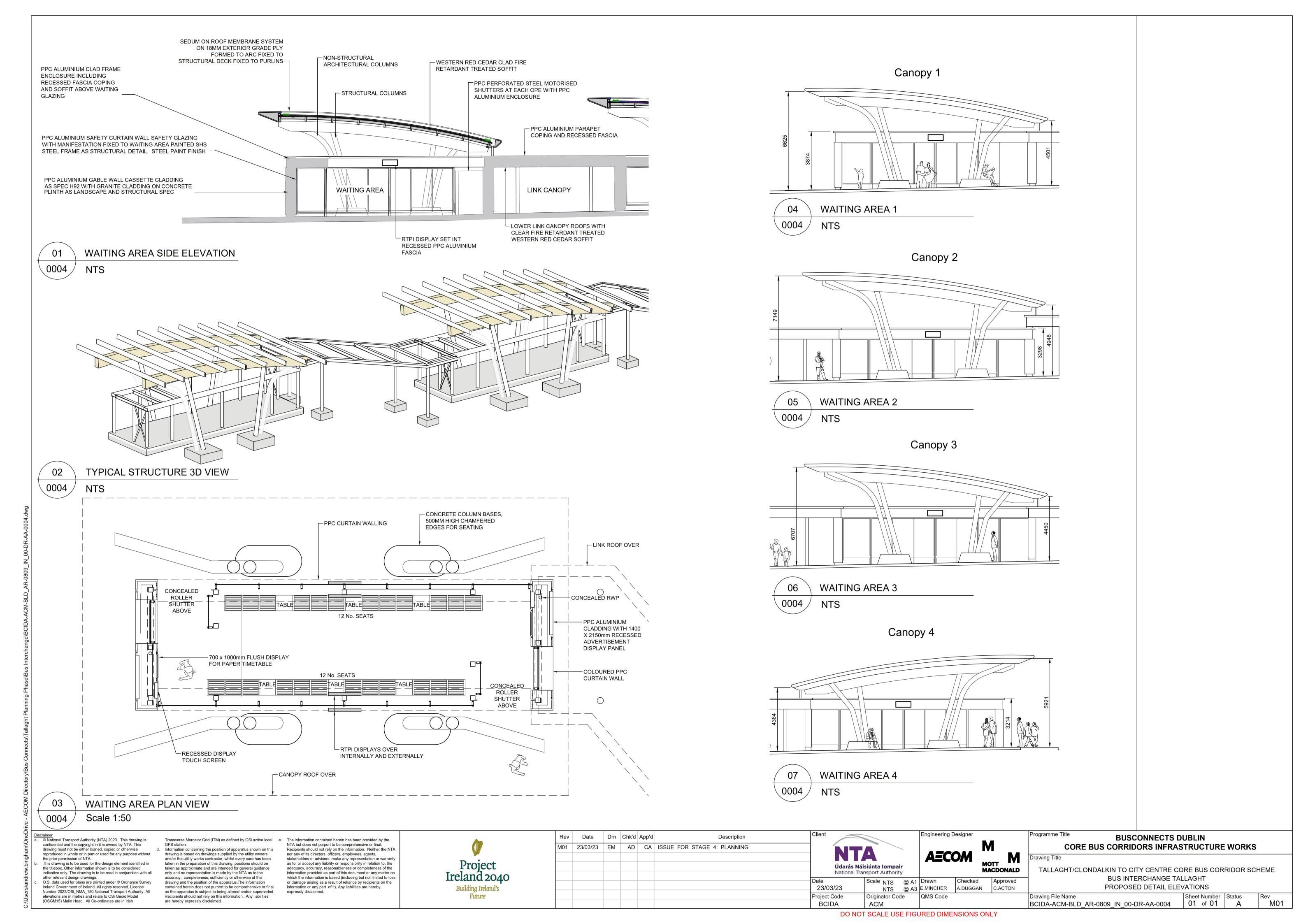
TEMPORARY LAND ACQUISITION

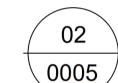
FOOTPATH

PROPOSED GROUND PLAN AND ROOF PLAN

Sheet Number Status
01 of 01 A








VIEW 2

VIEW 4

VIEW 1



VIEW 3

Disclaimer

a.

National Transport Authority (NTA) 2023. This drawing is confidential and the copyright in it is owned by NTA. This drawing must not be either loaned, copied or otherwise reproduced in whole or in part or used for any purpose without the prior permission of NTA. the prior permission of NTA.

This drawing is to be used for the design element identified in the titlebox. Other information shown is to be considered indicative only. The drawing is to be read in conjunction with all other relevant design drawings.

O.S. data used for plans are printed under © Ordnance Survey Ireland Government of Ireland. All rights reserved. Licence

Number 2023/OSi NMA 180 National Transport Authority. All

elevations are in metres and relate to OSi Geoid Model (OSGM15) Malin Head. All Co-ordinates are in Irish

GPS station.

d. Information concerning the position of apparatus shown on this drawing is based on drawings supplied by the utility owners and/or the utility works contractor, whilst every care has been taken in the preparation of this drawing, positions should be taken as approximate and are intended for general guidance only and no representation is made by the NTA as to the accuracy, completeness, sufficiency or otherwise of this drawing and the position of the apparatus. The information contained herein does not purport to be comprehensive or final as the apparatus is subject to being altered and/or superceded. Recipients should not rely on this information. Any liabilities

are hereby expressly disclaimed.

Transverse Mercator Grid (ITM) as defined by OSi active local e. The information contained herein has been provided by the NTA but does not purport to be comprehensive or final.
Recipients should not rely on the information. Neither the NTA nor any of its directors, officers, employees, agents, stakeholders or advisers make any representation or warranty as to, or accept any liability or responsibility in relation to, the adequacy, accuracy, reasonableness or completeness of the information provided as part of this document or any matter on which the information is based (including but not limited to loss or damage arising as a result of reliance by recipients on the information or any part of it). Any liabilities are hereby expressly disclaimed.



Client	Description	App'd	Chk'd	Drn	Date	Rev
	ISSUE FOR STAGE 4: PLANNING	CA	AD	EM	23/03/23	M01
Údar						
Natio						
Date 23/03/23						
Project Code						

nt	
	NTA
	Údarás Náisiúnta Iompair
	National Transport Authority

Engineering Designer **AECOM**

MOTT MACDONALD Scale N/A @ A1 Drawn Checked Approved C.ACTON Checked Approved

BUSCONNECTS DUBLIN CORE BUS CORRIDORS INFRASTRUCTURE WORKS

Drawing File Name
BCIDA-ACM-BLD_AR-0809_IN_00-DR-AA-0005

TALLAGHT/CLONDALKIN TO CITY CENTRE CORE BUS CORRIDOR SCHEME BUS INTERCHANGE TALLAGHT ARCHITECTUAL IMAGES

Sheet Number Status 01 of 01 A

BCIDA ACM DO NOT SCALE USE FIGURED DIMENSIONS ONLY

Originator Code

