





BUSCONNECTS DUBLIN CORE BUS CORRIDORS INFRASTRUCTURE WORKS

TALLAGHT/CLONDALKIN TO CITY CENTRE CORE BUS CORRIDOR SCHEME

TYPICAL CROSS SECTIONS

DRAWING SERIES NUMBER(S)

BCIDA-ACM-GEO_IX-0809_XX_00-DR-CR-0002

BCIDA-ACM-GEO_CS-0809_XX_00-DR-CR-0001 to 0028

DRAWING SERIES DESCRIPTION

TALLAGHT/CLONDALKIN TO CITY CENTRE CORE BUS CORRIDOR SCHEME. TYPICAL CROSS SECTIONS. COVER SHEET

TALLAGHT/CLONDALKIN TO CITY CENTRE CCORE BUS CORRIDOR SCHEME. TYPICAL CROSS SECTIONS

© National Transport Authority (NTA) 2023. This drawing is confidential and the copyright in it is owned by NTA. This drawing must not be either loaned, copied or otherwise the prior permission of NTA.

reproduced in whole or in part or used for any purpose without This drawing is to be used for the design element identified in the titlebox. Other information shown is to be considered indicative only. The drawing is to be read in conjunction with all other relevant design drawings. O.S. data used for plans are printed under © Ordnance Survey Ireland Government of Ireland. All rights reserved. Licence Number 2023/OSi_NMA_180 National Transport Authority. All elevations are in metres and relate to OSi Geoid Model (OSGM15) Malin Head. All Co-ordinates are in Irish

Transverse Mercator Grid (ITM) as defined by OSi active local e. d. Information concerning the position of apparatus shown on this drawing is based on drawings supplied by the utility owners and/or the utility works contractor, whilst every care has been taken in the preparation of this drawing, positions should be taken as approximate and are intended for general guidance only and no representation is made by the NTA as to the accuracy, completeness, sufficiency or otherwise of this drawing and the position of the apparatus. The information contained herein does not purport to be comprehensive or final as the apparatus is subject to being altered and/or superceded.

Recipients should not rely on this information. Any liabilities

The information contained herein has been provided by the NTA but does not purport to be comprehensive or final. Recipients should not rely on the information. Neither the NTA nor any of its directors, officers, employees, agents. stakeholders or advisers make any representation or warranty as to, or accept any liability or responsibility in relation to, the adequacy, accuracy, reasonableness or completeness of the information provided as part of this document or any matter on which the information is based (including but not limited to loss or damage arising as a result of reliance by recipients on the information or any part of it). Any liabilities are hereby



M01 21/03/23 EM AD CA ISSUE FOR PHASE 4: PLANNING

Drn Chk'd App'd

Údarás Náisiúnta Iompair National Transport Authority

21/03/23

Project Code

Engineering Designer **AECOM**

A.DUGGAN

MOTT MACDONALD

BUSCONNECTS DUBLIN CORE BUS CORRIDORS INFRASTRUCTURE WORKS

BCIDA-ACM-GEO IX-0809 XX_00-DR-CR-0002

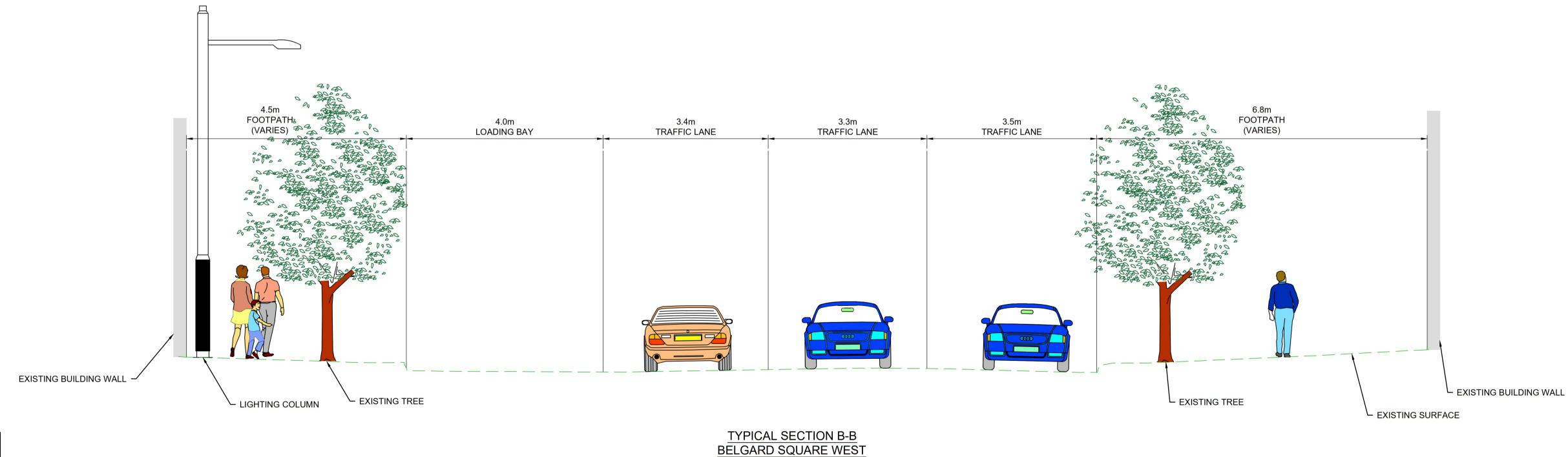
TALLAGHT/CLONDALKIN TO CITY CENTRE CORE BUS CORRIDOR SCHEME TYPICAL CROSS SECTIONS **COVER SHEET**

Sheet Number Status
01 of 01 A

N/A @ A3 E.MINCHER

Scale _{N/A} @ A1 Drawn

Originator Code



LOCATED ON GA SHEET 02

DRAWING REF: BCIDA-ACM-GEO_GA-0809_XX_00-DR-CR-0002

- ADDITIONAL PROPOSED SCHEME INFORMATION AVAILABLE ON THE DRAWING SERIES PROVIDED WITHIN VOLUME III OF THE ENVIRONMENTAL
- IMPACT ASSESSMENT REPORT (EIAR).
 WHERE PROPERTY LINE ADJUSTMENTS ARE PROPOSED, NEW BOUNDARY
 WALLS ARE PROPOSED TO MATCH EXISTING UNLESS OTHERWISE DETERMINED IN CONSULTATION WITH THE LANDOWNER.

Solutional Transport Authority (NTA) 2023. This drawing is confidential and the copyright in it is owned by NTA. This drawing must not be either loaned, copied or otherwise reproduced in whole or in part or used for any purpose without the prior permission of NTA.

- This drawing is to be used for the design element identified in indicative only. The drawing is to be read in conjunction with all O.S. data used for plans are printed under © Ordnance Survey Number 2023/OSi_NMA_180 National Transport Authority. All
- the titlebox. Other information shown is to be considered other relevant design drawings. Ireland Government of Ireland. All rights reserved. Licence elevations are in metres and relate to OSi Geoid Model (OSGM15) Malin Head. All Co-ordinates are in Irish
- Transverse Mercator Grid (ITM) as defined by OSi active local e. The information contained herein has been provided by the GPS station. d. Information concerning the position of apparatus shown on this drawing is based on drawings supplied by the utility owners and/or the utility works contractor, whilst every care has been taken in the preparation of this drawing, positions should be taken as approximate and are intended for general guidance only and no representation is made by the NTA as to the accuracy, completeness, sufficiency or otherwise of this drawing and the position of the apparatus. The information contained herein does not purport to be comprehensive or final as the apparatus is subject to being altered and/or superceded.

Recipients should not rely on this information. Any liabilities

NTA but does not purport to be comprehensive or final.
Recipients should not rely on the information. Neither the NTA nor any of its directors, officers, employees, agents, stakeholders or advisers make any representation or warranty as to, or accept any liability or responsibility in relation to, the adequacy, accuracy, reasonableness or completeness of the information provided as part of this document or any matter on which the information is based (including but not limited to loss or damage arising as a result of reliance by recipients on the information or any part of it). Any liabilities are hereby expressly disclaimed.

Project Ireland 2040
11e1a11u 2040
Building Ireland's
Future

	Rev	Date	Drn	Chk'd	App'd	Description	Client
	M01	21/03/23	EM	AD	CA	ISSUE FOR PHASE 4: PLANNING	
							Údará Nation
lO.							Date
							21/03/23
							Project Code
							D C I D A

Údarás Náisiúnta Iompair National Transport Authority Scale _{1:50} @ A1 Drawn 1:100 @ A3 E.MINCHER A.DUGGAN C.ACTON

Originator Code

Engineering Designer **AECOM**

Checked

MOTT MACDONALD

Approved

BUSCONNECTS DUBLIN CORE BUS CORRIDORS INFRASTRUCTURE WORKS

Drawing File Name

BCIDA-ACM-GEO_CS-0809_XX_00-DR-CR-0001

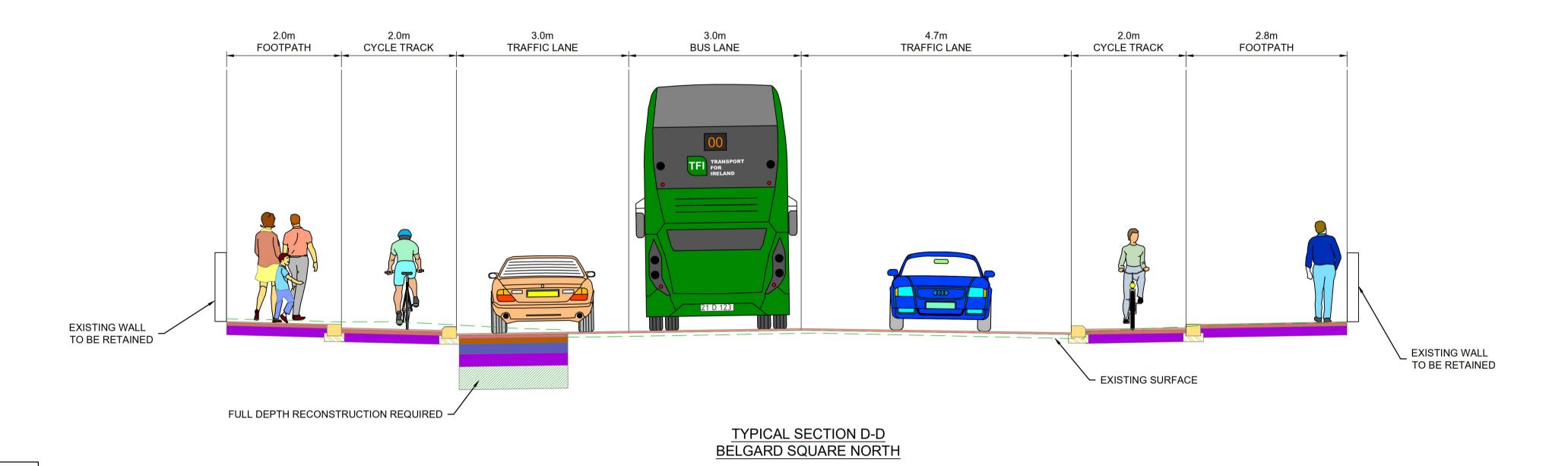
Sheet Number 01 of 28 A

TALLAGHT/CLONDALKIN TO CITY CENTRE CORE BUS CORRIDOR SCHEME TYPICAL CROSS SECTIONS

BCIDA ACM

TYPICAL SECTION C-C BELGARD SQUARE NORTH

LOCATED ON GA SHEET 03 DRAWING REF: BCIDA-ACM-GEO_GA-0809_XX_00-DR-CR-0003



LOCATED ON GA SHEET 04 DRAWING REF: BCIDA-ACM-GEO_GA-0809_XX_00-DR-CR-0004

- ADDITIONAL PROPOSED SCHEME INFORMATION AVAILABLE ON THE DRAWING SERIES PROVIDED WITHIN VOLUME III OF THE ENVIRONMENTAL
- IMPACT ASSESSMENT REPORT (EIAR).
 WHERE PROPERTY LINE ADJUSTMENTS ARE PROPOSED, NEW BOUNDARY WALLS ARE PROPOSED TO MATCH EXISTING UNLESS OTHERWISE DETERMINED IN CONSULTATION WITH THE LANDOWNER.

 Stational Transport Authority (NTA) 2023. This drawing is confidential and the copyright in it is owned by NTA. This drawing must not be either loaned, copied or otherwise reproduced in whole or in part or used for any purpose without the prior permission of NTA.

This drawing is to be used for the design element identified in the titlebox. Other information shown is to be considered indicative only. The drawing is to be read in conjunction with all other relevant design drawings.
O.S. data used for plans are printed under © Ordnance Survey Ireland Government of Ireland. All rights reserved. Licence Number 2023/OSi_NMA_180 National Transport Authority. All elevations are in metres and relate to OSi Geoid Model

(OSGM15) Malin Head. All Co-ordinates are in Irish

Transverse Mercator Grid (ITM) as defined by OSi active local e. The information contained herein has been provided by the GPS station. d. Information concerning the position of apparatus shown on this drawing is based on drawings supplied by the utility owners and/or the utility works contractor, whilst every care has been taken in the preparation of this drawing, positions should be taken as approximate and are intended for general guidance only and no representation is made by the NTA as to the accuracy, completeness, sufficiency or otherwise of this drawing and the position of the apparatus. The information contained herein does not purport to be comprehensive or final

as the apparatus is subject to being altered and/or superceded.

Recipients should not rely on this information. Any liabilities

NTA but does not purport to be comprehensive or final.
Recipients should not rely on the information. Neither the NTA nor any of its directors, officers, employees, agents, stakeholders or advisers make any representation or warranty as to, or accept any liability or responsibility in relation to, the adequacy, accuracy, reasonableness or completeness of the information provided as part of this document or any matter on which the information is based (including but not limited to loss or damage arising as a result of reliance by recipients on the information or any part of it). Any liabilities are hereby

Project
Ireland 2040
Building Ireland's
Future

Rev	Date	Drn	Chk'd	App'd	Description	Client
M01	21/03/23	EM	AD	CA	ISSUE FOR PHASE 4: PLANNING	N
						Údará
						Nation Date
						21/03/23
						Project Code

NT	A		_	Engineeri
Údarás Nái National Trar		-		
2/22	Scale	1:50	@ A1	Drawn

Originator Code

Engineering Designer **AECOM**

1:100 @ A3 E.MINCHER A.DUGGAN C.ACTON

Checked Approved

MOTT MACDONALD

BUSCONNECTS DUBLIN CORE BUS CORRIDORS INFRASTRUCTURE WORKS

Drawing File Name

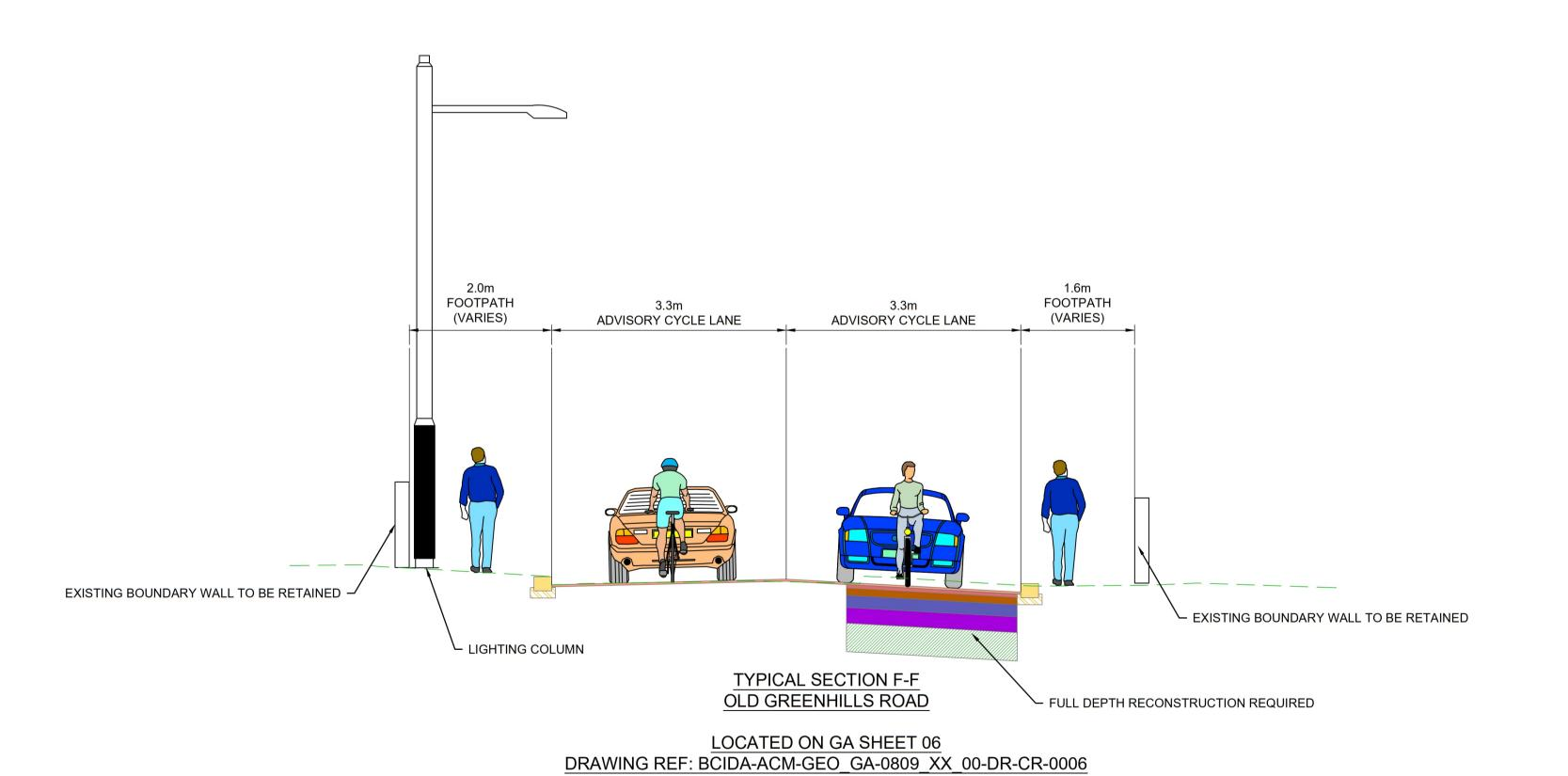
BCIDA-ACM-GEO_CS-0809_XX_00-DR-CR-0002

Sheet Number 02 of 28 A

TALLAGHT/CLONDALKIN TO CITY CENTRE CORE BUS CORRIDOR SCHEME TYPICAL CROSS SECTIONS

BCIDA ACM DO NOT SCALE USE FIGURED DIMENSIONS ONLY

LOCATED ON GA SHEET 05 DRAWING REF: BCIDA-ACM-GEO_GA-0809_XX_00-DR-CR-0005



- ADDITIONAL PROPOSED SCHEME INFORMATION AVAILABLE ON THE DRAWING SERIES PROVIDED WITHIN VOLUME III OF THE ENVIRONMENTAL IMPACT ASSESSMENT REPORT (EIAR).
- WHERE PROPERTY LINE ADJUSTMENTS ARE PROPOSED, NEW BOUNDARY WALLS ARE PROPOSED TO MATCH EXISTING UNLESS OTHERWISE DETERMINED IN CONSULTATION WITH THE LANDOWNER.

 Stational Transport Authority (NTA) 2023. This drawing is confidential and the copyright in it is owned by NTA. This drawing must not be either loaned, copied or otherwise reproduced in whole or in part or used for any purpose without the prior permission of NTA.

This drawing is to be used for the design element identified in the titlebox. Other information shown is to be considered indicative only. The drawing is to be read in conjunction with all other relevant design drawings.
O.S. data used for plans are printed under © Ordnance Survey Ireland Government of Ireland. All rights reserved. Licence Number 2023/OSi_NMA_180 National Transport Authority. All elevations are in metres and relate to OSi Geoid Model

(OSGM15) Malin Head. All Co-ordinates are in Irish

Transverse Mercator Grid (ITM) as defined by OSi active local e. The information contained herein has been provided by the GPS station. d. Information concerning the position of apparatus shown on this drawing is based on drawings supplied by the utility owners and/or the utility works contractor, whilst every care has been taken in the preparation of this drawing, positions should be taken as approximate and are intended for general guidance only and no representation is made by the NTA as to the accuracy, completeness, sufficiency or otherwise of this drawing and the position of the apparatus. The information contained herein does not purport to be comprehensive or final

as the apparatus is subject to being altered and/or superceded.

Recipients should not rely on this information. Any liabilities

are hereby expressly disclaimed.

NTA but does not purport to be comprehensive or final.
Recipients should not rely on the information. Neither the NTA nor any of its directors, officers, employees, agents, stakeholders or advisers make any representation or warranty as to, or accept any liability or responsibility in relation to, the adequacy, accuracy, reasonableness or completeness of the information provided as part of this document or any matter on which the information is based (including but not limited to loss or damage arising as a result of reliance by recipients on the information or any part of it). Any liabilities are hereby

Project
Ireland 2040
Building Ireland's
Future

	Description	App a	Clik d	Dill	Date	Rev
	ISSUE FOR PHASE 4: PLANNING	CA	AD	EM	21/03/23	M01
R						
Údara Natior						
Date						
21/03/23						
Project Code						
BCIDA						

Údarás Náisiúnta Iompair National Transport Authority Scale _{1:50} @ A1 Drawn

Originator Code

Engineering Designer **AECOM**

1:100 @ A3 E.MINCHER A.DUGGAN C.ACTON

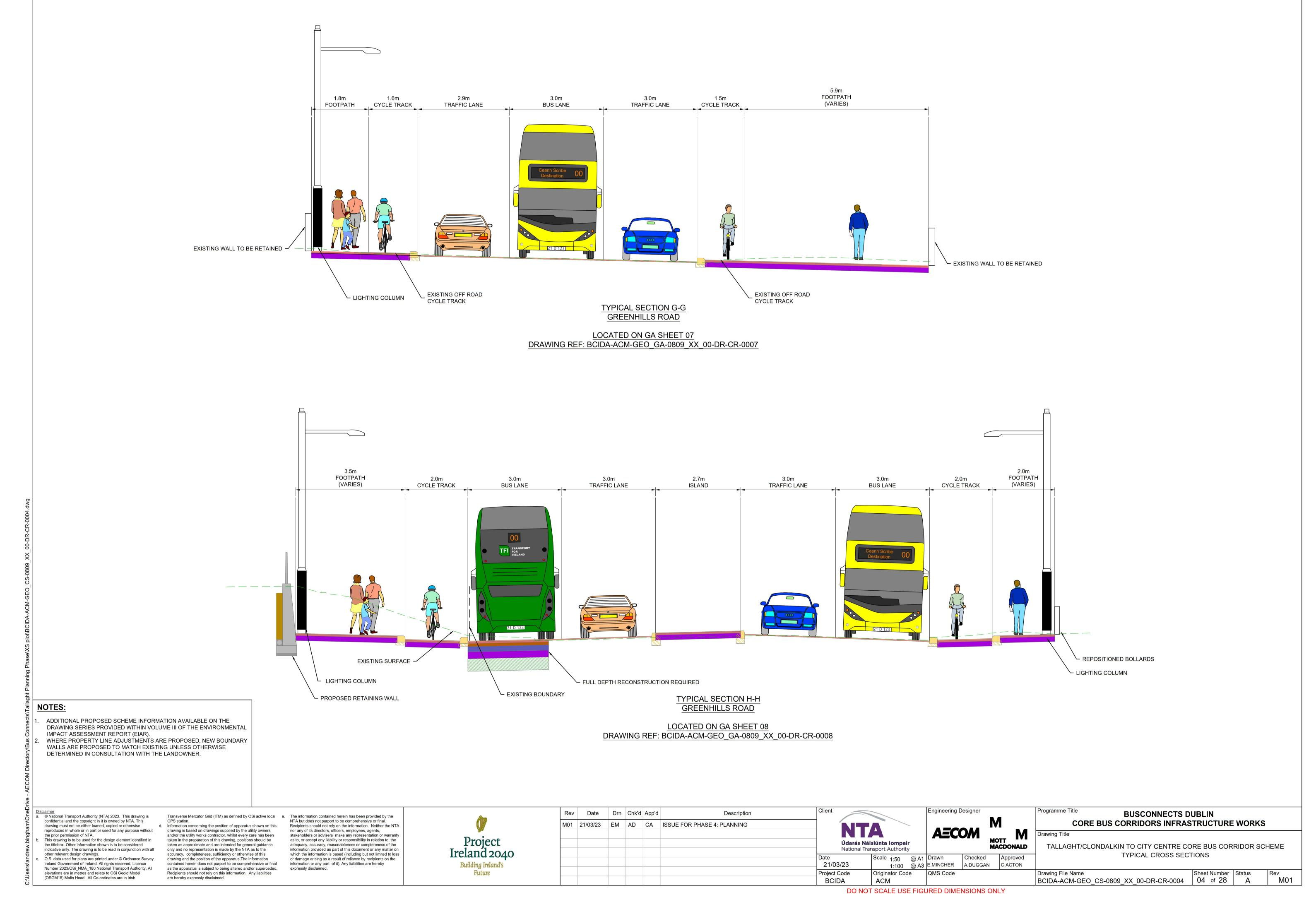
MOTT MACDONALD

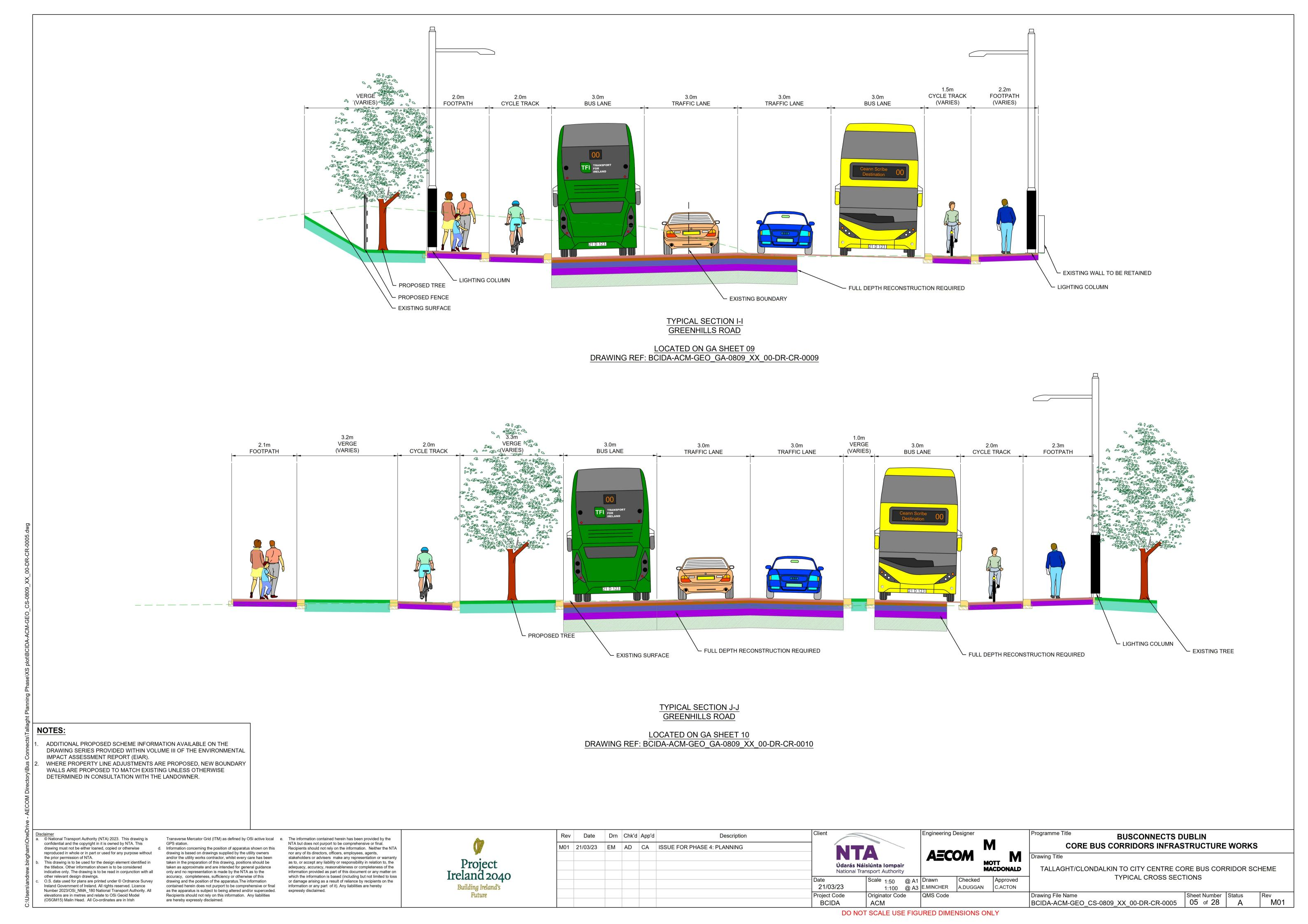
Checked Approved

BUSCONNECTS DUBLIN CORE BUS CORRIDORS INFRASTRUCTURE WORKS

TALLAGHT/CLONDALKIN TO CITY CENTRE CORE BUS CORRIDOR SCHEME TYPICAL CROSS SECTIONS

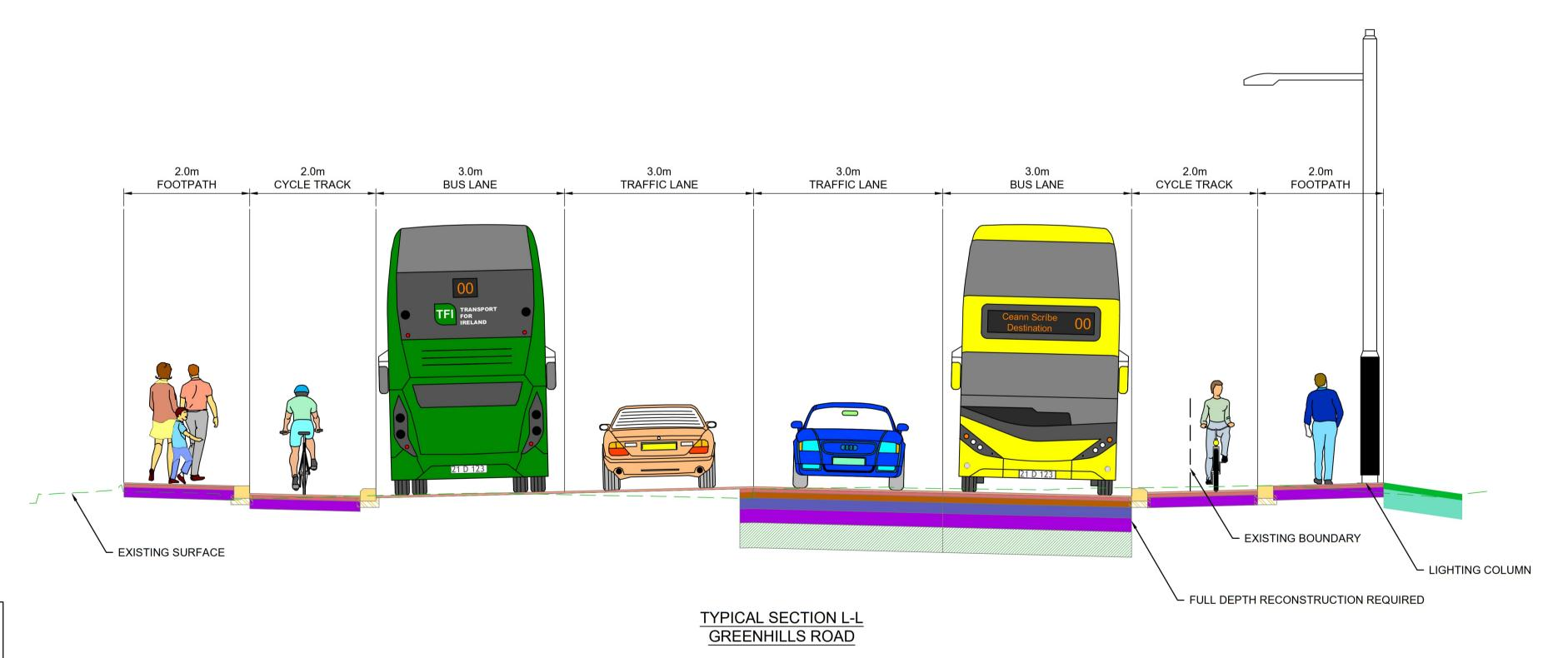
Drawing File Name Sheet Number Status





TYPICAL SECTION K-K GREENHILLS ROAD

LOCATED ON GA SHEET 11 DRAWING REF: BCIDA-ACM-GEO GA-0809 XX 00-DR-CR-0011



Rev Date Drn Chk'd App'd

ADDITIONAL PROPOSED SCHEME INFORMATION AVAILABLE ON THE DRAWING SERIES PROVIDED WITHIN VOLUME III OF THE ENVIRONMENTAL IMPACT ASSESSMENT REPORT (EIAR).

WHERE PROPERTY LINE ADJUSTMENTS ARE PROPOSED, NEW BOUNDARY WALLS ARE PROPOSED TO MATCH EXISTING UNLESS OTHERWISE DETERMINED IN CONSULTATION WITH THE LANDOWNER.

LOCATED ON GA SHEET 12 DRAWING REF: BCIDA-ACM-GEO_GA-0809_XX_00-DR-CR-0012

Disclaimer

a. © National Transport Authority (NTA) 2023. This drawing is confidential and the copyright in it is owned by NTA. This drawing must not be either loaned, copied or otherwise reproduced in whole or in part or used for any purpose without the prior permission of NTA. This drawing is to be used for the design element identified in

the titlebox. Other information shown is to be considered indicative only. The drawing is to be read in conjunction with all other relevant design drawings.
O.S. data used for plans are printed under © Ordnance Survey Ireland Government of Ireland. All rights reserved. Licence Number 2023/OSi_NMA_180 National Transport Authority. All elevations are in metres and relate to OSi Geoid Model

(OSGM15) Malin Head. All Co-ordinates are in Irish

Transverse Mercator Grid (ITM) as defined by OSi active local e. The information contained herein has been provided by the GPS station. d. Information concerning the position of apparatus shown on this drawing is based on drawings supplied by the utility owners and/or the utility works contractor, whilst every care has been taken in the preparation of this drawing, positions should be taken as approximate and are intended for general guidance only and no representation is made by the NTA as to the accuracy, completeness, sufficiency or otherwise of this drawing and the position of the apparatus. The information contained herein does not purport to be comprehensive or final

as the apparatus is subject to being altered and/or superceded.

Recipients should not rely on this information. Any liabilities

are hereby expressly disclaimed.

NTA but does not purport to be comprehensive or final.
Recipients should not rely on the information. Neither the NTA nor any of its directors, officers, employees, agents, stakeholders or advisers make any representation or warranty as to, or accept any liability or responsibility in relation to, the adequacy, accuracy, reasonableness or completeness of the information provided as part of this document or any matter on which the information is based (including but not limited to loss or damage arising as a result of reliance by recipients on the information or any part of it). Any liabilities are hereby expressly disclaimed.

Project
Ireland 2040
Building Ireland's
Future

	ISSUE FOR PHASE 4: PLANNING	CA	AD	EM	21/03/23	M01
Údar						
Natio						
Date 21/03/23						
Project Code						

Description

		_	Engineeri
	siúnta lompa nsport Author		AE
/22	Scale 1:50	@ A1	Drawn

Originator Code

Client

Engineering Designer **AECOM**

1:100 @ A3 E.MINCHER A.DUGGAN C.ACTON

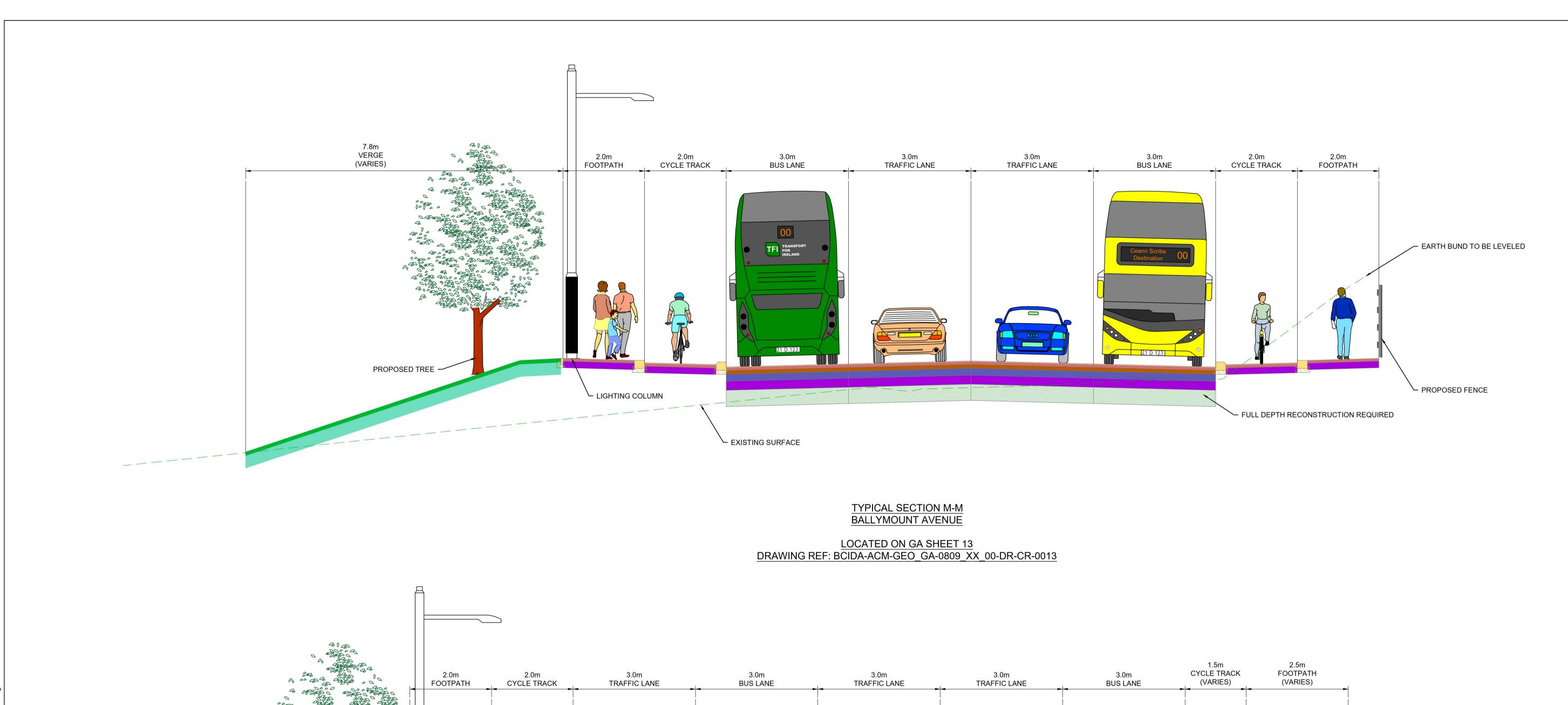
MOTT MACDONALD

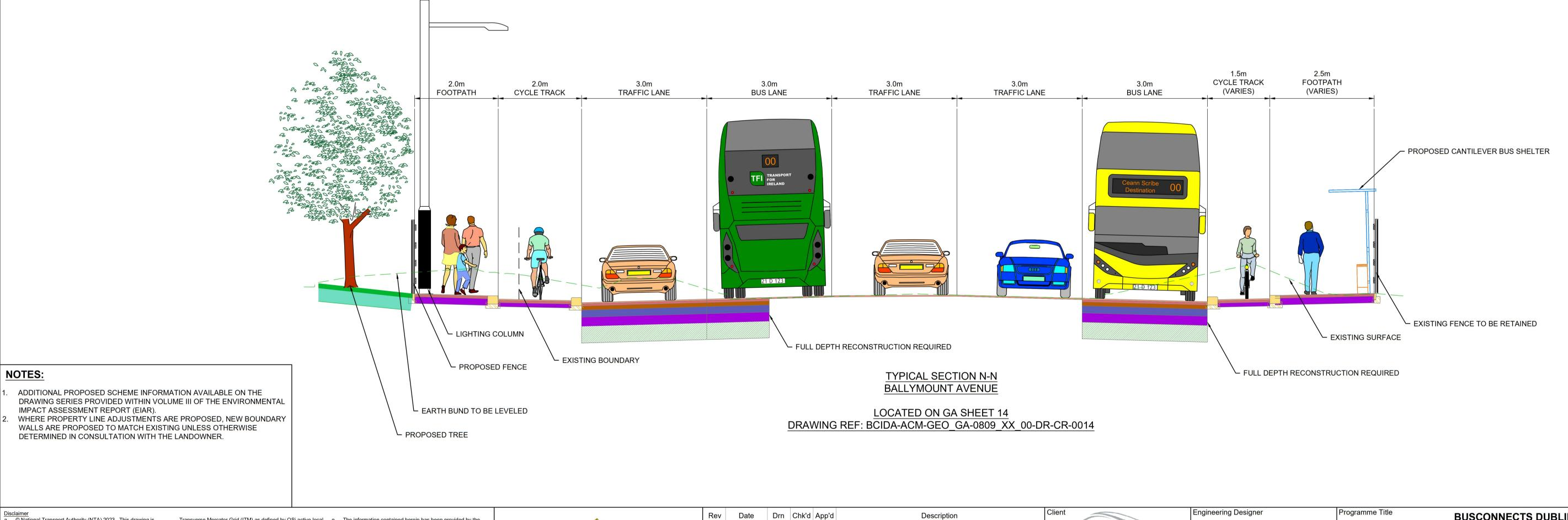
Checked Approved

BUSCONNECTS DUBLIN CORE BUS CORRIDORS INFRASTRUCTURE WORKS

TALLAGHT/CLONDALKIN TO CITY CENTRE CORE BUS CORRIDOR SCHEME TYPICAL CROSS SECTIONS

Drawing File Name
BCIDA-ACM-GEO_CS-0809_XX_00-DR-CR-0006
Sheet Number 06 of 28 A





<u>Disclaimer</u>
a. © National Transport Authority (NTA) 2023. This drawing is confidential and the copyright in it is owned by NTA. This drawing must not be either loaned, copied or otherwise reproduced in whole or in part or used for any purpose without the prior permission of NTA. This drawing is to be used for the design element identified in

the titlebox. Other information shown is to be considered indicative only. The drawing is to be read in conjunction with all other relevant design drawings. O.S. data used for plans are printed under © Ordnance Survey Ireland Government of Ireland. All rights reserved. Licence Number 2023/OSi_NMA_180 National Transport Authority. All elevations are in metres and relate to OSi Geoid Model

(OSGM15) Malin Head. All Co-ordinates are in Irish

GPS station. d. Information concerning the position of apparatus shown on this drawing is based on drawings supplied by the utility owners

are hereby expressly disclaimed.

and/or the utility works contractor, whilst every care has been taken in the preparation of this drawing, positions should be taken as approximate and are intended for general guidance only and no representation is made by the NTA as to the accuracy, completeness, sufficiency or otherwise of this drawing and the position of the apparatus. The information contained herein does not purport to be comprehensive or final as the apparatus is subject to being altered and/or superceded. Recipients should not rely on this information. Any liabilities

Transverse Mercator Grid (ITM) as defined by OSi active local e. The information contained herein has been provided by the NTA but does not purport to be comprehensive or final. Recipients should not rely on the information. Neither the NTA nor any of its directors, officers, employees, agents, stakeholders or advisers make any representation or warranty as to, or accept any liability or responsibility in relation to, the adequacy, accuracy, reasonableness or completeness of the information provided as part of this document or any matter on which the information is based (including but not limited to loss or damage arising as a result of reliance by recipients on the information or any part of it). Any liabilities are hereby expressly disclaimed.

Project
Ireland 2040
Building Ireland's
Future

M01	21/03/23	EM	AD	CA	ISSUE FOR PHASE 4: PLANNING	
						Údar Natio
						Date 21/03/23
						Project Code
						BCIDA

Description

Údarás Náisiúnta Iompair National Transport Authority Scale 1:50 @ A1 Drawn

ACM

Originator Code

AECOM Checked Approved

A.DUGGAN

MOTT MACDONALD

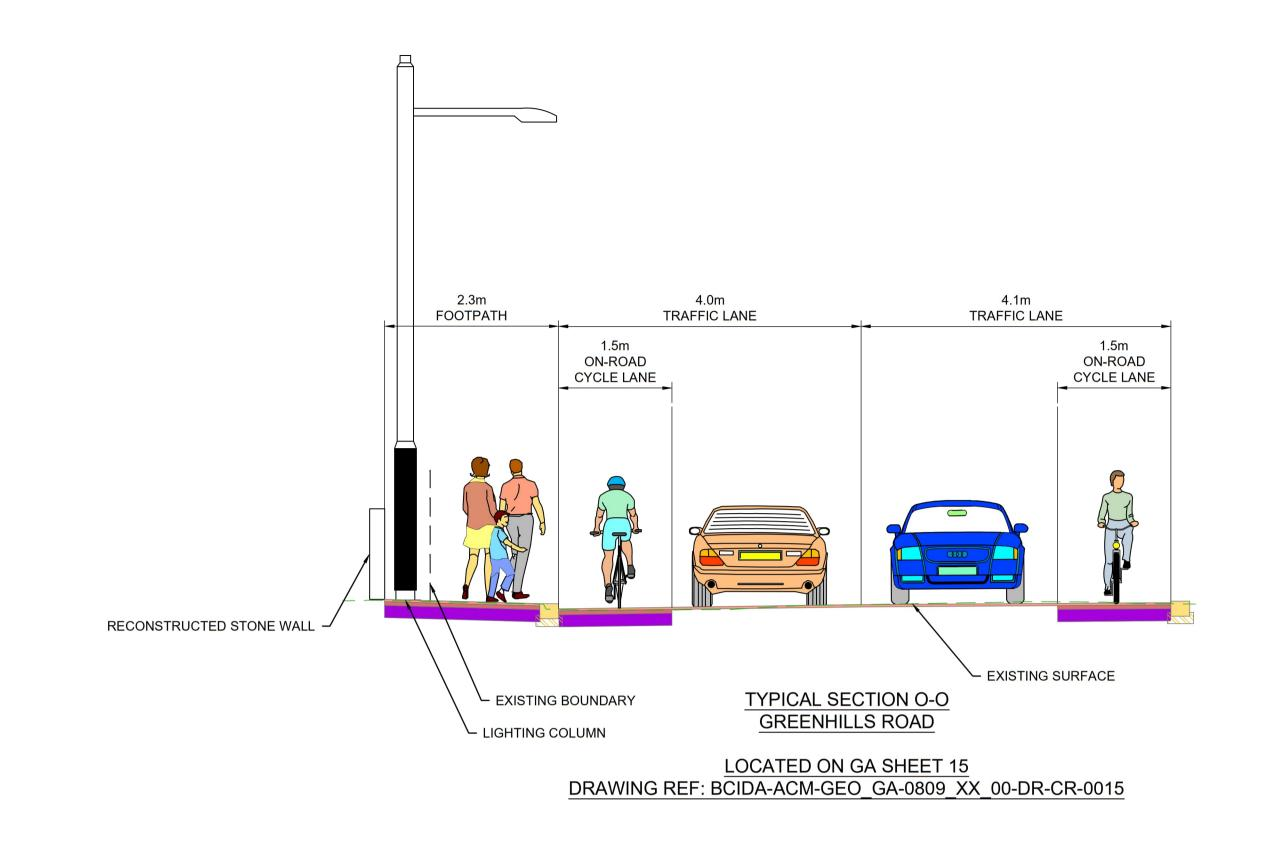
BUSCONNECTS DUBLIN CORE BUS CORRIDORS INFRASTRUCTURE WORKS

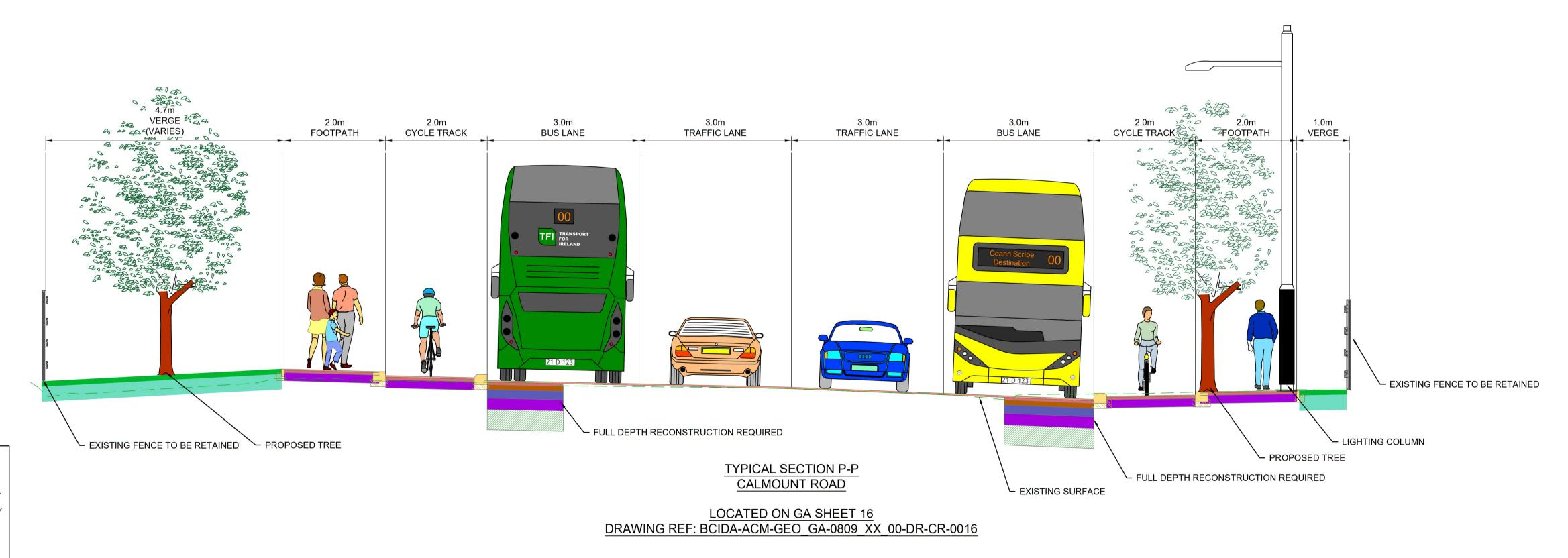
TALLAGHT/CLONDALKIN TO CITY CENTRE CORE BUS CORRIDOR SCHEME TYPICAL CROSS SECTIONS

C.ACTON Drawing File Name Sheet Number | Status BCIDA-ACM-GEO CS-0809 XX 00-DR-CR-0007 07 of 28

1:100 @ A3 E.MINCHER

QMS Code





ADDITIONAL PROPOSED SCHEME INFORMATION AVAILABLE ON THE DRAWING SERIES PROVIDED WITHIN VOLUME III OF THE ENVIRONMENTAL IMPACT ASSESSMENT REPORT (EIAR).

WHERE PROPERTY LINE ADJUSTMENTS ARE PROPOSED, NEW BOUNDARY WALLS ARE PROPOSED TO MATCH EXISTING UNLESS OTHERWISE DETERMINED IN CONSULTATION WITH THE LANDOWNER.

 Stational Transport Authority (NTA) 2023. This drawing is confidential and the copyright in it is owned by NTA. This drawing must not be either loaned, copied or otherwise reproduced in whole or in part or used for any purpose without the prior permission of NTA.

This drawing is to be used for the design element identified in the titlebox. Other information shown is to be considered indicative only. The drawing is to be read in conjunction with all other relevant design drawings. O.S. data used for plans are printed under © Ordnance Survey Ireland Government of Ireland. All rights reserved. Licence Number 2023/OSi_NMA_180 National Transport Authority. All elevations are in metres and relate to OSi Geoid Model

(OSGM15) Malin Head. All Co-ordinates are in Irish

GPS station. d. Information concerning the position of apparatus shown on this drawing is based on drawings supplied by the utility owners and/or the utility works contractor, whilst every care has been taken in the preparation of this drawing, positions should be taken as approximate and are intended for general guidance only and no representation is made by the NTA as to the accuracy, completeness, sufficiency or otherwise of this drawing and the position of the apparatus. The information contained herein does not purport to be comprehensive or final as the apparatus is subject to being altered and/or superceded.

Recipients should not rely on this information. Any liabilities

are hereby expressly disclaimed.

Transverse Mercator Grid (ITM) as defined by OSi active local e. The information contained herein has been provided by the NTA but does not purport to be comprehensive or final.
Recipients should not rely on the information. Neither the NTA nor any of its directors, officers, employees, agents, stakeholders or advisers make any representation or warranty as to, or accept any liability or responsibility in relation to, the adequacy, accuracy, reasonableness or completeness of the information provided as part of this document or any matter on which the information is based (including but not limited to loss or damage arising as a result of reliance by recipients on the information or any part of it). Any liabilities are hereby expressly disclaimed.

Project
Ireland 2040
Building Ireland's
Future

Client	Description	App'd	Chk'd	Drn	Date	Rev
N	ISSUE FOR PHASE 4: PLANNING	CA	AD	EM	21/03/23	M01
Úda Natio						
Date 21/03/23						
Project Code BCIDA						

Údarás Náisiúnta Iompair National Transport Authority Scale _{1:50} @ A1 Drawn

ACM

Originator Code

Engineering Designer **AECOM**

1:100 @ A3 E.MINCHER A.DUGGAN C.ACTON

Checked

MOTT MACDONALD

Approved

BUSCONNECTS DUBLIN CORE BUS CORRIDORS INFRASTRUCTURE WORKS

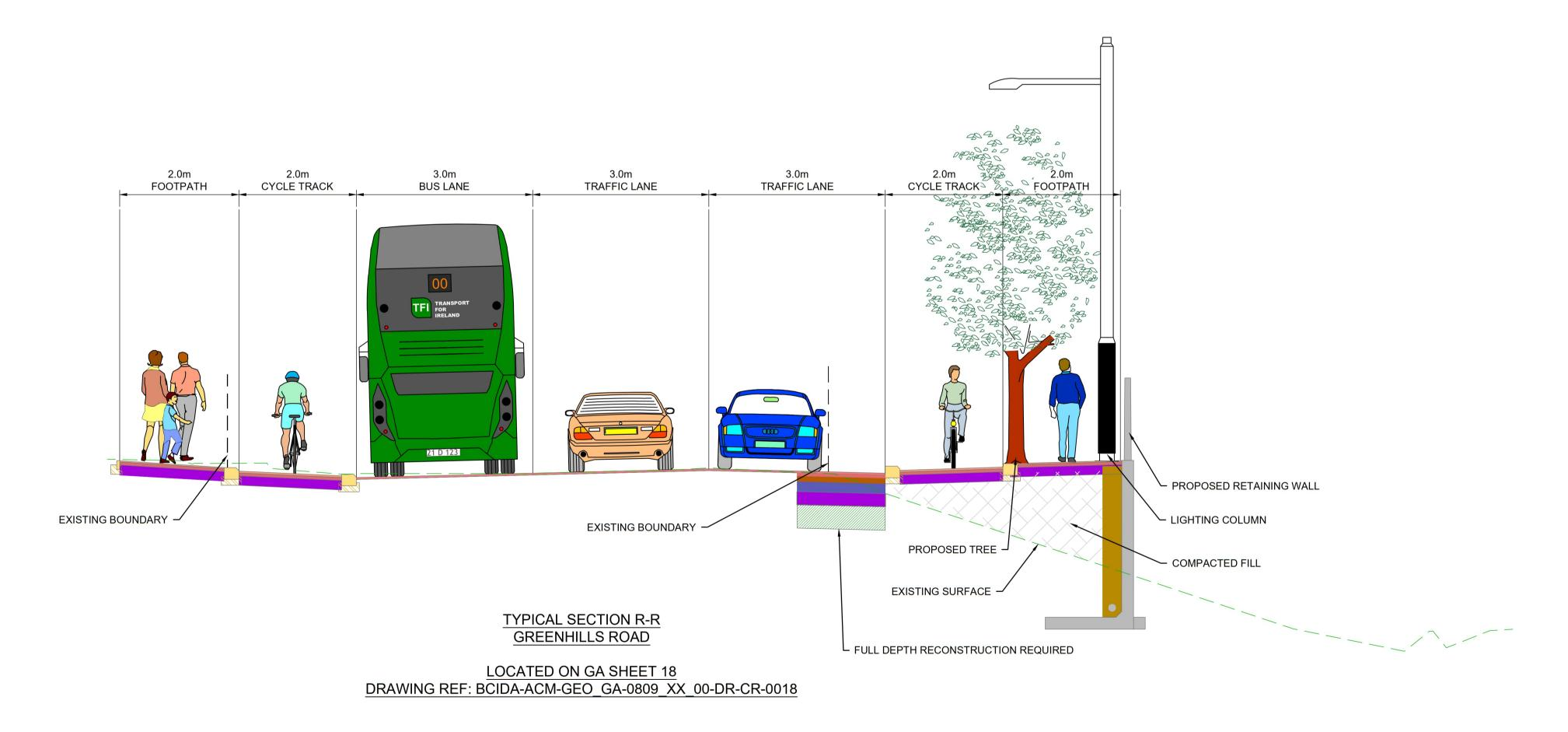
TALLAGHT/CLONDALKIN TO CITY CENTRE CORE BUS CORRIDOR SCHEME TYPICAL CROSS SECTIONS

Sheet Number Status

Drawing File Name

TYPICAL SECTION Q-Q CALMOUNT ROAD

LOCATED ON GA SHEET 17 DRAWING REF: BCIDA-ACM-GEO GA-0809 XX 00-DR-CR-0017



NOTES:

- ADDITIONAL PROPOSED SCHEME INFORMATION AVAILABLE ON THE DRAWING SERIES PROVIDED WITHIN VOLUME III OF THE ENVIRONMENTAL IMPACT ASSESSMENT REPORT (EIAR).
- WHERE PROPERTY LINE ADJUSTMENTS ARE PROPOSED, NEW BOUNDARY WALLS ARE PROPOSED TO MATCH EXISTING UNLESS OTHERWISE DETERMINED IN CONSULTATION WITH THE LANDOWNER.

<u>Disclaimer</u>
a. © National Transport Authority (NTA) 2023. This drawing is confidential and the copyright in it is owned by NTA. This drawing must not be either loaned, copied or otherwise reproduced in whole or in part or used for any purpose without the prior permission of NTA. This drawing is to be used for the design element identified in

the titlebox. Other information shown is to be considered indicative only. The drawing is to be read in conjunction with all other relevant design drawings. O.S. data used for plans are printed under © Ordnance Survey Ireland Government of Ireland. All rights reserved. Licence Number 2023/OSi_NMA_180 National Transport Authority. All elevations are in metres and relate to OSi Geoid Model (OSGM15) Malin Head. All Co-ordinates are in Irish

Transverse Mercator Grid (ITM) as defined by OSi active local e. The information contained herein has been provided by the GPS station. d. Information concerning the position of apparatus shown on this drawing is based on drawings supplied by the utility owners and/or the utility works contractor, whilst every care has been

Recipients should not rely on this information. Any liabilities

are hereby expressly disclaimed.

taken in the preparation of this drawing, positions should be taken as approximate and are intended for general guidance only and no representation is made by the NTA as to the accuracy, completeness, sufficiency or otherwise of this drawing and the position of the apparatus. The information contained herein does not purport to be comprehensive or final as the apparatus is subject to being altered and/or superceded.

NTA but does not purport to be comprehensive or final. Recipients should not rely on the information. Neither the NTA nor any of its directors, officers, employees, agents, stakeholders or advisers make any representation or warranty as to, or accept any liability or responsibility in relation to, the adequacy, accuracy, reasonableness or completeness of the information provided as part of this document or any matter on which the information is based (including but not limited to loss or damage arising as a result of reliance by recipients on the information or any part of it). Any liabilities are hereby expressly disclaimed.

Project
Ireland 2040
Building Ireland's
Future

Client	Description	App'd	Chk'd	Drn	Date	Rev
— 1	ISSUE FOR PHASE 4: PLANNING	CA	AD	EM	21/03/23	M01
Ú						
Date 21/03/2						
Project Coo BCIDA						

AECOM MOTT MACDONALD Scale _{1:50} @ A1 Drawn Checked Approved 1:100 @ A3 E.MINCHER C.ACTON A.DUGGAN

BUSCONNECTS DUBLIN CORE BUS CORRIDORS INFRASTRUCTURE WORKS

Drawing File Name

TALLAGHT/CLONDALKIN TO CITY CENTRE CORE BUS CORRIDOR SCHEME TYPICAL CROSS SECTIONS

Sheet Number Status

QMS Code

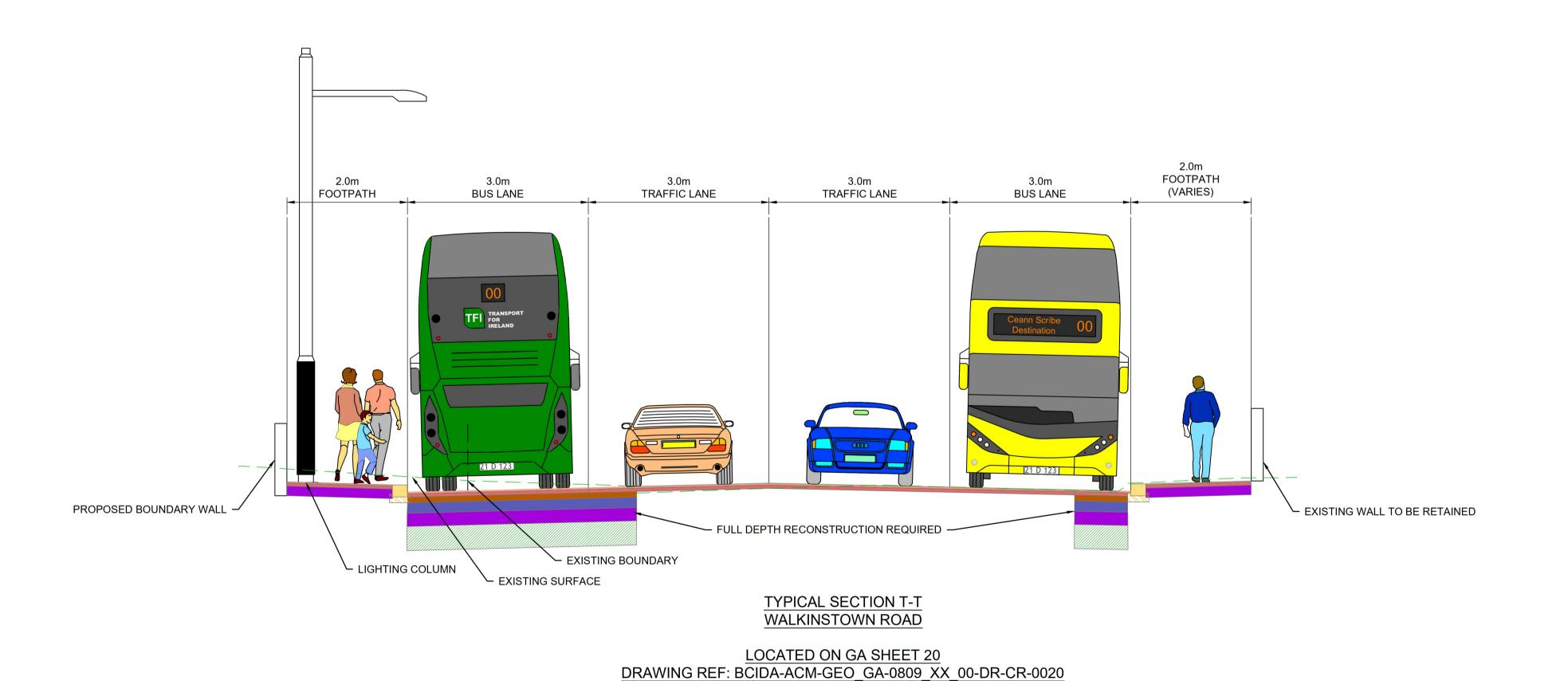
Originator Code

ACM

Údarás Náisiúnta Iompair

National Transport Authority

LOCATED ON GA SHEET 19 DRAWING REF: BCIDA-ACM-GEO_GA-0809_XX_00-DR-CR-0019



NOTES:

ADDITIONAL PROPOSED SCHEME INFORMATION AVAILABLE ON THE DRAWING SERIES PROVIDED WITHIN VOLUME III OF THE ENVIRONMENTAL IMPACT ASSESSMENT REPORT (EIAR).

WHERE PROPERTY LINE ADJUSTMENTS ARE PROPOSED, NEW BOUNDARY WALLS ARE PROPOSED TO MATCH EXISTING UNLESS OTHERWISE DETERMINED IN CONSULTATION WITH THE LANDOWNER.

<u>Disclaimer</u>
a. © National Transport Authority (NTA) 2023. This drawing is confidential and the copyright in it is owned by NTA. This drawing must not be either loaned, copied or otherwise reproduced in whole or in part or used for any purpose without the prior permission of NTA. This drawing is to be used for the design element identified in

the titlebox. Other information shown is to be considered indicative only. The drawing is to be read in conjunction with all other relevant design drawings. O.S. data used for plans are printed under © Ordnance Survey Ireland Government of Ireland. All rights reserved. Licence Number 2023/OSi_NMA_180 National Transport Authority. All elevations are in metres and relate to OSi Geoid Model

(OSGM15) Malin Head. All Co-ordinates are in Irish

GPS station. d. Information concerning the position of apparatus shown on this drawing is based on drawings supplied by the utility owners

Recipients should not rely on this information. Any liabilities

are hereby expressly disclaimed.

and/or the utility works contractor, whilst every care has been taken in the preparation of this drawing, positions should be taken as approximate and are intended for general guidance only and no representation is made by the NTA as to the accuracy, completeness, sufficiency or otherwise of this drawing and the position of the apparatus. The information contained herein does not purport to be comprehensive or final as the apparatus is subject to being altered and/or superceded.

Transverse Mercator Grid (ITM) as defined by OSi active local e. The information contained herein has been provided by the NTA but does not purport to be comprehensive or final. Recipients should not rely on the information. Neither the NTA nor any of its directors, officers, employees, agents, stakeholders or advisers make any representation or warranty as to, or accept any liability or responsibility in relation to, the adequacy, accuracy, reasonableness or completeness of the information provided as part of this document or any matter on which the information is based (including but not limited to loss or damage arising as a result of reliance by recipients on the information or any part of it). Any liabilities are hereby expressly disclaimed.

Project
Ireland 2040
Building Ireland's
Future

Client	Description	App'd	Chk'd	Drn	Date	Rev
- 1	ISSUE FOR PHASE 4: PLANNING	CA	AD	EM	21/03/23	M01
Date 21/03/2						
Project Co BCIDA						

Údarás Náisiúnta Iompair National Transport Authority

Originator Code

AECOM MOTT MACDONALD

Checked

A.DUGGAN

Approved

C.ACTON

BUSCONNECTS DUBLIN CORE BUS CORRIDORS INFRASTRUCTURE WORKS

TALLAGHT/CLONDALKIN TO CITY CENTRE CORE BUS CORRIDOR SCHEME TYPICAL CROSS SECTIONS

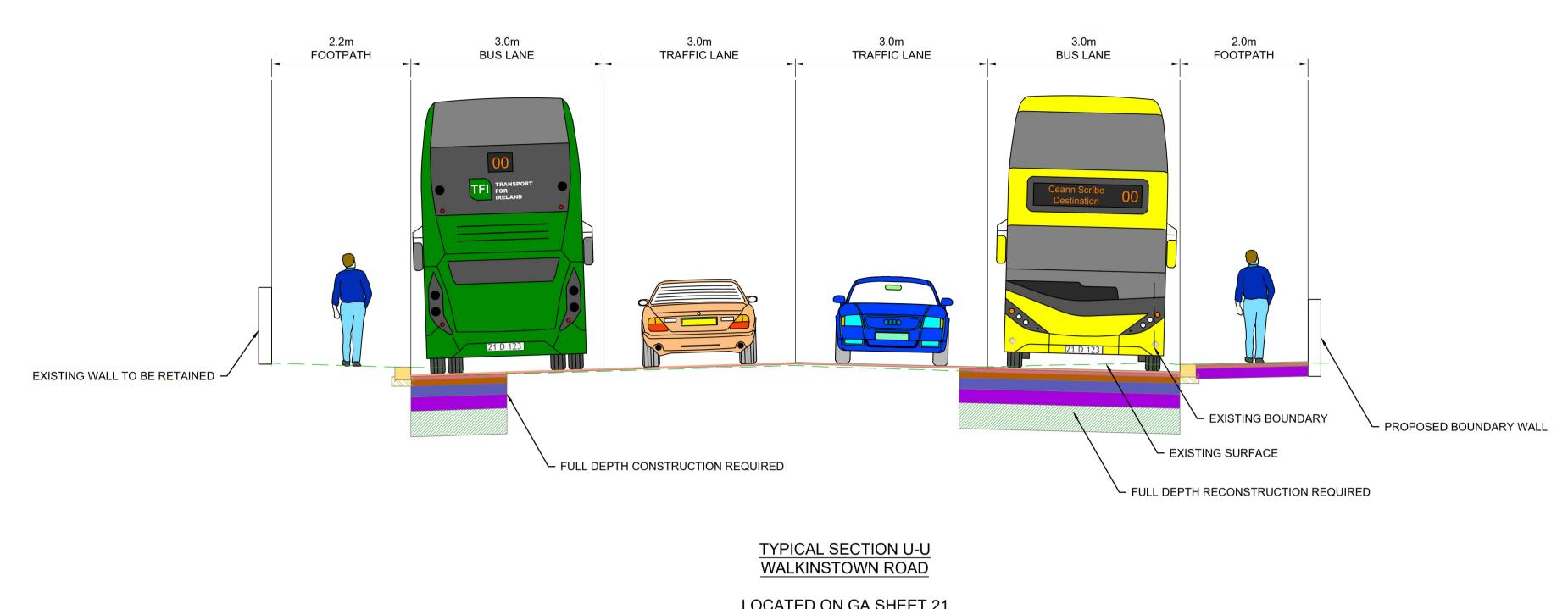
Drawing File Name Sheet Number Status BCIDA-ACM-GEO_CS-0809_XX_00-DR-CR-0010 10 of 28

DO NOT SCALE USE FIGURED DIMENSIONS ONLY

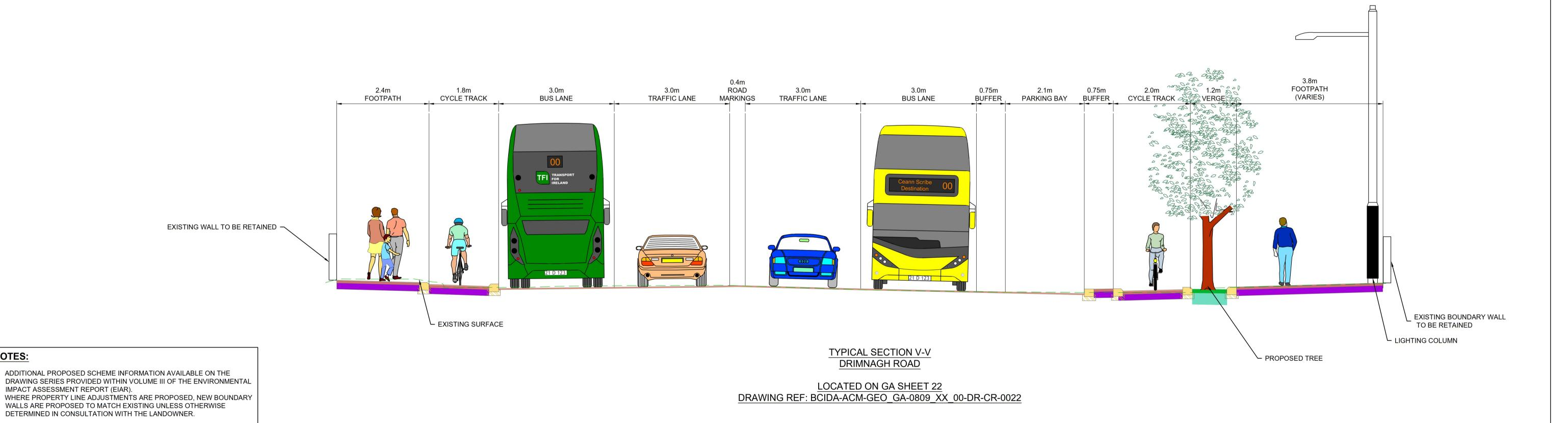
1:100 @ A3 E.MINCHER

Scale 1:50 @ A1 Drawn

QMS Code



LOCATED ON GA SHEET 21 DRAWING REF: BCIDA-ACM-GEO GA-0809 XX 00-DR-CR-0021



a. © National Transport Authority (NTA) 2023. This drawing is confidential and the copyright in it is owned by NTA. This drawing must not be either loaned, copied or otherwise reproduced in whole or in part or used for any purpose without the prior permission of NTA.

This drawing is to be used for the design element identified in the titlebox. Other information shown is to be considered indicative only. The drawing is to be read in conjunction with all other relevant design drawings. O.S. data used for plans are printed under © Ordnance Survey Ireland Government of Ireland. All rights reserved. Licence Number 2023/OSi_NMA_180 National Transport Authority. All elevations are in metres and relate to OSi Geoid Model

(OSGM15) Malin Head. All Co-ordinates are in Irish

Transverse Mercator Grid (ITM) as defined by OSi active local e. The information contained herein has been provided by the GPS station. d. Information concerning the position of apparatus shown on this drawing is based on drawings supplied by the utility owners and/or the utility works contractor, whilst every care has been taken in the preparation of this drawing, positions should be taken as approximate and are intended for general guidance only and no representation is made by the NTA as to the accuracy, completeness, sufficiency or otherwise of this drawing and the position of the apparatus. The information contained herein does not purport to be comprehensive or final

as the apparatus is subject to being altered and/or superceded.

Recipients should not rely on this information. Any liabilities

are hereby expressly disclaimed.

NTA but does not purport to be comprehensive or final. Recipients should not rely on the information. Neither the NTA nor any of its directors, officers, employees, agents, stakeholders or advisers make any representation or warranty as to, or accept any liability or responsibility in relation to, the adequacy, accuracy, reasonableness or completeness of the information provided as part of this document or any matter on which the information is based (including but not limited to loss or damage arising as a result of reliance by recipients on the information or any part of it). Any liabilities are hereby expressly disclaimed.

Project
Ireland 2040
Building Ireland's
Future

Client	Description	App'd	Chk'd	Drn	Date	Rev
N	ISSUE FOR PHASE 4: PLANNING	CA	AD	EM	21/03/23	M01
Úda Natio						
Date 21/03/23						
Project Code BCIDA						

Údarás Náisiúnta Iompair National Transport Authority Scale _{1:50} @ A1 Drawn

Originator Code

Engineering Designer **AECOM**

Checked

MOTT MACDONALD

Approved

Drawing File Name

BUSCONNECTS DUBLIN CORE BUS CORRIDORS INFRASTRUCTURE WORKS

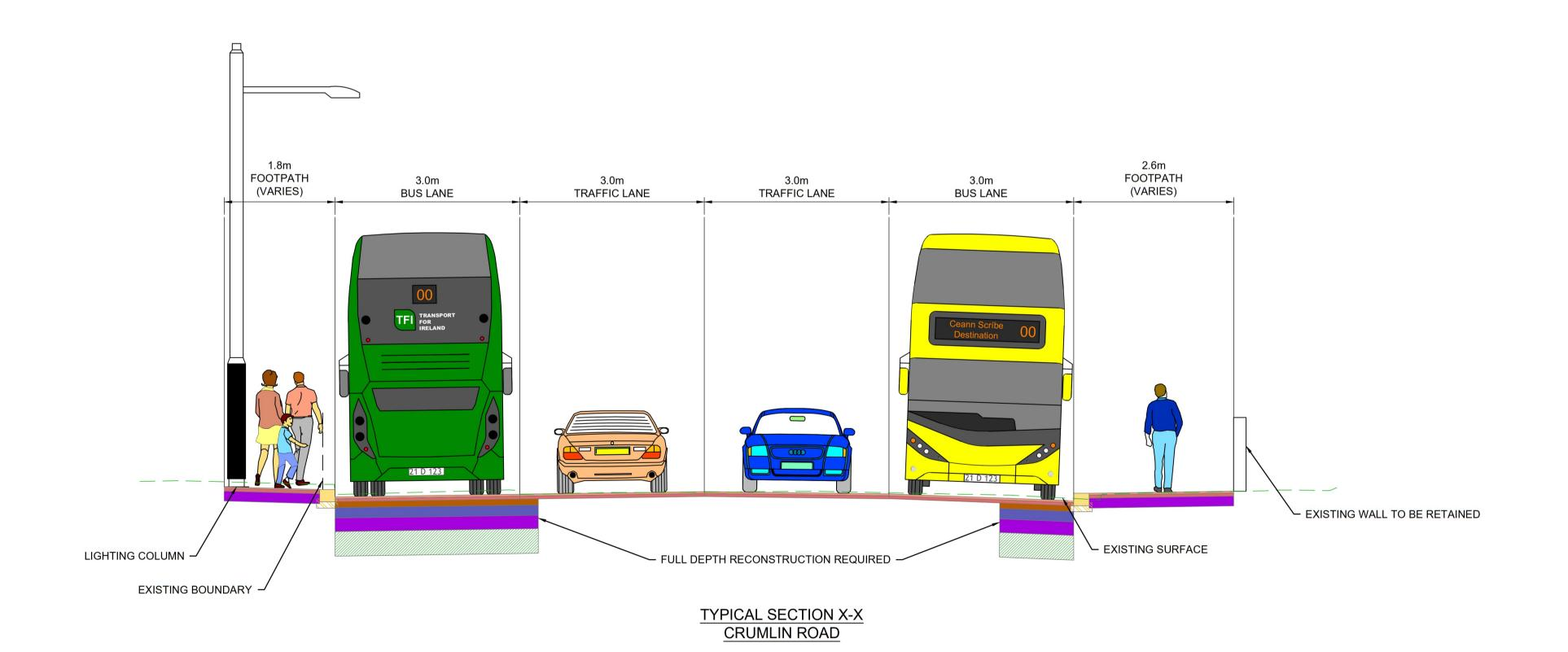
TALLAGHT/CLONDALKIN TO CITY CENTRE CORE BUS CORRIDOR SCHEME TYPICAL CROSS SECTIONS

Sheet Number Status

1:100 @ A3 E.MINCHER A.DUGGAN C.ACTON

DRIMNAGH ROAD

LOCATED ON GA SHEET 23 DRAWING REF: BCIDA-ACM-GEO_GA-0809_XX_00-DR-CR-0023



LOCATED ON GA SHEET 24

DRAWING REF: BCIDA-ACM-GEO_GA-0809_XX_00-DR-CR-0024

- ADDITIONAL PROPOSED SCHEME INFORMATION AVAILABLE ON THE DRAWING SERIES PROVIDED WITHIN VOLUME III OF THE ENVIRONMENTAL IMPACT ASSESSMENT REPORT (EIAR).
- WHERE PROPERTY LINE ADJUSTMENTS ARE PROPOSED, NEW BOUNDARY WALLS ARE PROPOSED TO MATCH EXISTING UNLESS OTHERWISE DETERMINED IN CONSULTATION WITH THE LANDOWNER.

Stational Transport Authority (NTA) 2023. This drawing is confidential and the copyright in it is owned by NTA. This drawing must not be either loaned, copied or otherwise reproduced in whole or in part or used for any purpose without the prior permission of NTA.

This drawing is to be used for the design element identified in the titlebox. Other information shown is to be considered indicative only. The drawing is to be read in conjunction with all other relevant design drawings.
O.S. data used for plans are printed under © Ordnance Survey Ireland Government of Ireland. All rights reserved. Licence Number 2023/OSi_NMA_180 National Transport Authority. All elevations are in metres and relate to OSi Geoid Model

(OSGM15) Malin Head. All Co-ordinates are in Irish

Transverse Mercator Grid (ITM) as defined by OSi active local e. The information contained herein has been provided by the GPS station. d. Information concerning the position of apparatus shown on this drawing is based on drawings supplied by the utility owners and/or the utility works contractor, whilst every care has been taken in the preparation of this drawing, positions should be taken as approximate and are intended for general guidance only and no representation is made by the NTA as to the accuracy, completeness, sufficiency or otherwise of this drawing and the position of the apparatus. The information contained herein does not purport to be comprehensive or final as the apparatus is subject to being altered and/or superceded.

Recipients should not rely on this information. Any liabilities

are hereby expressly disclaimed.

NTA but does not purport to be comprehensive or final.
Recipients should not rely on the information. Neither the NTA nor any of its directors, officers, employees, agents, stakeholders or advisers make any representation or warranty as to, or accept any liability or responsibility in relation to, the adequacy, accuracy, reasonableness or completeness of the information provided as part of this document or any matter on which the information is based (including but not limited to loss or damage arising as a result of reliance by recipients on the information or any part of it). Any liabilities are hereby expressly disclaimed.

Project
Ireland 2040
Building Ireland's
Future

Client	Description	App'd	Chk'd	Drn	Date	Rev
N	ISSUE FOR PHASE 4: PLANNING	CA	AD	EM	21/03/23	M01
Úda Natio						
Date 21/03/23						
Project Code BCIDA						

Údarás Nái National Trar			AECC	MC MC	⁻ М
/03/23	1:50 1:100	@ A1 @ A3	Drawn E.MINCHER	Checked A.DUGGAN	Approved C.ACTON

ACM

Engineering Designer **AECOM** Checked Approved

MOTT MACDONALD

BUSCONNECTS DUBLIN CORE BUS CORRIDORS INFRASTRUCTURE WORKS

TALLAGHT/CLONDALKIN TO CITY CENTRE CORE BUS CORRIDOR SCHEME TYPICAL CROSS SECTIONS

Drawing File Name

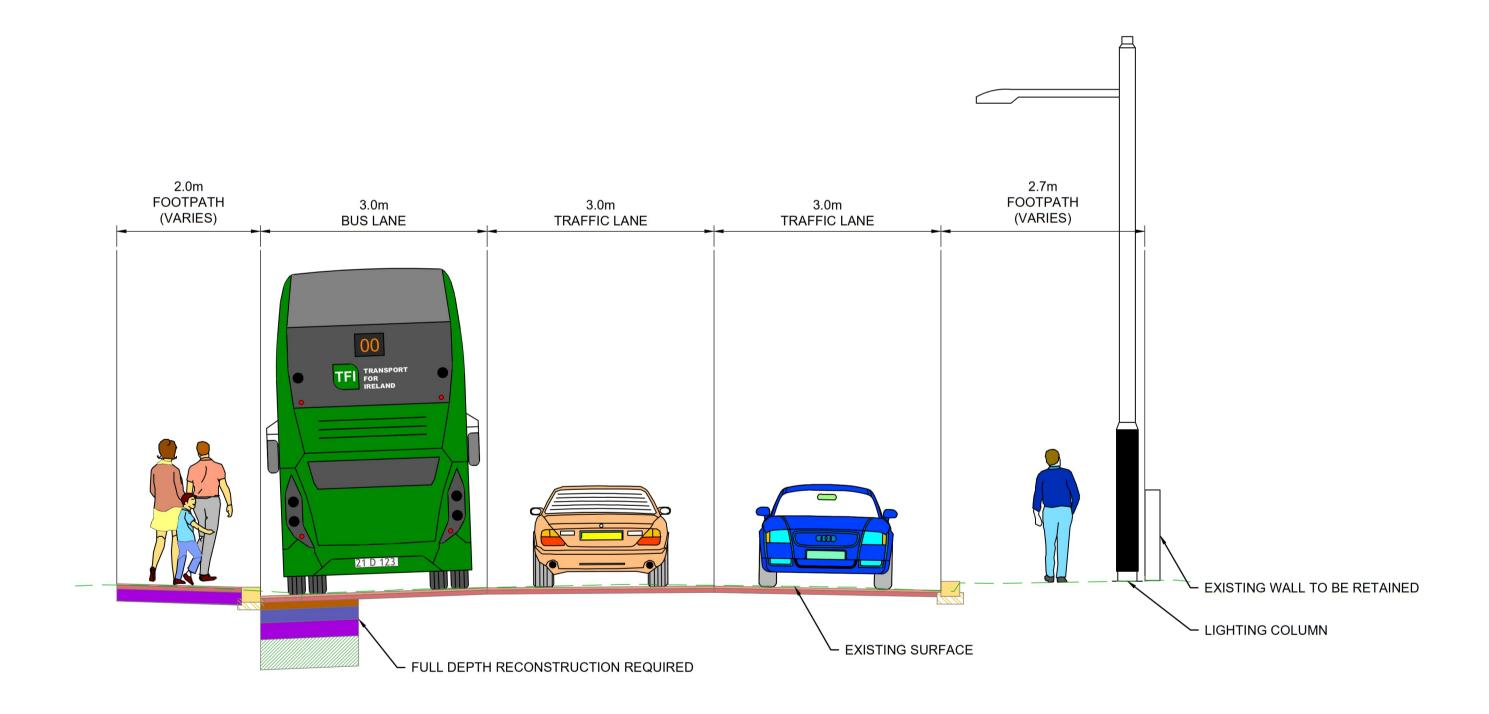
BCIDA-ACM-GEO_CS-0809_XX_00-DR-CR-0012

Sheet Number | Status | 12 of 28 | A

Originator Code

TYPICAL SECTION Y-Y CRUMLIN ROAD

LOCATED ON GA SHEET 25 DRAWING REF: BCIDA-ACM-GEO_GA-0809_XX_00-DR-CR-0025



- ADDITIONAL PROPOSED SCHEME INFORMATION AVAILABLE ON THE DRAWING SERIES PROVIDED WITHIN VOLUME III OF THE ENVIRONMENTAL IMPACT ASSESSMENT REPORT (EIAR).
- WHERE PROPERTY LINE ADJUSTMENTS ARE PROPOSED, NEW BOUNDARY WALLS ARE PROPOSED TO MATCH EXISTING UNLESS OTHERWISE DETERMINED IN CONSULTATION WITH THE LANDOWNER.

TYPICAL SECTION Z-Z CRUMLIN ROAD

LOCATED ON GA SHEET 26 DRAWING REF: BCIDA-ACM-GEO_GA-0809_XX_00-DR-CR-0026

Rev Date Drn Chk'd App'd

 Stational Transport Authority (NTA) 2023. This drawing is confidential and the copyright in it is owned by NTA. This drawing must not be either loaned, copied or otherwise reproduced in whole or in part or used for any purpose without the prior permission of NTA. This drawing is to be used for the design element identified in

the titlebox. Other information shown is to be considered indicative only. The drawing is to be read in conjunction with all other relevant design drawings.
O.S. data used for plans are printed under © Ordnance Survey Ireland Government of Ireland. All rights reserved. Licence Number 2023/OSi_NMA_180 National Transport Authority. All elevations are in metres and relate to OSi Geoid Model

(OSGM15) Malin Head. All Co-ordinates are in Irish

GPS station. d. Information concerning the position of apparatus shown on this drawing is based on drawings supplied by the utility owners and/or the utility works contractor, whilst every care has been taken in the preparation of this drawing, positions should be taken as approximate and are intended for general guidance only and no representation is made by the NTA as to the accuracy, completeness, sufficiency or otherwise of this drawing and the position of the apparatus. The information contained herein does not purport to be comprehensive or final as the apparatus is subject to being altered and/or superceded.

Recipients should not rely on this information. Any liabilities

are hereby expressly disclaimed.

Transverse Mercator Grid (ITM) as defined by OSi active local e. The information contained herein has been provided by the NTA but does not purport to be comprehensive or final.
Recipients should not rely on the information. Neither the NTA nor any of its directors, officers, employees, agents, stakeholders or advisers make any representation or warranty as to, or accept any liability or responsibility in relation to, the adequacy, accuracy, reasonableness or completeness of the information provided as part of this document or any matter on which the information is based (including but not limited to loss or damage arising as a result of reliance by recipients on the information or any part of it). Any liabilities are hereby expressly disclaimed.



Anna							
	M01	21/03/23	EM	AD	CA	ISSUE FOR PHASE 4: PLANNING	
ject d 2040							Údará
d 2040							Nation
Ireland's							Date 21/03/23
ture							Project Code
7 500 1 4							P.O.D.A

Description

Údarás Náisiúnta Iompair National Transport Authority Scale _{1:50} @ A1 Drawn

Originator Code

Engineering Designer **AECOM**

1:100 @ A3 E.MINCHER A.DUGGAN C.ACTON

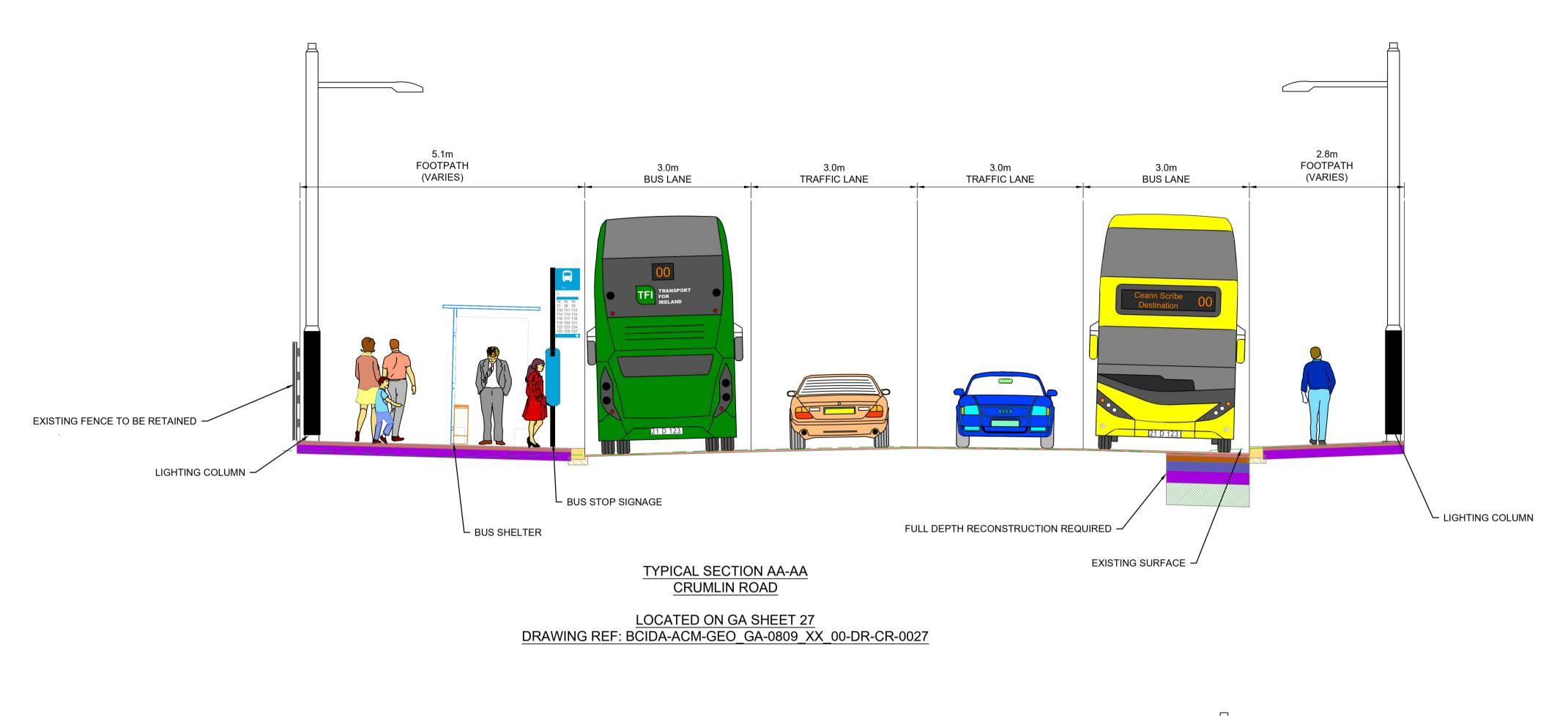
MOTT MACDONALD

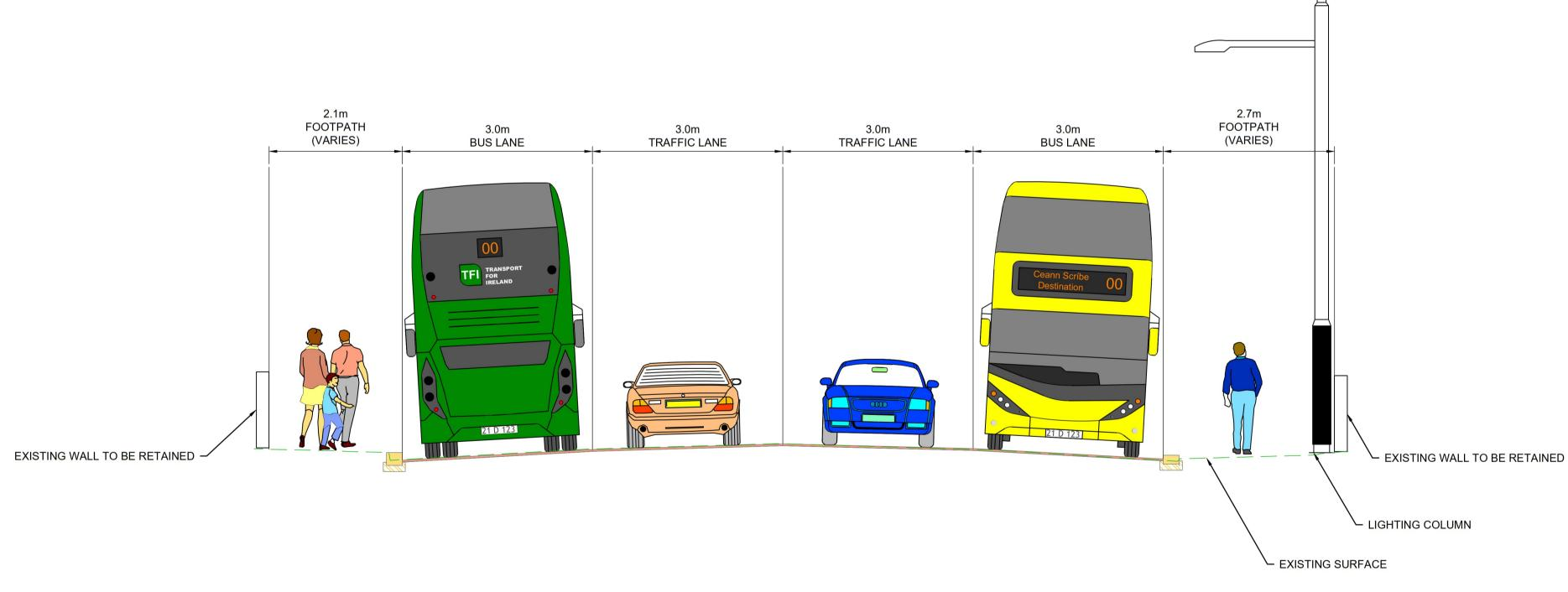
Checked Approved

BUSCONNECTS DUBLIN CORE BUS CORRIDORS INFRASTRUCTURE WORKS

TALLAGHT/CLONDALKIN TO CITY CENTRE CORE BUS CORRIDOR SCHEME TYPICAL CROSS SECTIONS

Drawing File Name Sheet Number Status BCIDA-ACM-GEO_CS-0809_XX_00-DR-CR-0013 | 13 of 28 | A





- ADDITIONAL PROPOSED SCHEME INFORMATION AVAILABLE ON THE DRAWING SERIES PROVIDED WITHIN VOLUME III OF THE ENVIRONMENTAL IMPACT ASSESSMENT REPORT (EIAR).
- WHERE PROPERTY LINE ADJUSTMENTS ARE PROPOSED, NEW BOUNDARY WALLS ARE PROPOSED TO MATCH EXISTING UNLESS OTHERWISE DETERMINED IN CONSULTATION WITH THE LANDOWNER.

Stational Transport Authority (NTA) 2023. This drawing is confidential and the copyright in it is owned by NTA. This drawing must not be either loaned, copied or otherwise reproduced in whole or in part or used for any purpose without the prior permission of NTA.

This drawing is to be used for the design element identified in the titlebox. Other information shown is to be considered indicative only. The drawing is to be read in conjunction with all other relevant design drawings. O.S. data used for plans are printed under © Ordnance Survey Ireland Government of Ireland. All rights reserved. Licence Number 2023/OSi_NMA_180 National Transport Authority. All

(OSGM15) Malin Head. All Co-ordinates are in Irish

- contained herein does not purport to be comprehensive or final as the apparatus is subject to being altered and/or superceded. Recipients should not rely on this information. Any liabilities elevations are in metres and relate to OSi Geoid Model
- Transverse Mercator Grid (ITM) as defined by OSi active local e. The information contained herein has been provided by the GPS station. d. Information concerning the position of apparatus shown on this drawing is based on drawings supplied by the utility owners and/or the utility works contractor, whilst every care has been taken in the preparation of this drawing, positions should be taken as approximate and are intended for general guidance only and no representation is made by the NTA as to the accuracy, completeness, sufficiency or otherwise of this drawing and the position of the apparatus. The information
 - NTA but does not purport to be comprehensive or final.
 Recipients should not rely on the information. Neither the NTA nor any of its directors, officers, employees, agents, stakeholders or advisers make any representation or warranty as to, or accept any liability or responsibility in relation to, the adequacy, accuracy, reasonableness or completeness of the information provided as part of this document or any matter on which the information is based (including but not limited to loss or damage arising as a result of reliance by recipients on the information or any part of it). Any liabilities are hereby expressly disclaimed.

Project
Ireland 2040
Building Ireland's
Future

	Not the second					
	4: PLANNING	CA	AD	EM	21/03/23	M01
N						
Údar						
Natio						
Date						
21/03/23						
Project Code						
Project Code BCIDA						

Description

TYPICAL SECTION AB-AB CRUMLIN ROAD

LOCATED ON GA SHEET 28

DRAWING REF: BCIDA-ACM-GEO_GA-0809_XX_00-DR-CR-0028

Rev Date Drn Chk'd App'd

Scale 1:50 @ A1 Drawn Checked Approved 1:100 @ A3 E.MINCHER A.DUGGAN C.ACTON	Údarás Náis National Tran			AECC	MC MC	⁻ М
	03/23	Scale	_			

ACM

Originator Code

Client

ngineering Designer **AECOM**

Checked Approved

MOTT MACDONALD

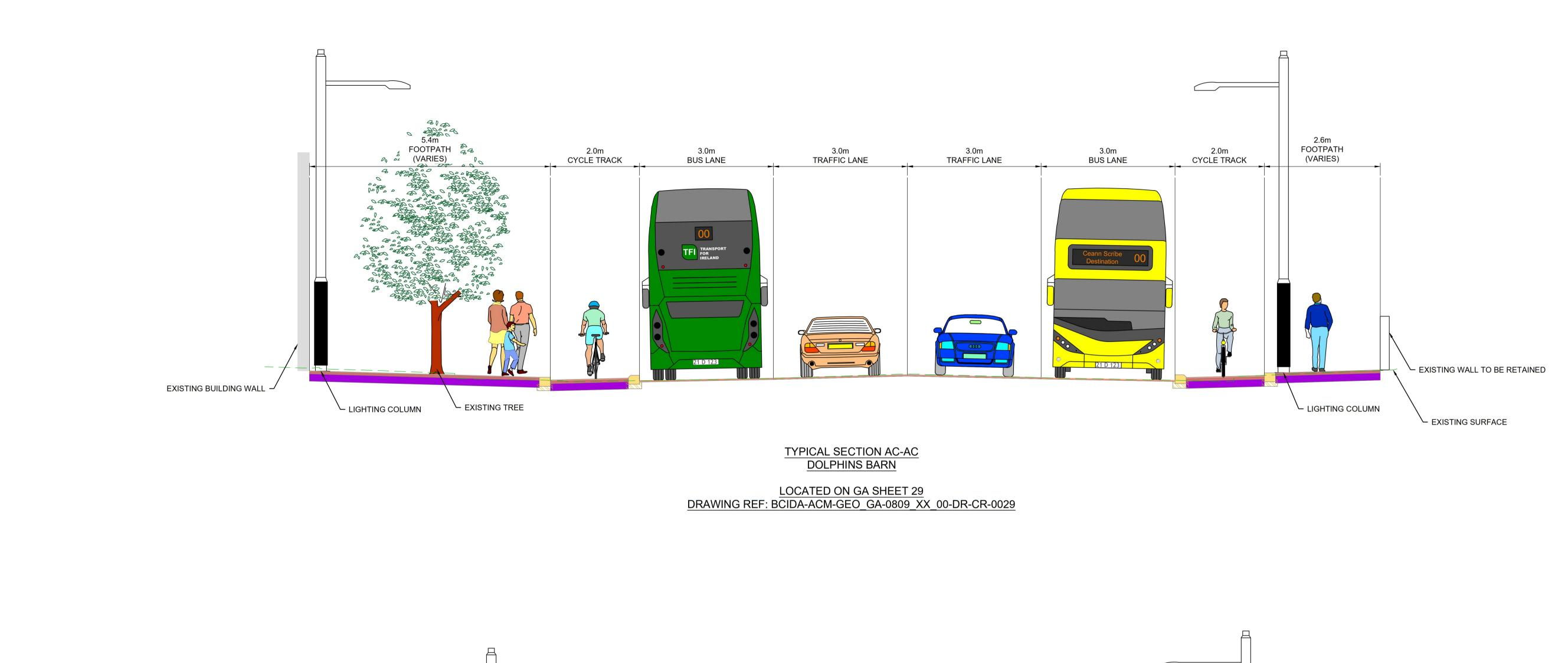
BUSCONNECTS DUBLIN CORE BUS CORRIDORS INFRASTRUCTURE WORKS

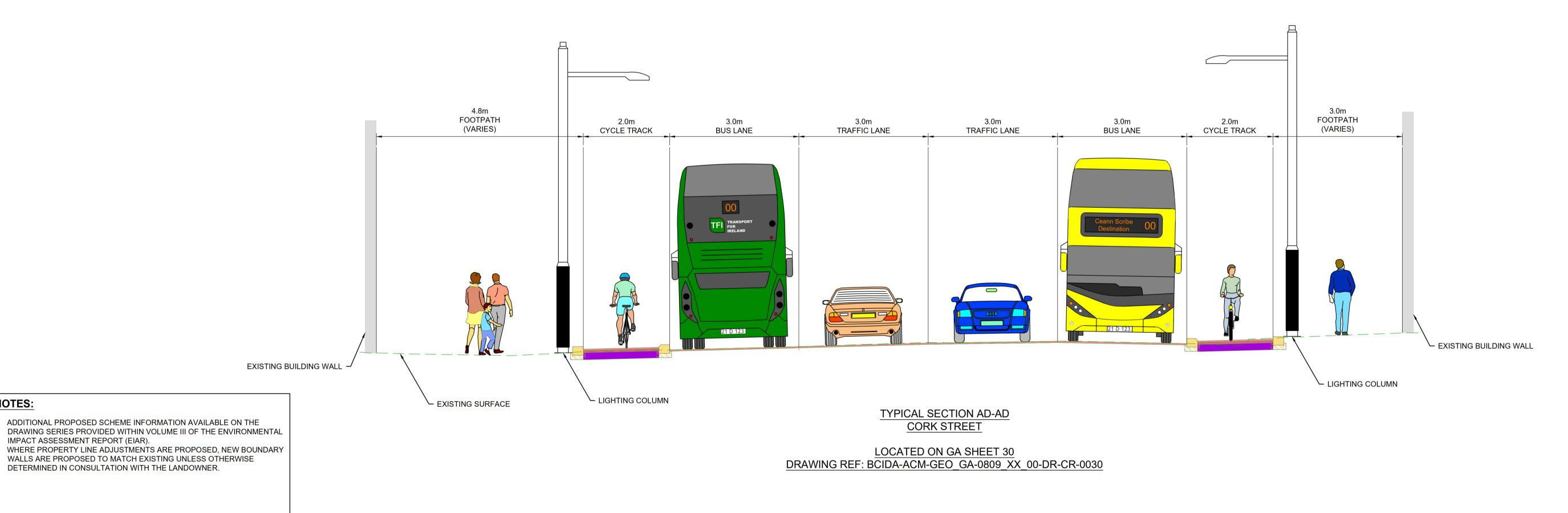
TALLAGHT/CLONDALKIN TO CITY CENTRE CORE BUS CORRIDOR SCHEME TYPICAL CROSS SECTIONS

Drawing File Name

BCIDA-ACM-GEO_CS-0809_XX_00-DR-CR-0014

Sheet Number | Status | 14 of 28 | A





Disclaimer

a. © National Transport Authority (NTA) 2023. This drawing is confidential and the copyright in it is owned by NTA. This drawing must not be either loaned, copied or otherwise reproduced in whole or in part or used for any purpose without the prior permission of NTA.

DETERMINED IN CONSULTATION WITH THE LANDOWNER.

This drawing is to be used for the design element identified in the titlebox. Other information shown is to be considered indicative only. The drawing is to be read in conjunction with all other relevant design drawings.
O.S. data used for plans are printed under © Ordnance Survey Ireland Government of Ireland. All rights reserved. Licence Number 2023/OSi_NMA_180 National Transport Authority. All elevations are in metres and relate to OSi Geoid Model

(OSGM15) Malin Head. All Co-ordinates are in Irish

Transverse Mercator Grid (ITM) as defined by OSi active local e. The information contained herein has been provided by the GPS station. d. Information concerning the position of apparatus shown on this drawing is based on drawings supplied by the utility owners and/or the utility works contractor, whilst every care has been taken in the preparation of this drawing, positions should be taken as approximate and are intended for general guidance only and no representation is made by the NTA as to the accuracy, completeness, sufficiency or otherwise of this drawing and the position of the apparatus. The information

contained herein does not purport to be comprehensive or final

as the apparatus is subject to being altered and/or superceded.

Recipients should not rely on this information. Any liabilities

are hereby expressly disclaimed.

NTA but does not purport to be comprehensive or final.
Recipients should not rely on the information. Neither the NTA nor any of its directors, officers, employees, agents, stakeholders or advisers make any representation or warranty as to, or accept any liability or responsibility in relation to, the adequacy, accuracy, reasonableness or completeness of the information provided as part of this document or any matter on which the information is based (including but not limited to loss or damage arising as a result of reliance by recipients on the information or any part of it). Any liabilities are hereby expressly disclaimed.

Project
Ireland 2040
Building Ireland's
Future

Rev	Date	Drn	Chk'd	App'd	Description	Client
M01	21/03/23	EM	AD	CA	ISSUE FOR PHASE 4: PLANNING	N
						Údará
						Natior Date
						21/03/23
						Project Code

			Engineering D	esigner
	siúnta lompai nsport Authorit		AECO	MC
100	Scale 1:50	@ A1	Drawn	Checked

Originator Code

AECOM Checked Approved


1:100 @ A3 E.MINCHER A.DUGGAN C.ACTON

MOTT MACDONALD

BUSCONNECTS DUBLIN CORE BUS CORRIDORS INFRASTRUCTURE WORKS

Drawing File Name
BCIDA-ACM-GEO_CS-0809_XX_00-DR-CR-0015
Sheet Number | Status | 15 of 28 | A

TALLAGHT/CLONDALKIN TO CITY CENTRE CORE BUS CORRIDOR SCHEME TYPICAL CROSS SECTIONS



ADDITIONAL PROPOSED SCHEME INFORMATION AVAILABLE ON THE DRAWING SERIES PROVIDED WITHIN VOLUME III OF THE ENVIRONMENTAL IMPACT ASSESSMENT REPORT (EIAR).

WHERE PROPERTY LINE ADJUSTMENTS ARE PROPOSED, NEW BOUNDARY WALLS ARE PROPOSED TO MATCH EXISTING UNLESS OTHERWISE DETERMINED IN CONSULTATION WITH THE LANDOWNER.

a. © National Transport Authority (NTA) 2023. This drawing is confidential and the copyright in it is owned by NTA. This drawing must not be either loaned, copied or otherwise reproduced in whole or in part or used for any purpose without the prior permission of NTA.

This drawing is to be used for the design element identified in the titlebox. Other information shown is to be considered indicative only. The drawing is to be read in conjunction with all other relevant design drawings. O.S. data used for plans are printed under © Ordnance Survey Ireland Government of Ireland. All rights reserved. Licence Number 2023/OSi_NMA_180 National Transport Authority. All

d. Information concerning the position of apparatus shown on this drawing is based on drawings supplied by the utility owners and/or the utility works contractor, whilst every care has been taken in the preparation of this drawing, positions should be taken as approximate and are intended for general guidance only and no representation is made by the NTA as to the accuracy, completeness, sufficiency or otherwise of this drawing and the position of the apparatus. The information contained herein does not purport to be comprehensive or final as the apparatus is subject to being altered and/or superceded. elevations are in metres and relate to OSi Geoid Model Recipients should not rely on this information. Any liabilities (OSGM15) Malin Head. All Co-ordinates are in Irish

GPS station.

Transverse Mercator Grid (ITM) as defined by OSi active local e. The information contained herein has been provided by the NTA but does not purport to be comprehensive or final. Recipients should not rely on the information. Neither the NTA nor any of its directors, officers, employees, agents, stakeholders or advisers make any representation or warranty as to, or accept any liability or responsibility in relation to, the adequacy, accuracy, reasonableness or completeness of the information provided as part of this document or any matter on which the information is based (including but not limited to loss or damage arising as a result of reliance by recipients on the information or any part of it). Any liabilities are hereby expressly disclaimed.

Project
Ireland 2040
Building Ireland's
Future

Client	Description	App'd	Chk'd	Drn	Date	Rev
	UE FOR PHASE 4: PLANNING	CA	AD	EM	21/03/23	M01
Úda Natio						
Date						
21/03/23						
Project Code BCIDA						

Údarás Náisiúnta Iompair National Transport Authority Scale _{1:50} @ A1 Drawn

Originator Code

Engineering Designer **AECOM**

1:100 @ A3 E.MINCHER A.DUGGAN C.ACTON

Checked

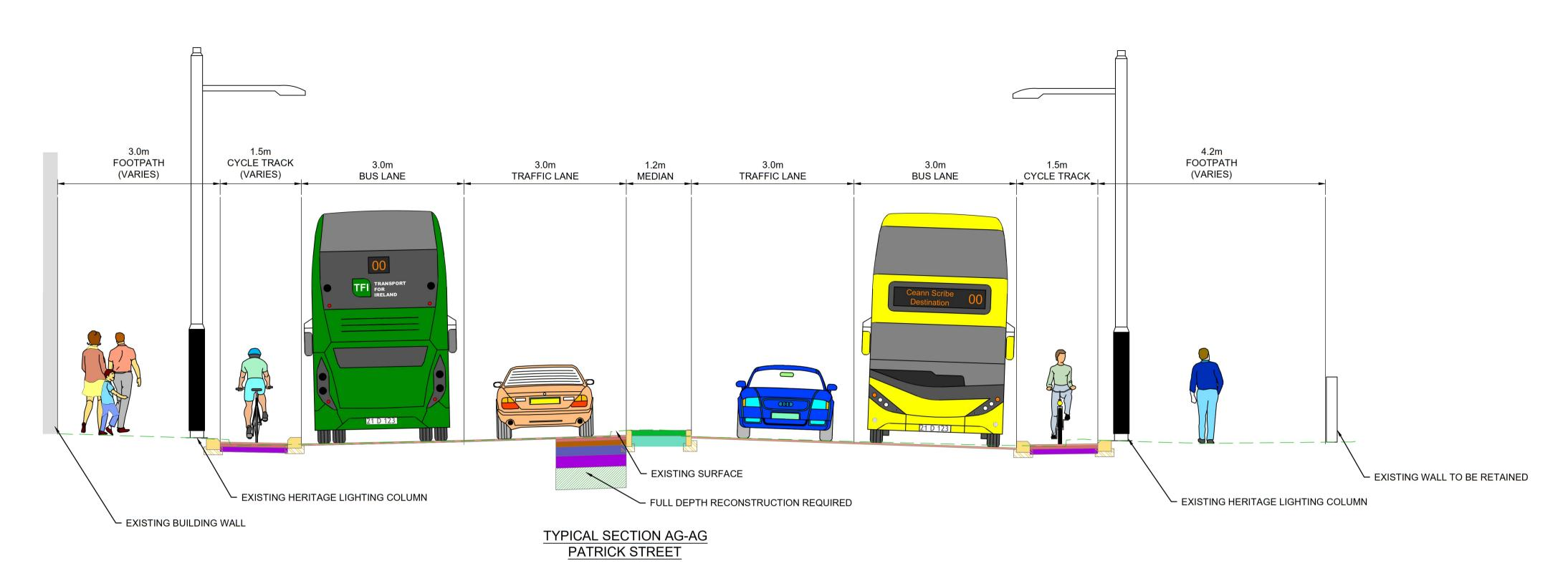
MOTT MACDONALD

Approved

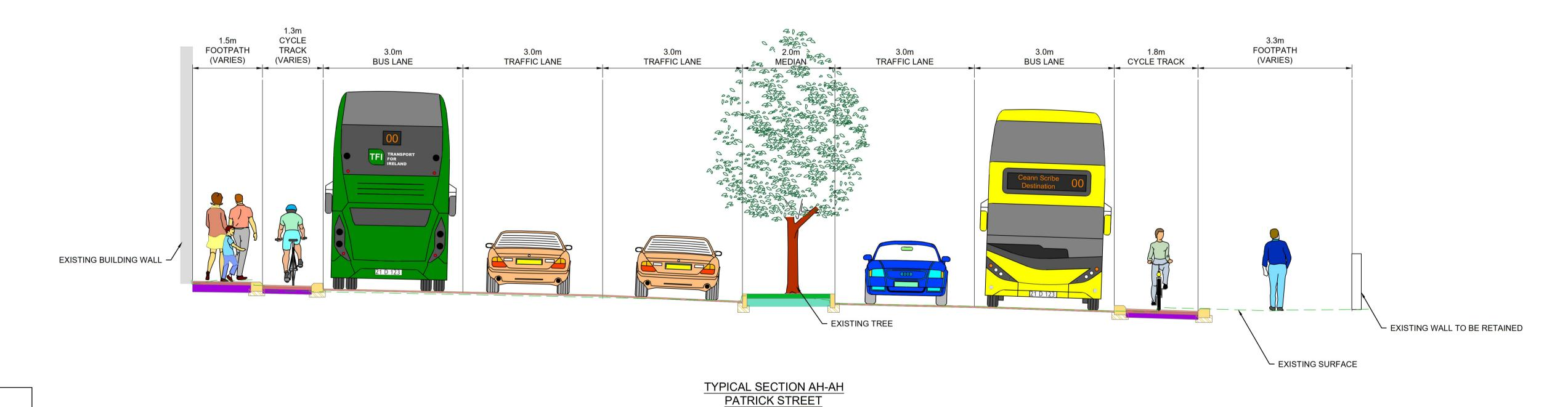
BUSCONNECTS DUBLIN CORE BUS CORRIDORS INFRASTRUCTURE WORKS

TALLAGHT/CLONDALKIN TO CITY CENTRE CORE BUS CORRIDOR SCHEME TYPICAL CROSS SECTIONS

Drawing File Name Sheet Number Status



LOCATED ON GA SHEET 33 DRAWING REF: BCIDA-ACM-GEO_GA-0809_XX_00-DR-CR-0033



LOCATED ON GA SHEET 34

DRAWING REF: BCIDA-ACM-GEO_GA-0809_XX_00-DR-CR-0034

- ADDITIONAL PROPOSED SCHEME INFORMATION AVAILABLE ON THE DRAWING SERIES PROVIDED WITHIN VOLUME III OF THE ENVIRONMENTAL IMPACT ASSESSMENT REPORT (EIAR).
- WHERE PROPERTY LINE ADJUSTMENTS ARE PROPOSED, NEW BOUNDARY WALLS ARE PROPOSED TO MATCH EXISTING UNLESS OTHERWISE DETERMINED IN CONSULTATION WITH THE LANDOWNER.

<u>Disclaimer</u> a. © National Transport Authority (NTA) 2023. This drawing is confidential and the copyright in it is owned by NTA. This drawing must not be either loaned, copied or otherwise reproduced in whole or in part or used for any purpose without the prior permission of NTA.

This drawing is to be used for the design element identified in the titlebox. Other information shown is to be considered indicative only. The drawing is to be read in conjunction with all other relevant design drawings. O.S. data used for plans are printed under © Ordnance Survey Ireland Government of Ireland. All rights reserved. Licence Number 2023/OSi_NMA_180 National Transport Authority. All

GPS station. d. Information concerning the position of apparatus shown on this drawing is based on drawings supplied by the utility owners

and/or the utility works contractor, whilst every care has been taken in the preparation of this drawing, positions should be taken as approximate and are intended for general guidance only and no representation is made by the NTA as to the accuracy, completeness, sufficiency or otherwise of this drawing and the position of the apparatus. The information contained herein does not purport to be comprehensive or final as the apparatus is subject to being altered and/or superceded. Recipients should not rely on this information. Any liabilities

are hereby expressly disclaimed.

Transverse Mercator Grid (ITM) as defined by OSi active local e. The information contained herein has been provided by the NTA but does not purport to be comprehensive or final. Recipients should not rely on the information. Neither the NTA nor any of its directors, officers, employees, agents, stakeholders or advisers make any representation or warranty as to, or accept any liability or responsibility in relation to, the adequacy, accuracy, reasonableness or completeness of the information provided as part of this document or any matter on which the information is based (including but not limited to loss or damage arising as a result of reliance by recipients on the information or any part of it). Any liabilities are hereby expressly disclaimed.

Project Ireland 2040
Building Ireland's Future

٧	Date	Drn	Chk'd	App'd	Description	Client
1 2	1/03/23	EM	AD	CA	ISSUE FOR PHASE 4: PLANNING	N
						Údar Nation
						Date 21/03/23
						Project Code

AECOM

Checked

A.DUGGAN

MOTT MACDONALD

C.ACTON

Drawing File Name

BUSCONNECTS DUBLIN CORE BUS CORRIDORS INFRASTRUCTURE WORKS

Sheet Number | Status

17 of 28

TALLAGHT/CLONDALKIN TO CITY CENTRE CORE BUS CORRIDOR SCHEME TYPICAL CROSS SECTIONS Approved

BCIDA-ACM-GEO_CS-0809_XX_00-DR-CR-0017

BCIDA ACM DO NOT SCALE USE FIGURED DIMENSIONS ONLY

1:100 @ A3 E.MINCHER

QMS Code


Scale _{1:50} @ A1 Drawn

Originator Code

Údarás Náisiúnta Iompair

National Transport Authority

LOCATED ON GA SHEET 35 DRAWING REF: BCIDA-ACM-GEO GA-0809 XX 00-DR-CR-0035



- ADDITIONAL PROPOSED SCHEME INFORMATION AVAILABLE ON THE DRAWING SERIES PROVIDED WITHIN VOLUME III OF THE ENVIRONMENTAL
- IMPACT ASSESSMENT REPORT (EIAR).
 WHERE PROPERTY LINE ADJUSTMENTS ARE PROPOSED, NEW BOUNDARY
 WALLS ARE PROPOSED TO MATCH EXISTING UNLESS OTHERWISE DETERMINED IN CONSULTATION WITH THE LANDOWNER.

 Solutional Transport Authority (NTA) 2023. This drawing is confidential and the copyright in it is owned by NTA. This drawing must not be either loaned, copied or otherwise reproduced in whole or in part or used for any purpose without the prior permission of NTA.

- This drawing is to be used for the design element identified in the titlebox. Other information shown is to be considered indicative only. The drawing is to be read in conjunction with all other relevant design drawings. O.S. data used for plans are printed under © Ordnance Survey Ireland Government of Ireland. All rights reserved. Licence Number 2023/OSi_NMA_180 National Transport Authority. All
- elevations are in metres and relate to OSi Geoid Model (OSGM15) Malin Head. All Co-ordinates are in Irish
- Transverse Mercator Grid (ITM) as defined by OSi active local e. The information contained herein has been provided by the GPS station. d. Information concerning the position of apparatus shown on this drawing is based on drawings supplied by the utility owners and/or the utility works contractor, whilst every care has been taken in the preparation of this drawing, positions should be taken as approximate and are intended for general guidance only and no representation is made by the NTA as to the accuracy, completeness, sufficiency or otherwise of this drawing and the position of the apparatus. The information contained herein does not purport to be comprehensive or final

as the apparatus is subject to being altered and/or superceded.

Recipients should not rely on this information. Any liabilities

NTA but does not purport to be comprehensive or final.
Recipients should not rely on the information. Neither the NTA nor any of its directors, officers, employees, agents, stakeholders or advisers make any representation or warranty as to, or accept any liability or responsibility in relation to, the adequacy, accuracy, reasonableness or completeness of the information provided as part of this document or any matter on which the information is based (including but not limited to loss or damage arising as a result of reliance by recipients on the information or any part of it). Any liabilities are hereby expressly disclaimed.

Project
Ireland 2040
Building Ireland's
Future

	Rev	Date	Drn	Chk'd	App'd	Description	Client
	M01	21/03/23	EM	AD	CA	ISSUE FOR PHASE 4: PLANNING	
oot							
ect							Údará Nation
2040							Date
eland's							21/03/23
re							Project Code

Údarás Náisiúnta Iompair National Transport Authority Scale _{1:50} @ A1 Drawn 1:100 @ A3 E.MINCHER A.DUGGAN C.ACTON

Originator Code

Engineering Designer **AECOM**

MOTT MACDONALD Checked Approved

Drawing File Name

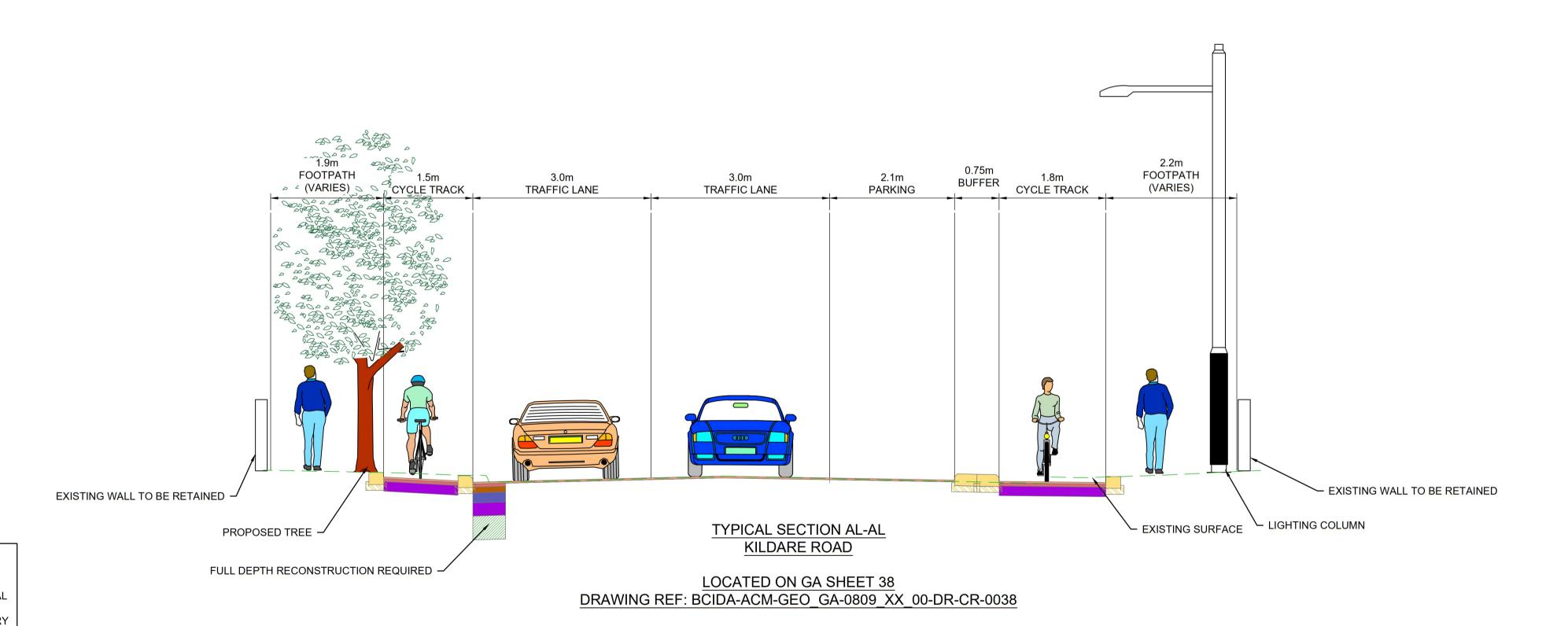
BUSCONNECTS DUBLIN CORE BUS CORRIDORS INFRASTRUCTURE WORKS

BCIDA-ACM-GEO_CS-0809_XX_00-DR-CR-0018 | 18 of 28 | A

TALLAGHT/CLONDALKIN TO CITY CENTRE CORE BUS CORRIDOR SCHEME TYPICAL CROSS SECTIONS

Sheet Number Status

BCIDA ACM DO NOT SCALE USE FIGURED DIMENSIONS ONLY



NOTES:

ADDITIONAL PROPOSED SCHEME INFORMATION AVAILABLE ON THE DRAWING SERIES PROVIDED WITHIN VOLUME III OF THE ENVIRONMENTAL IMPACT ASSESSMENT REPORT (EIAR).

WHERE PROPERTY LINE ADJUSTMENTS ARE PROPOSED, NEW BOUNDARY WALLS ARE PROPOSED TO MATCH EXISTING UNLESS OTHERWISE DETERMINED IN CONSULTATION WITH THE LANDOWNER.

a. © National Transport Authority (NTA) 2023. This drawing is confidential and the copyright in it is owned by NTA. This drawing must not be either loaned, copied or otherwise reproduced in whole or in part or used for any purpose without the prior permission of NTA.

This drawing is to be used for the design element identified in the titlebox. Other information shown is to be considered indicative only. The drawing is to be read in conjunction with all other relevant design drawings. O.S. data used for plans are printed under © Ordnance Survey Ireland Government of Ireland. All rights reserved. Licence Number 2023/OSi_NMA_180 National Transport Authority. All elevations are in metres and relate to OSi Geoid Model

(OSGM15) Malin Head. All Co-ordinates are in Irish

Transverse Mercator Grid (ITM) as defined by OSi active local e. The information contained herein has been provided by the GPS station. d. Information concerning the position of apparatus shown on this drawing is based on drawings supplied by the utility owners and/or the utility works contractor, whilst every care has been taken in the preparation of this drawing, positions should be taken as approximate and are intended for general guidance only and no representation is made by the NTA as to the accuracy, completeness, sufficiency or otherwise of this drawing and the position of the apparatus. The information contained herein does not purport to be comprehensive or final as the apparatus is subject to being altered and/or superceded. expressly disclaimed.

Recipients should not rely on this information. Any liabilities

NTA but does not purport to be comprehensive or final. Recipients should not rely on the information. Neither the NTA nor any of its directors, officers, employees, agents, stakeholders or advisers make any representation or warranty as to, or accept any liability or responsibility in relation to, the adequacy, accuracy, reasonableness or completeness of the information provided as part of this document or any matter on which the information is based (including but not limited to loss or damage arising as a result of reliance by recipients on the information or any part of it). Any liabilities are hereby

Project
Ireland 2040
Building Ireland's
Future

Rev	Date	Drn	Chk'd	App'd	Description	Client
M01	21/03/23	EM	AD	CA	ISSUE FOR PHASE 4: PLANNING	
						Údará Nation
						Date
						21/03/23
						Project Code
						D C I D A

Údarás Náisiúnta Iompair National Transport Authority Scale _{1:50} @ A1 Drawn

Originator Code

Engineering Designer **AECOM**

1:100 @ A3 E.MINCHER A.DUGGAN C.ACTON

Checked

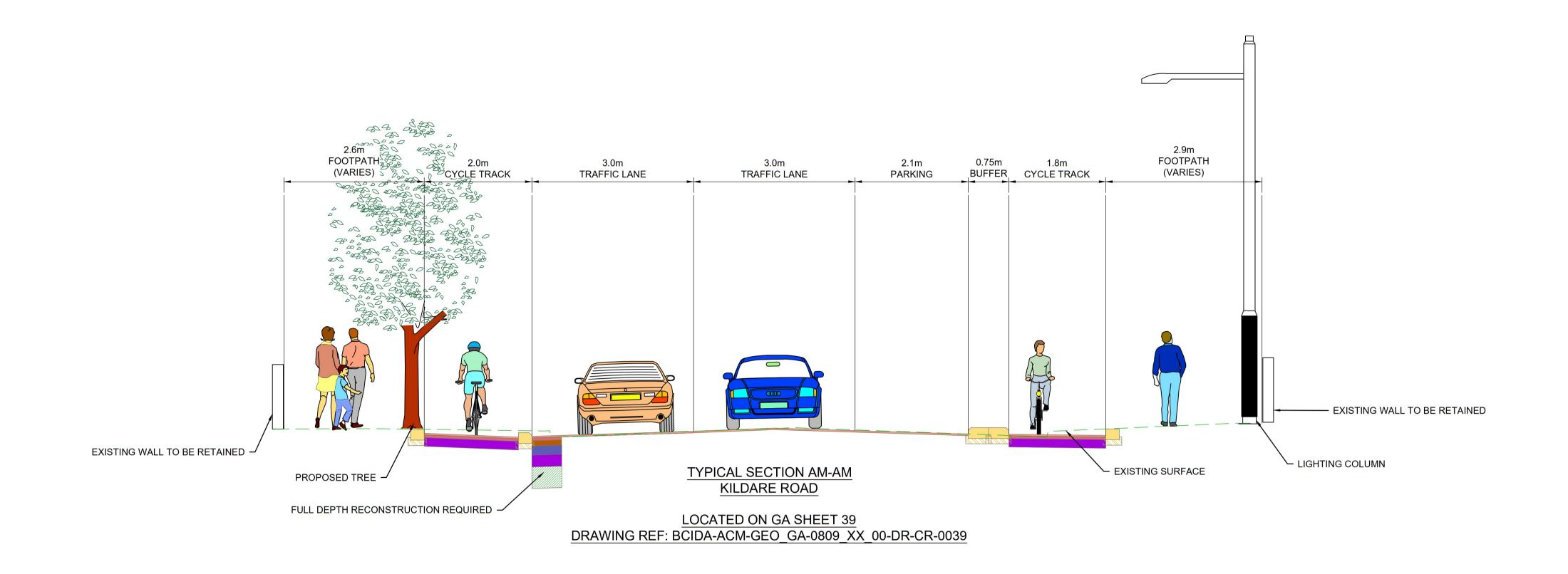
MOTT MACDONALD

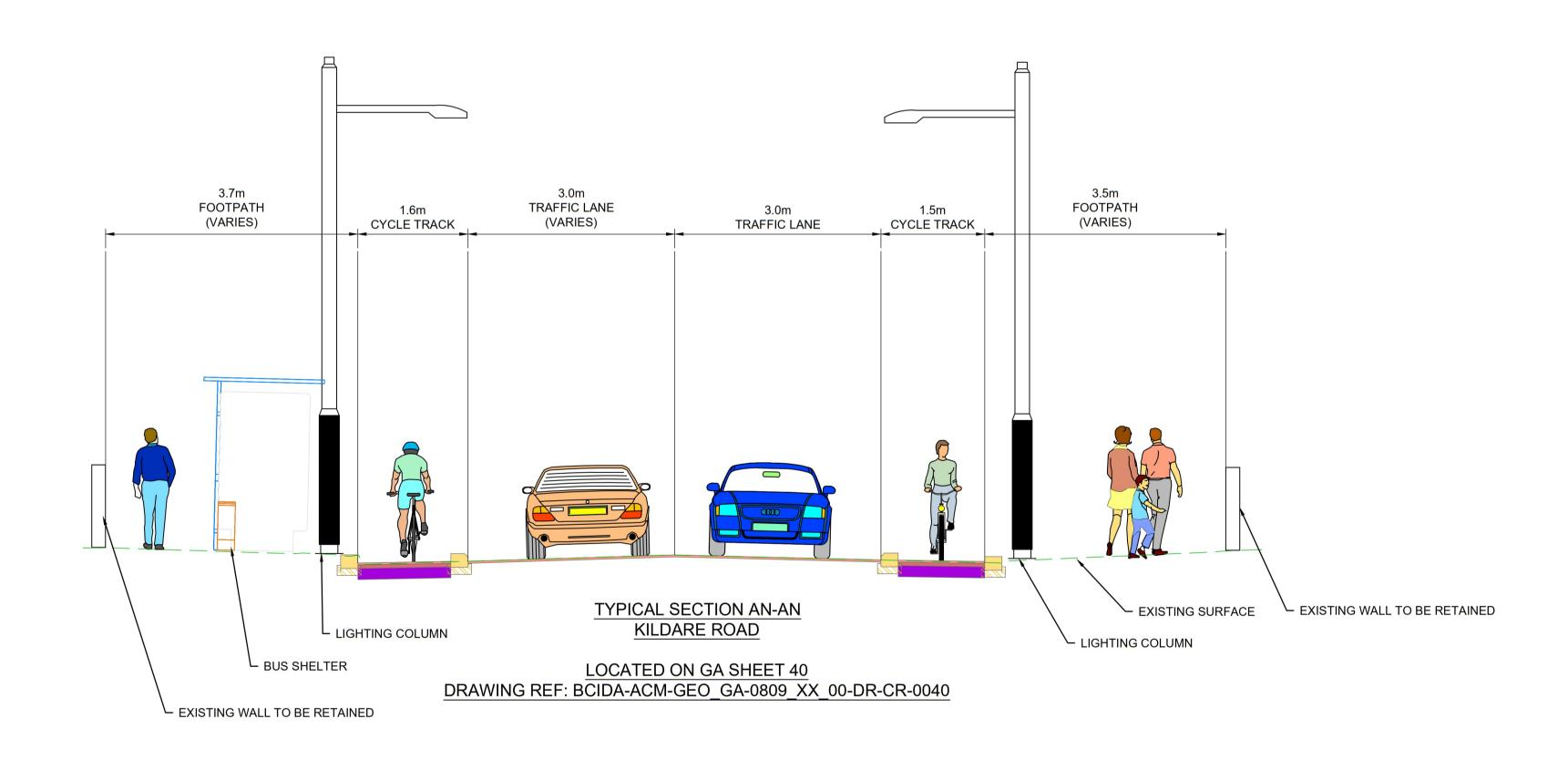
Approved

BUSCONNECTS DUBLIN CORE BUS CORRIDORS INFRASTRUCTURE WORKS

TALLAGHT/CLONDALKIN TO CITY CENTRE CORE BUS CORRIDOR SCHEME TYPICAL CROSS SECTIONS

Drawing File Name Sheet Number | Status BCIDA-ACM-GEO_CS-0809_XX_00-DR-CR-0019 | 19 of 28 | A





- ADDITIONAL PROPOSED SCHEME INFORMATION AVAILABLE ON THE DRAWING SERIES PROVIDED WITHIN VOLUME III OF THE ENVIRONMENTAL IMPACT ASSESSMENT REPORT (EIAR).
- WHERE PROPERTY LINE ADJUSTMENTS ARE PROPOSED, NEW BOUNDARY WALLS ARE PROPOSED TO MATCH EXISTING UNLESS OTHERWISE DETERMINED IN CONSULTATION WITH THE LANDOWNER.

 Stational Transport Authority (NTA) 2023. This drawing is confidential and the copyright in it is owned by NTA. This drawing must not be either loaned, copied or otherwise reproduced in whole or in part or used for any purpose without the prior permission of NTA.

This drawing is to be used for the design element identified in the titlebox. Other information shown is to be considered indicative only. The drawing is to be read in conjunction with all other relevant design drawings.
O.S. data used for plans are printed under © Ordnance Survey Ireland Government of Ireland. All rights reserved. Licence Number 2023/OSi_NMA_180 National Transport Authority. All elevations are in metres and relate to OSi Geoid Model

(OSGM15) Malin Head. All Co-ordinates are in Irish

Transverse Mercator Grid (ITM) as defined by OSi active local e. The information contained herein has been provided by the GPS station. d. Information concerning the position of apparatus shown on this drawing is based on drawings supplied by the utility owners and/or the utility works contractor, whilst every care has been taken in the preparation of this drawing, positions should be taken as approximate and are intended for general guidance only and no representation is made by the NTA as to the accuracy, completeness, sufficiency or otherwise of this drawing and the position of the apparatus. The information contained herein does not purport to be comprehensive or final as the apparatus is subject to being altered and/or superceded.

Recipients should not rely on this information. Any liabilities

are hereby expressly disclaimed.

NTA but does not purport to be comprehensive or final.
Recipients should not rely on the information. Neither the NTA nor any of its directors, officers, employees, agents, stakeholders or advisers make any representation or warranty as to, or accept any liability or responsibility in relation to, the adequacy, accuracy, reasonableness or completeness of the information provided as part of this document or any matter on which the information is based (including but not limited to loss or damage arising as a result of reliance by recipients on the information or any part of it). Any liabilities are hereby

Project
Ireland 2040
Building Ireland's
Future

Client	Description	App'd	Chk'd	Drn	Date	Rev
	ISSUE FOR PHASE 4: PLANNING	CA	AD	EM	21/03/23	M01
Údará						
Nation						
Date 21/03/23						
Project Code						
BCIDA						

Údarás Náisiúnta Iompair National Transport Authority Scale _{1:50} @ A1 Drawn 1:100 @ A3 E.MINCHER A.DUGGAN C.ACTON

ACM

Originator Code

Engineering Designer **AECOM**

MOTT MACDONALD

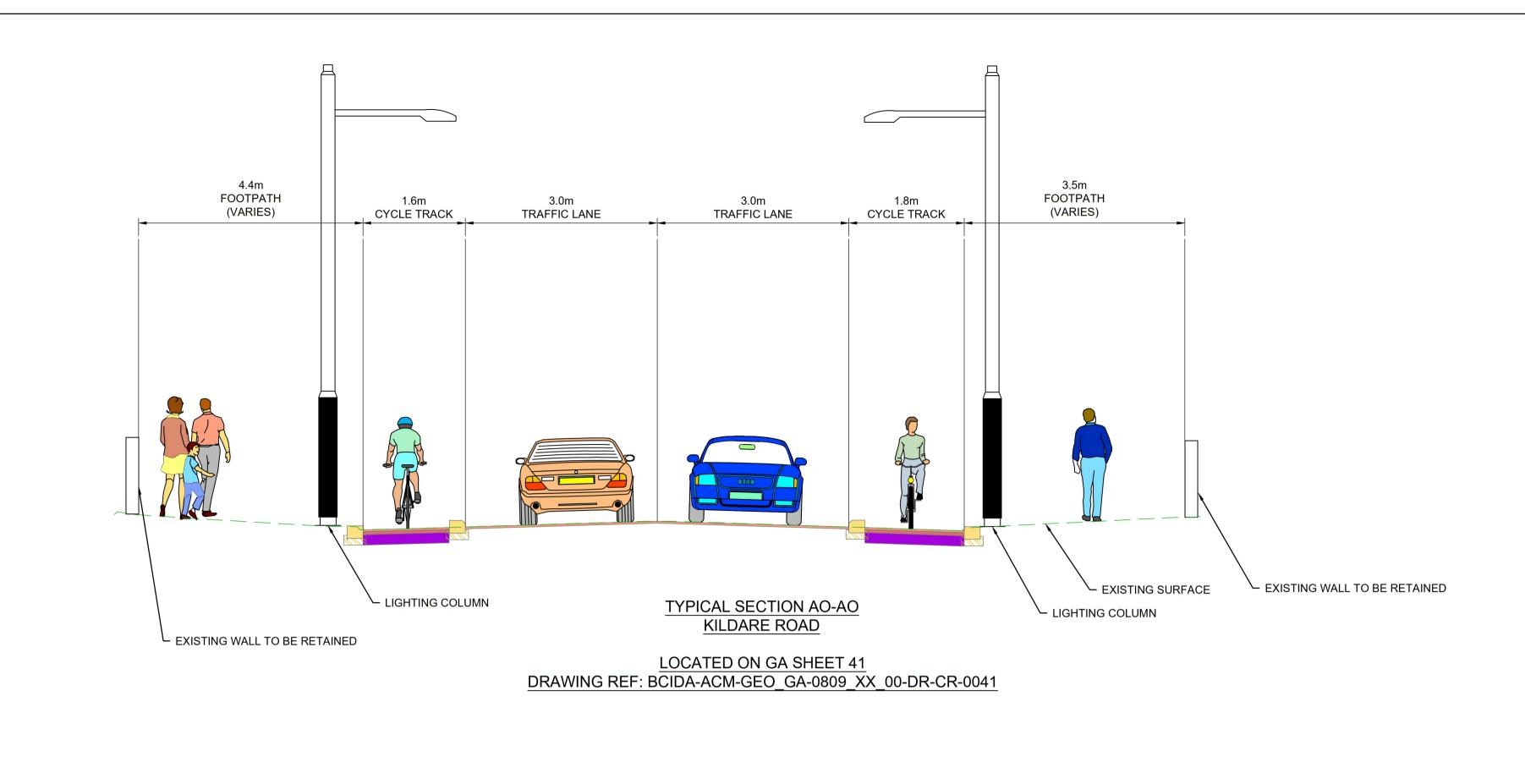
Checked Approved

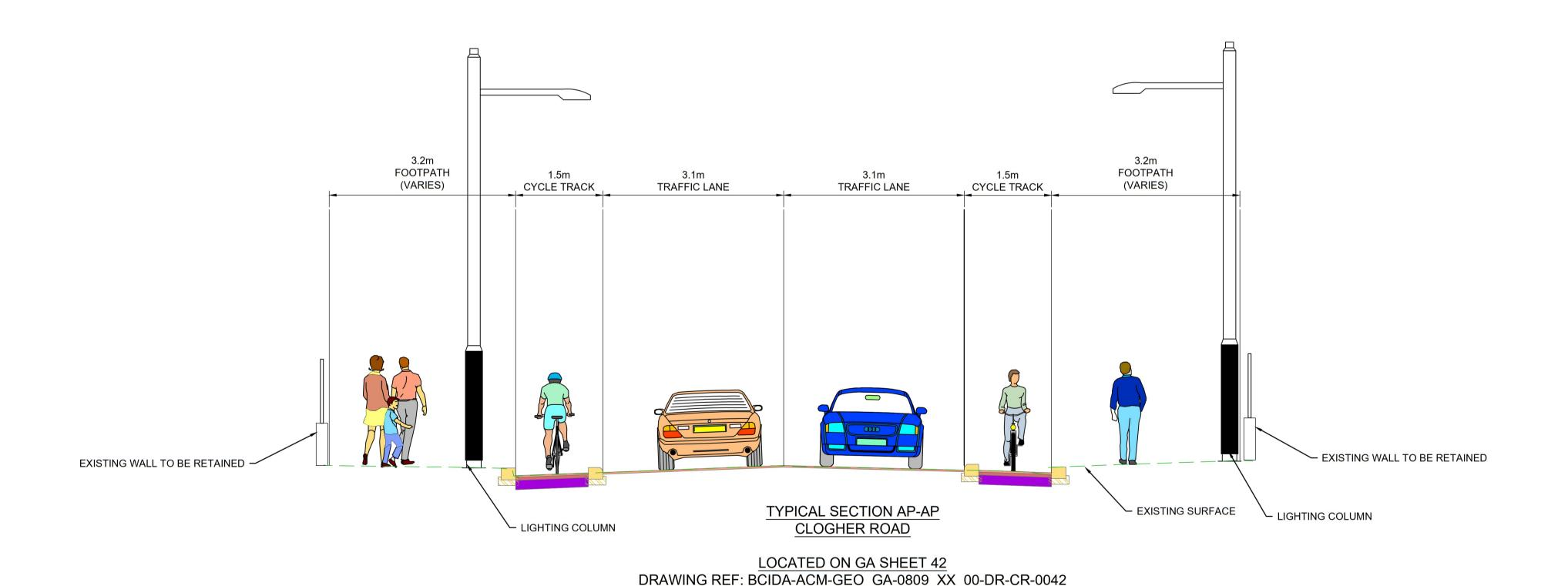
BUSCONNECTS DUBLIN CORE BUS CORRIDORS INFRASTRUCTURE WORKS

TALLAGHT/CLONDALKIN TO CITY CENTRE CORE BUS CORRIDOR SCHEME TYPICAL CROSS SECTIONS

Sheet Number | Status

Drawing File Name BCIDA-ACM-GEO_CS-0809_XX_00-DR-CR-0020 | 20 of 28 | A





ADDITIONAL PROPOSED SCHEME INFORMATION AVAILABLE ON THE DRAWING SERIES PROVIDED WITHIN VOLUME III OF THE ENVIRONMENTAL IMPACT ASSESSMENT REPORT (EIAR).

WHERE PROPERTY LINE ADJUSTMENTS ARE PROPOSED, NEW BOUNDARY WALLS ARE PROPOSED TO MATCH EXISTING UNLESS OTHERWISE DETERMINED IN CONSULTATION WITH THE LANDOWNER.

reproduced in whole or in part or used for any purpose without the prior permission of NTA.

This drawing is to be used for the design element identified in the titlebox. Other information shown is to be considered indicative only. The drawing is to be read in conjunction with all other relevant design drawings.
O.S. data used for plans are printed under © Ordnance Survey Ireland Government of Ireland. All rights reserved. Licence Number 2023/OSi_NMA_180 National Transport Authority. All elevations are in metres and relate to OSi Geoid Model

(OSGM15) Malin Head. All Co-ordinates are in Irish

Transverse Mercator Grid (ITM) as defined by OSi active local e. The information contained herein has been provided by the GPS station. d. Information concerning the position of apparatus shown on this drawing is based on drawings supplied by the utility owners and/or the utility works contractor, whilst every care has been taken in the preparation of this drawing, positions should be taken as approximate and are intended for general guidance only and no representation is made by the NTA as to the accuracy, completeness, sufficiency or otherwise of this drawing and the position of the apparatus. The information contained herein does not purport to be comprehensive or final as the apparatus is subject to being altered and/or superceded.

Recipients should not rely on this information. Any liabilities

are hereby expressly disclaimed.

NTA but does not purport to be comprehensive or final.
Recipients should not rely on the information. Neither the NTA nor any of its directors, officers, employees, agents, stakeholders or advisers make any representation or warranty as to, or accept any liability or responsibility in relation to, the adequacy, accuracy, reasonableness or completeness of the information provided as part of this document or any matter on which the information is based (including but not limited to loss or damage arising as a result of reliance by recipients on the information or any part of it). Any liabilities are hereby

And the second s	1161	
y	M01	21/03
Project		
Project Treland 2040		
Building Ireland's		
Future		

Rev	Date	Drn	Chk'd	App'd	Description	Client
M01	21/03/23	EM	AD	CA	ISSUE FOR PHASE 4: PLANNING	
						Údará Natior
						Date
						21/03/23 Project Code
						1 ,

Údarás Náisiúnta Iompair National Transport Authority Scale 1:50 @ A1 Drawn 1:100 @ A3 E.MINCHER A.DUGGAN C.ACTON

Originator Code

Engineering Designer **AECOM** Checked Approved

MOTT MACDONALD

BUSCONNECTS DUBLIN CORE BUS CORRIDORS INFRASTRUCTURE WORKS

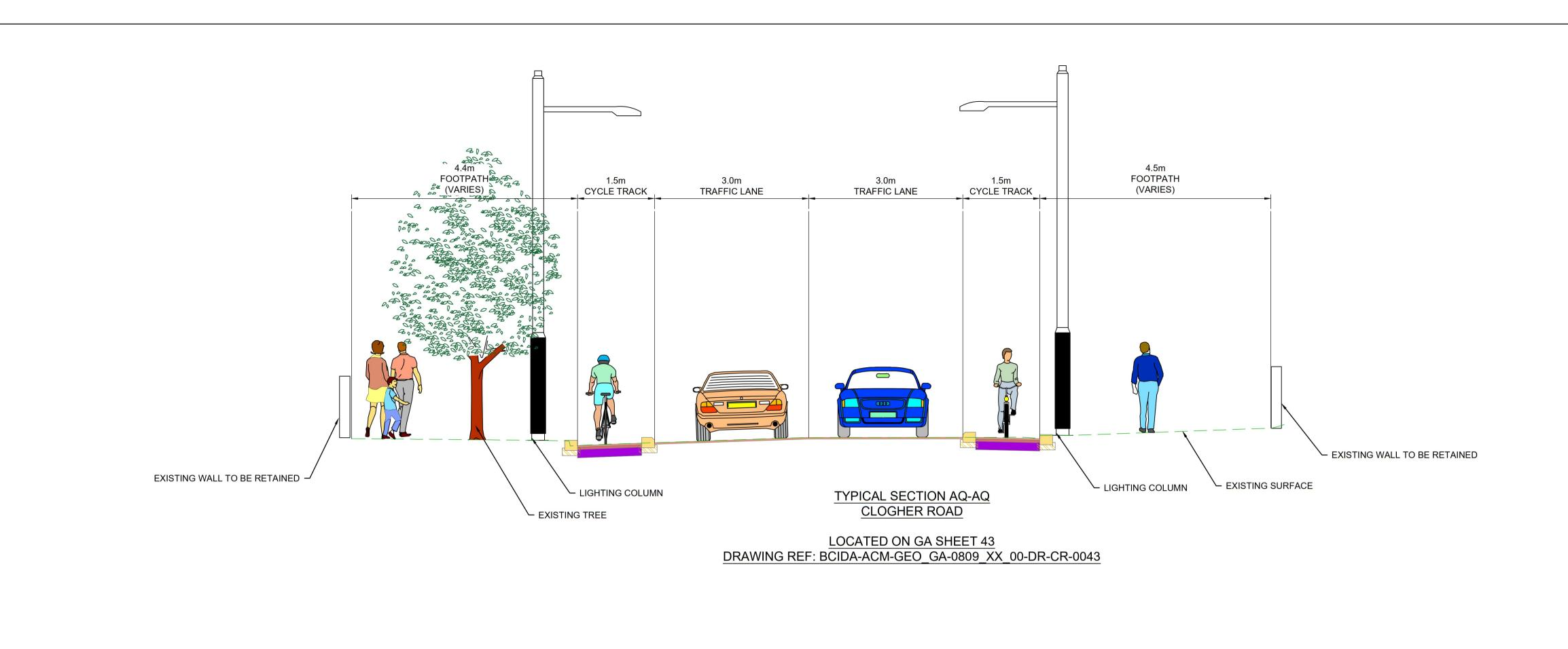
TALLAGHT/CLONDALKIN TO CITY CENTRE CORE BUS CORRIDOR SCHEME TYPICAL CROSS SECTIONS

Sheet Number Status

BCIDA-ACM-GEO_CS-0809_XX_00-DR-CR-0021 21 of 28 A

Drawing File Name

BCIDA ACM DO NOT SCALE USE FIGURED DIMENSIONS ONLY



4.5m FOOTPATH FOOTPATH 3.0m TRAFFIC LANE (VARIES) CYCLE TRACK TRAFFIC LANE CYCLE TRACK TYPICAL SECTION AR-AR EXISTING WALL TO BE RETAINED - LIGHTING COLUMN - EXISTING WALL TO BE RETAINED CLOGHER ROAD LIGHTING COLUMN - EXISTING TREE LOCATED ON GA SHEET 44 - EXISTING SURFACE DRAWING REF: BCIDA-ACM-GEO_GA-0809_XX_00-DR-CR-0044

ADDITIONAL PROPOSED SCHEME INFORMATION AVAILABLE ON THE DRAWING SERIES PROVIDED WITHIN VOLUME III OF THE ENVIRONMENTAL IMPACT ASSESSMENT REPORT (EIAR).

WHERE PROPERTY LINE ADJUSTMENTS ARE PROPOSED, NEW BOUNDARY WALLS ARE PROPOSED TO MATCH EXISTING UNLESS OTHERWISE DETERMINED IN CONSULTATION WITH THE LANDOWNER.

 Stational Transport Authority (NTA) 2023. This drawing is confidential and the copyright in it is owned by NTA. This drawing must not be either loaned, copied or otherwise reproduced in whole or in part or used for any purpose without the prior permission of NTA. This drawing is to be used for the design element identified in

the titlebox. Other information shown is to be considered indicative only. The drawing is to be read in conjunction with all other relevant design drawings.
O.S. data used for plans are printed under © Ordnance Survey Ireland Government of Ireland. All rights reserved. Licence Number 2023/OSi_NMA_180 National Transport Authority. All elevations are in metres and relate to OSi Geoid Model (OSGM15) Malin Head. All Co-ordinates are in Irish

Transverse Mercator Grid (ITM) as defined by OSi active local e. The information contained herein has been provided by the GPS station. d. Information concerning the position of apparatus shown on this drawing is based on drawings supplied by the utility owners and/or the utility works contractor, whilst every care has been taken in the preparation of this drawing, positions should be taken as approximate and are intended for general guidance only and no representation is made by the NTA as to the accuracy, completeness, sufficiency or otherwise of this drawing and the position of the apparatus. The information

contained herein does not purport to be comprehensive or final

as the apparatus is subject to being altered and/or superceded.

Recipients should not rely on this information. Any liabilities

NTA but does not purport to be comprehensive or final.
Recipients should not rely on the information. Neither the NTA nor any of its directors, officers, employees, agents, stakeholders or advisers make any representation or warranty as to, or accept any liability or responsibility in relation to, the adequacy, accuracy, reasonableness or completeness of the information provided as part of this document or any matter on which the information is based (including but not limited to loss or damage arising as a result of reliance by recipients on the information or any part of it). Any liabilities are hereby

expressly disclaimed.

Project
Ireland 2040
Building Ireland's Future

Client	Description	App'd	Chk'd	Drn	Date	Rev
N	ISSUE FOR PHASE 4: PLANNING	CA	AD	EM	21/03/23	M01
Údara Nation						
Date 21/03/23						
Project Code BCIDA						

Údarás Náisiúnta Iompair National Transport Authority Scale _{1:50} @ A1 Drawn 1:100 @ A3 E.MINCHER A.DUGGAN C.ACTON

Originator Code

Engineering Designer **AECOM**

Checked

MOTT MACDONALD

Approved

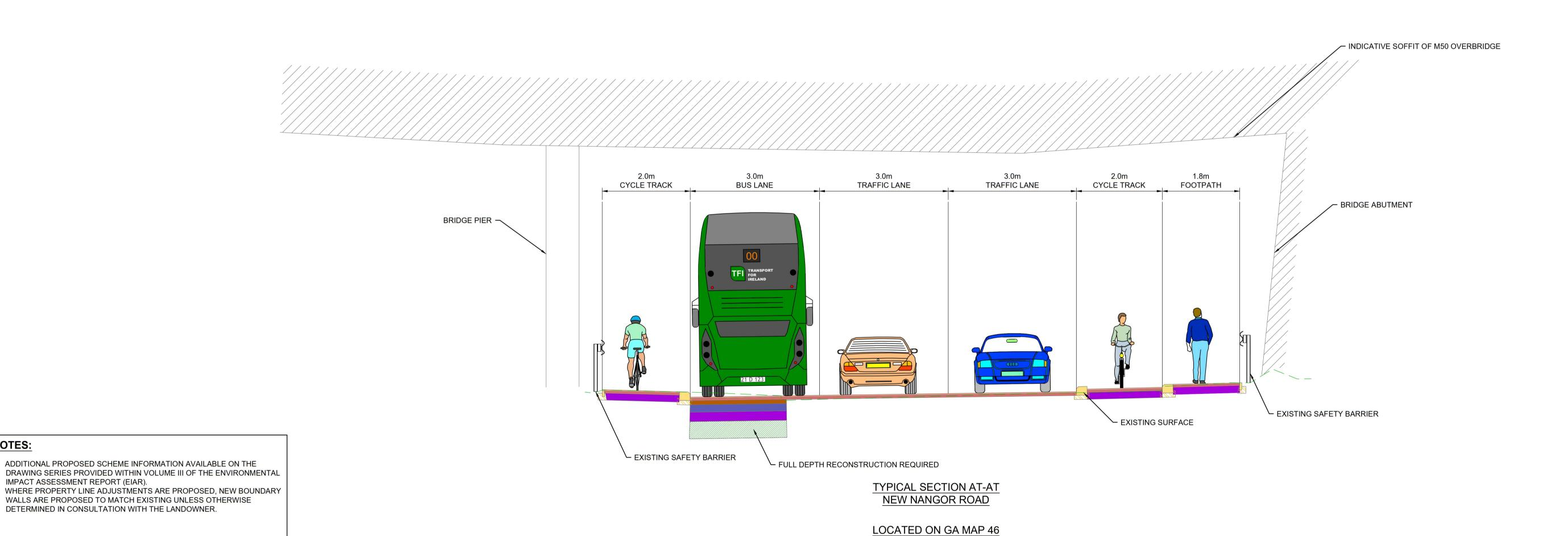
Drawing File Name

BUSCONNECTS DUBLIN CORE BUS CORRIDORS INFRASTRUCTURE WORKS

TALLAGHT/CLONDALKIN TO CITY CENTRE CORE BUS CORRIDOR SCHEME TYPICAL CROSS SECTIONS

Sheet Number Status

ACM DO NOT SCALE USE FIGURED DIMENSIONS ONLY



<u>Disclaimer</u>
a. © National Transport Authority (NTA) 2023. This drawing is confidential and the copyright in it is owned by NTA. This

drawing must not be either loaned, copied or otherwise

IMPACT ASSESSMENT REPORT (EIAR).

NOTES:

reproduced in whole or in part or used for any purpose without the prior permission of NTA. This drawing is to be used for the design element identified in the titlebox. Other information shown is to be considered indicative only. The drawing is to be read in conjunction with all other relevant design drawings. O.S. data used for plans are printed under © Ordnance Survey

Ireland Government of Ireland. All rights reserved. Licence Number 2023/OSi_NMA_180 National Transport Authority. All elevations are in metres and relate to OSi Geoid Model (OSGM15) Malin Head. All Co-ordinates are in Irish

GPS station. d. Information concerning the position of apparatus shown on this drawing is based on drawings supplied by the utility owners

are hereby expressly disclaimed.

and/or the utility works contractor, whilst every care has been taken in the preparation of this drawing, positions should be taken as approximate and are intended for general guidance only and no representation is made by the NTA as to the accuracy, completeness, sufficiency or otherwise of this drawing and the position of the apparatus. The information contained herein does not purport to be comprehensive or final as the apparatus is subject to being altered and/or superceded. Recipients should not rely on this information. Any liabilities

Transverse Mercator Grid (ITM) as defined by OSi active local e. The information contained herein has been provided by the NTA but does not purport to be comprehensive or final. Recipients should not rely on the information. Neither the NTA nor any of its directors, officers, employees, agents, stakeholders or advisers make any representation or warranty as to, or accept any liability or responsibility in relation to, the adequacy, accuracy, reasonableness or completeness of the information provided as part of this document or any matter on which the information is based (including but not limited to loss or damage arising as a result of reliance by recipients on the information or any part of it). Any liabilities are hereby expressly disclaimed.

Project Ireland 2040
Building Ireland's Future

	ISSUE FOR PHASE 4: PLANNING	CA	AD	EM	21/03/23	M01
Ú						
N						
Date						
21/03/2						
Project Cod						
BCIDA						

Rev Date Drn Chk'd App'd

DRAWING REF: BCIDA-ACM-GEO_GA-0809_XX_00-DR-CR-0046

Description

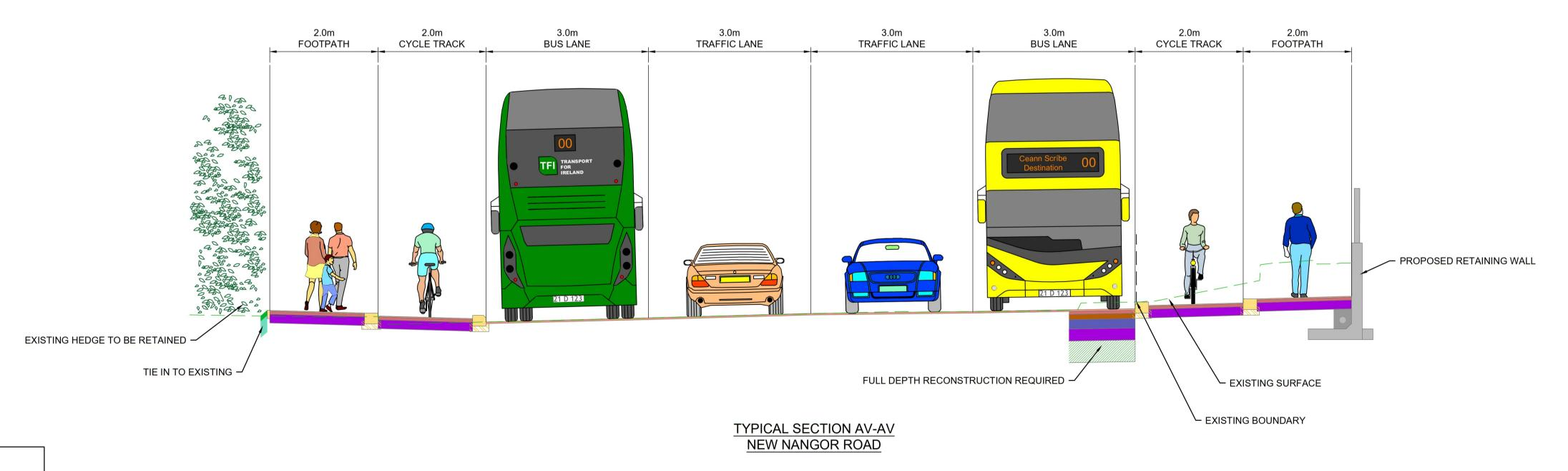
AECOM MOTT MACDONALD Údarás Náisiúnta Iompair National Transport Authority Scale _{1:50} @ A1 Drawn Checked Approved 1:100 @ A3 E.MINCHER C.ACTON A.DUGGAN Originator Code QMS Code

BUSCONNECTS DUBLIN CORE BUS CORRIDORS INFRASTRUCTURE WORKS TALLAGHT/CLONDALKIN TO CITY CENTRE CORE BUS CORRIDOR SCHEME TYPICAL CROSS SECTIONS Drawing File Name Sheet Number Status

BCIDA-ACM-GEO_CS-0809_XX_00-DR-CR-0023 | 23 of 28

TYPICAL SECTION AU-AU **NEW NANGOR ROAD**

LOCATED ON GA MAP 47 DRAWING REF: BCIDA-ACM-GEO GA-0809 XX 00-DR-CR-0047



NOTES:

ADDITIONAL PROPOSED SCHEME INFORMATION AVAILABLE ON THE DRAWING SERIES PROVIDED WITHIN VOLUME III OF THE ENVIRONMENTAL IMPACT ASSESSMENT REPORT (EIAR).

WHERE PROPERTY LINE ADJUSTMENTS ARE PROPOSED, NEW BOUNDARY WALLS ARE PROPOSED TO MATCH EXISTING UNLESS OTHERWISE DETERMINED IN CONSULTATION WITH THE LANDOWNER.

LOCATED ON GA MAP 48 DRAWING REF: BCIDA-ACM-GEO_GA-0809_XX_00-DR-CR-0048

<u>Disclaimer</u>
a. © National Transport Authority (NTA) 2023. This drawing is confidential and the copyright in it is owned by NTA. This drawing must not be either loaned, copied or otherwise reproduced in whole or in part or used for any purpose without the prior permission of NTA. This drawing is to be used for the design element identified in

the titlebox. Other information shown is to be considered indicative only. The drawing is to be read in conjunction with all other relevant design drawings. O.S. data used for plans are printed under © Ordnance Survey Ireland Government of Ireland. All rights reserved. Licence Number 2023/OSi_NMA_180 National Transport Authority. All elevations are in metres and relate to OSi Geoid Model (OSGM15) Malin Head. All Co-ordinates are in Irish

Transverse Mercator Grid (ITM) as defined by OSi active local e. The information contained herein has been provided by the GPS station. d. Information concerning the position of apparatus shown on this drawing is based on drawings supplied by the utility owners

Recipients should not rely on this information. Any liabilities

are hereby expressly disclaimed.

and/or the utility works contractor, whilst every care has been taken in the preparation of this drawing, positions should be taken as approximate and are intended for general guidance only and no representation is made by the NTA as to the accuracy, completeness, sufficiency or otherwise of this drawing and the position of the apparatus. The information contained herein does not purport to be comprehensive or final as the apparatus is subject to being altered and/or superceded.

NTA but does not purport to be comprehensive or final. Recipients should not rely on the information. Neither the NTA nor any of its directors, officers, employees, agents, stakeholders or advisers make any representation or warranty as to, or accept any liability or responsibility in relation to, the adequacy, accuracy, reasonableness or completeness of the information provided as part of this document or any matter on which the information is based (including but not limited to loss or damage arising as a result of reliance by recipients on the information or any part of it). Any liabilities are hereby expressly disclaimed.

Project
Ireland 2040
Building Ireland's
Future

Rev	Date	Drn	Chk'd	App'd	Description	Client
M01	21/03/23	EM	AD	CA	ISSUE FOR PHASE 4: PLANNING	N
						Údar a Nation
						Date 21/03/23
						Project Code BCIDA

Údarás Náisiúnta Iompair National Transport Authority Scale _{1:50} @ A1 Drawn

ACM

Originator Code

AECOM

Checked

A.DUGGAN

MOTT MACDONALD

Approved

C.ACTON

BUSCONNECTS DUBLIN CORE BUS CORRIDORS INFRASTRUCTURE WORKS

TALLAGHT/CLONDALKIN TO CITY CENTRE CORE BUS CORRIDOR SCHEME

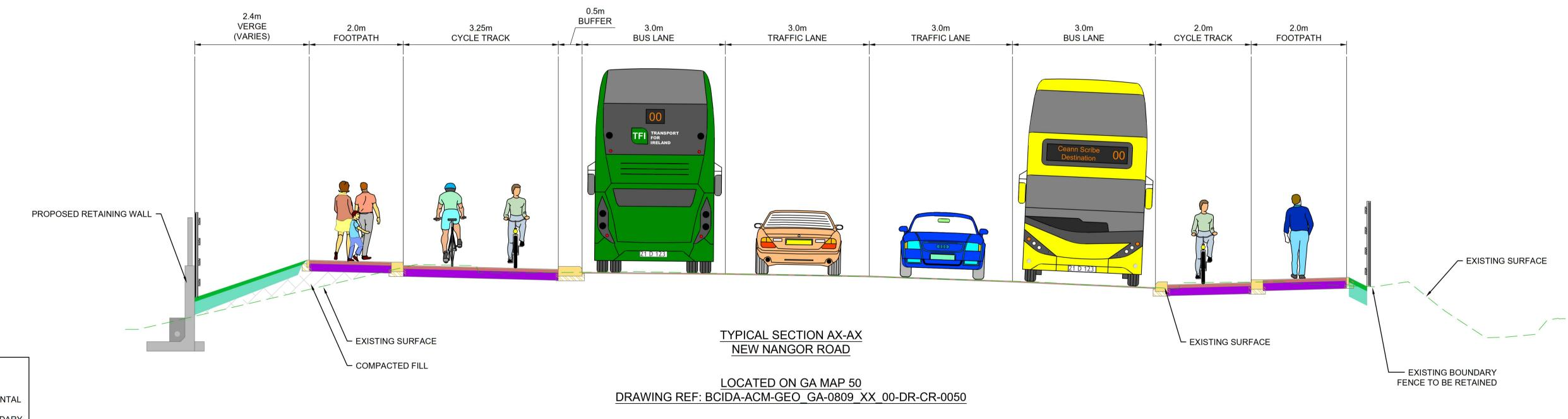
Drawing File Name Sheet Number Status BCIDA-ACM-GEO_CS-0809_XX_00-DR-CR-0024 | 24 of 28 |

TYPICAL CROSS SECTIONS

1:100 @ A3 E.MINCHER

QMS Code

LOCATED ON GA MAP 49 DRAWING REF: BCIDA-ACM-GEO_GA-0809_XX_00-DR-CR-0049



NOTES:

ADDITIONAL PROPOSED SCHEME INFORMATION AVAILABLE ON THE DRAWING SERIES PROVIDED WITHIN VOLUME III OF THE ENVIRONMENTAL IMPACT ASSESSMENT REPORT (EIAR).

WHERE PROPERTY LINE ADJUSTMENTS ARE PROPOSED, NEW BOUNDARY WALLS ARE PROPOSED TO MATCH EXISTING UNLESS OTHERWISE DETERMINED IN CONSULTATION WITH THE LANDOWNER.

<u>Disclaimer</u>
a. © National Transport Authority (NTA) 2023. This drawing is confidential and the copyright in it is owned by NTA. This drawing must not be either loaned, copied or otherwise reproduced in whole or in part or used for any purpose without the prior permission of NTA. This drawing is to be used for the design element identified in

the titlebox. Other information shown is to be considered indicative only. The drawing is to be read in conjunction with all other relevant design drawings. O.S. data used for plans are printed under © Ordnance Survey Ireland Government of Ireland. All rights reserved. Licence Number 2023/OSi_NMA_180 National Transport Authority. All elevations are in metres and relate to OSi Geoid Model

(OSGM15) Malin Head. All Co-ordinates are in Irish

GPS station. d. Information concerning the position of apparatus shown on this drawing is based on drawings supplied by the utility owners

are hereby expressly disclaimed.

and/or the utility works contractor, whilst every care has been taken in the preparation of this drawing, positions should be taken as approximate and are intended for general guidance only and no representation is made by the NTA as to the accuracy, completeness, sufficiency or otherwise of this drawing and the position of the apparatus. The information contained herein does not purport to be comprehensive or final as the apparatus is subject to being altered and/or superceded. expressly disclaimed. Recipients should not rely on this information. Any liabilities

Transverse Mercator Grid (ITM) as defined by OSi active local e. The information contained herein has been provided by the NTA but does not purport to be comprehensive or final. Recipients should not rely on the information. Neither the NTA nor any of its directors, officers, employees, agents, stakeholders or advisers make any representation or warranty as to, or accept any liability or responsibility in relation to, the adequacy, accuracy, reasonableness or completeness of the information provided as part of this document or any matter on which the information is based (including but not limited to loss or damage arising as a result of reliance by recipients on the information or any part of it). Any liabilities are hereby

Project
Ireland 2040
Building Ireland's
Future

Rev	Date	Drn	Chk'd	App'd	Description	Client
M01	21/03/23	EM	AD	CA	ISSUE FOR PHASE 4: PLANNING	N
						Údar Natio
						Date 21/03/23
						Project Code BCIDA

Údarás Náisiúnta Iompair National Transport Authority Scale _{1:50} @ A1 Drawn

Originator Code

AECOM

Checked

A.DUGGAN

MOTT MACDONALD

Approved

C.ACTON

Drawing File Name

BUSCONNECTS DUBLIN CORE BUS CORRIDORS INFRASTRUCTURE WORKS

BCIDA-ACM-GEO_CS-0809_XX_00-DR-CR-0025 | 25 of 28

TALLAGHT/CLONDALKIN TO CITY CENTRE CORE BUS CORRIDOR SCHEME TYPICAL CROSS SECTIONS

Sheet Number Status

ACM

QMS Code

1:100 @ A3 E.MINCHER

DRAWING REF: BCIDA-ACM-GEO_GA-0809_XX_00-DR-CR-0052

ADDITIONAL PROPOSED SCHEME INFORMATION AVAILABLE ON THE DRAWING SERIES PROVIDED WITHIN VOLUME III OF THE ENVIRONMENTAL IMPACT ASSESSMENT REPORT (EIAR).

WHERE PROPERTY LINE ADJUSTMENTS ARE PROPOSED, NEW BOUNDARY WALLS ARE PROPOSED TO MATCH EXISTING UNLESS OTHERWISE DETERMINED IN CONSULTATION WITH THE LANDOWNER.

LOCATED ON GA MAP 52 DRAWING REF: BCIDA-ACM-GEO_GA-0809_XX_00-DR-CR-0052

<u>Disclaimer</u>
a. © National Transport Authority (NTA) 2023. This drawing is confidential and the copyright in it is owned by NTA. This drawing must not be either loaned, copied or otherwise reproduced in whole or in part or used for any purpose without the prior permission of NTA. This drawing is to be used for the design element identified in

the titlebox. Other information shown is to be considered indicative only. The drawing is to be read in conjunction with all other relevant design drawings. O.S. data used for plans are printed under © Ordnance Survey Ireland Government of Ireland. All rights reserved. Licence Number 2023/OSi_NMA_180 National Transport Authority. All elevations are in metres and relate to OSi Geoid Model (OSGM15) Malin Head. All Co-ordinates are in Irish

GPS station. d. Information concerning the position of apparatus shown on this drawing is based on drawings supplied by the utility owners

Recipients should not rely on this information. Any liabilities

are hereby expressly disclaimed.

and/or the utility works contractor, whilst every care has been taken in the preparation of this drawing, positions should be taken as approximate and are intended for general guidance only and no representation is made by the NTA as to the accuracy, completeness, sufficiency or otherwise of this drawing and the position of the apparatus. The information contained herein does not purport to be comprehensive or final as the apparatus is subject to being altered and/or superceded.

Transverse Mercator Grid (ITM) as defined by OSi active local e. The information contained herein has been provided by the NTA but does not purport to be comprehensive or final. Recipients should not rely on the information. Neither the NTA nor any of its directors, officers, employees, agents, stakeholders or advisers make any representation or warranty as to, or accept any liability or responsibility in relation to, the adequacy, accuracy, reasonableness or completeness of the information provided as part of this document or any matter on which the information is based (including but not limited to loss or damage arising as a result of reliance by recipients on the information or any part of it). Any liabilities are hereby expressly disclaimed.

Project
Ireland 2040
Building Ireland's
Future

Client	Description		Chk'd	Drn	Date	Rev
	ISSUE FOR PHASE 4: PLANNING	CA	AD	EM	21/03/23	M01
Úd Nat						
Date 21/03/23						
Project Code BCIDA						

AECOM Údarás Náisiúnta Iompair National Transport Authority

QMS Code

MOTT MACDONALD Checked Approved

A.DUGGAN

C.ACTON

BUSCONNECTS DUBLIN CORE BUS CORRIDORS INFRASTRUCTURE WORKS

TALLAGHT/CLONDALKIN TO CITY CENTRE CORE BUS CORRIDOR SCHEME TYPICAL CROSS SECTIONS

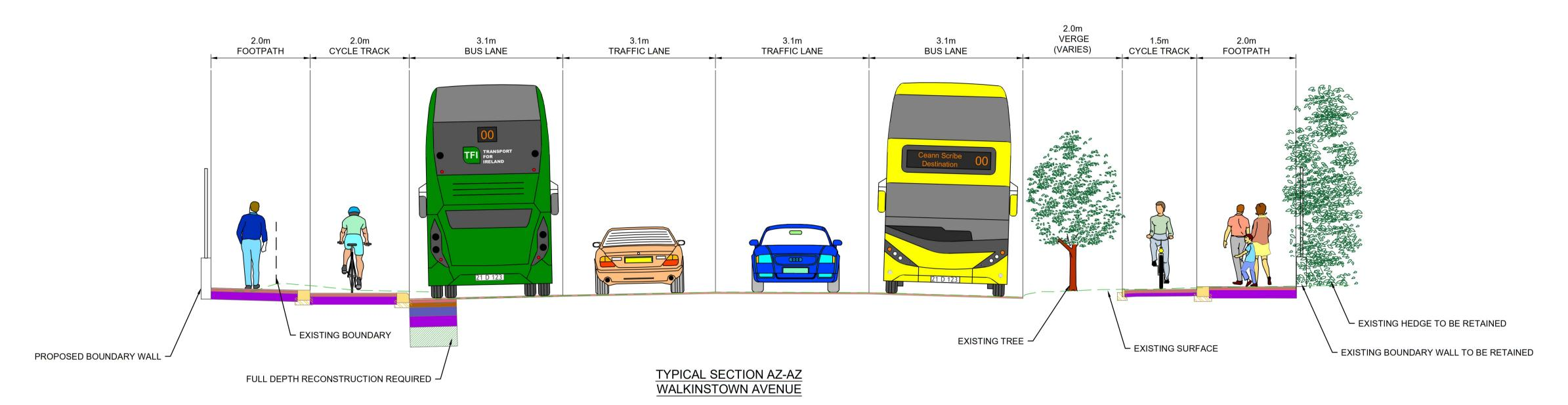
Drawing File Name Sheet Number Status BCIDA-ACM-GEO_CS-0809_XX_00-DR-CR-0026 26 of 28

1:100 @ A3 E.MINCHER

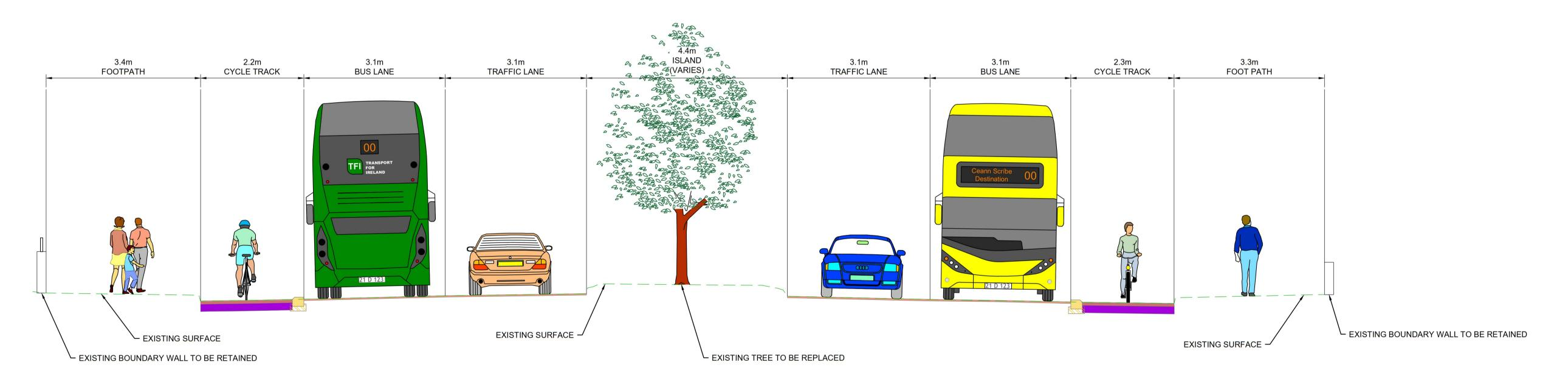
Scale _{1:50} @ A1 Drawn

Originator Code

ACM



LOCATED ON GA MAP 53 DRAWING REF: BCIDA-ACM-GEO_GA-0809_XX_00-DR-CR-0053



NOTES:

- ADDITIONAL PROPOSED SCHEME INFORMATION AVAILABLE ON THE DRAWING SERIES PROVIDED WITHIN VOLUME III OF THE ENVIRONMENTAL IMPACT ASSESSMENT REPORT (EIAR).
- WHERE PROPERTY LINE ADJUSTMENTS ARE PROPOSED, NEW BOUNDARY WALLS ARE PROPOSED TO MATCH EXISTING UNLESS OTHERWISE DETERMINED IN CONSULTATION WITH THE LANDOWNER.

TYPICAL SECTION BA-BA LONG MILE ROAD

LOCATED ON GA MAP 55 DRAWING REF: BCIDA-ACM-GEO GA-0809 XX 00-DR-CR-0055

- <u>Disclaimer</u>
 a. © National Transport Authority (NTA) 2023. This drawing is confidential and the copyright in it is owned by NTA. This drawing must not be either loaned, copied or otherwise reproduced in whole or in part or used for any purpose without the prior permission of NTA. This drawing is to be used for the design element identified in
- the titlebox. Other information shown is to be considered indicative only. The drawing is to be read in conjunction with all other relevant design drawings. O.S. data used for plans are printed under © Ordnance Survey Ireland Government of Ireland. All rights reserved. Licence Number 2023/OSi_NMA_180 National Transport Authority. All elevations are in metres and relate to OSi Geoid Model (OSGM15) Malin Head. All Co-ordinates are in Irish
- GPS station. d. Information concerning the position of apparatus shown on this drawing is based on drawings supplied by the utility owners and/or the utility works contractor, whilst every care has been taken in the preparation of this drawing, positions should be taken as approximate and are intended for general guidance

are hereby expressly disclaimed.

- only and no representation is made by the NTA as to the accuracy, completeness, sufficiency or otherwise of this drawing and the position of the apparatus. The information contained herein does not purport to be comprehensive or final as the apparatus is subject to being altered and/or superceded. Recipients should not rely on this information. Any liabilities
- Transverse Mercator Grid (ITM) as defined by OSi active local e. The information contained herein has been provided by the NTA but does not purport to be comprehensive or final. Recipients should not rely on the information. Neither the NTA nor any of its directors, officers, employees, agents, stakeholders or advisers make any representation or warranty as to, or accept any liability or responsibility in relation to, the adequacy, accuracy, reasonableness or completeness of the information provided as part of this document or any matter on which the information is based (including but not limited to loss or damage arising as a result of reliance by recipients on the information or any part of it). Any liabilities are hereby expressly disclaimed.

Client	Description	App'd	Chk'd	Drn	Date	Rev
N	ISSUE FOR PHASE 4: PLANNING	CA	AD	EM	21/03/23	M01
Úda Nat						
Date 21/03/23						
Project Code BCIDA						

AECOM Údarás Náisiúnta Iompair National Transport Authority

QMS Code

Checked

A.DUGGAN

Approved

C.ACTON

MOTT MACDONALD

BUSCONNECTS DUBLIN CORE BUS CORRIDORS INFRASTRUCTURE WORKS

TALLAGHT/CLONDALKIN TO CITY CENTRE CORE BUS CORRIDOR SCHEME TYPICAL CROSS SECTIONS

Drawing File Name Sheet Number Status BCIDA-ACM-GEO_CS-0809_XX_00-DR-CR-0027 27 of 28

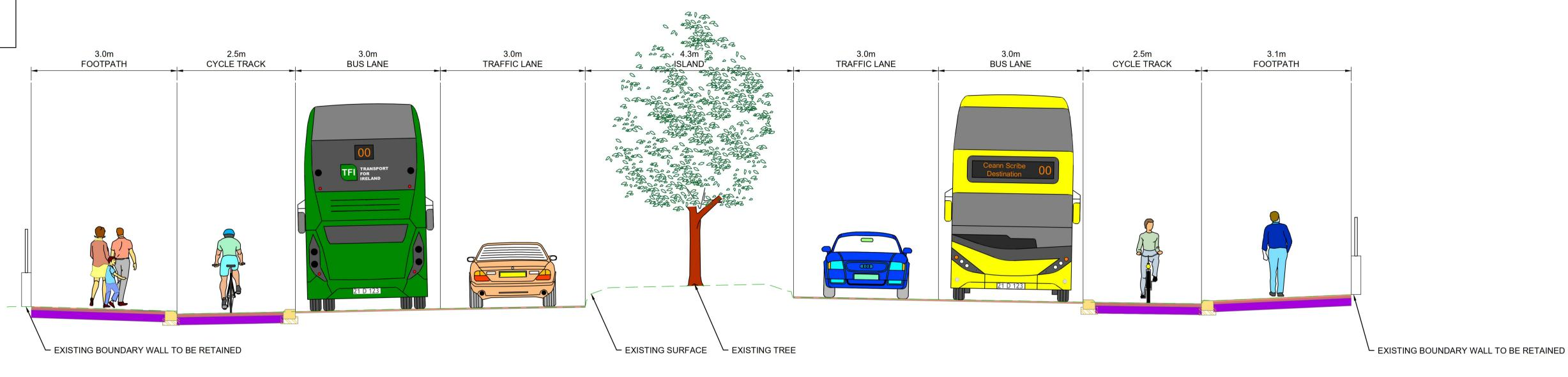
1:100 @ A3 E.MINCHER

Scale _{1:50} @ A1 Drawn

Originator Code

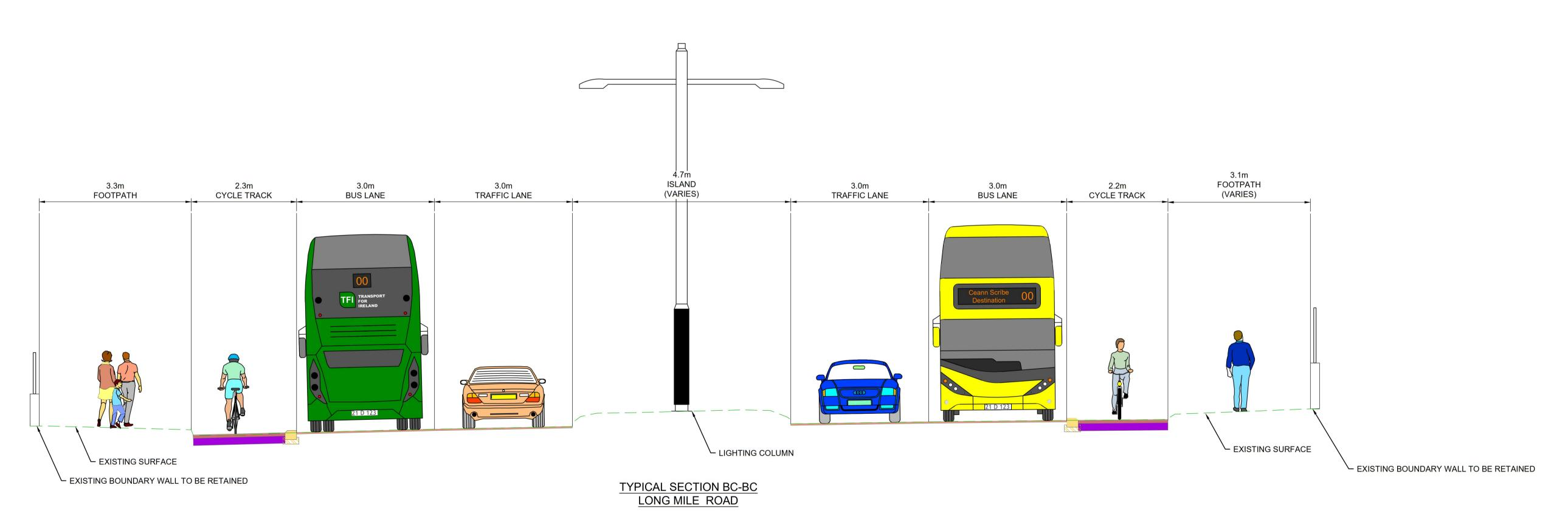
ACM

WHERE PROPERTY LINE ADJUSTMENTS ARE PROPOSED, NEW BOUNDARY WALLS ARE PROPOSED TO MATCH EXISTING UNLESS OTHERWISE DETERMINED IN CONSULTATION WITH THE LANDOWNER.



TYPICAL SECTION BB-BB LONG MILE ROAD

LOCATED ON GA MAP 55 DRAWING REF: BCIDA-ACM-GEO_GA-0809_XX_00-DR-CR-0055



LOCATED ON GA MAP 56 DRAWING REF: BCIDA-ACM-GEO GA-0809 XX 00-DR-CR-0056

<u>Disclaimer</u>
a. © National Transport Authority (NTA) 2023. This drawing is confidential and the copyright in it is owned by NTA. This drawing must not be either loaned, copied or otherwise reproduced in whole or in part or used for any purpose without the prior permission of NTA. This drawing is to be used for the design element identified in the titlebox. Other information shown is to be considered indicative only. The drawing is to be read in conjunction with all other relevant design drawings.

GPS station. d. Information concerning the position of apparatus shown on this drawing is based on drawings supplied by the utility owners and/or the utility works contractor, whilst every care has been taken in the preparation of this drawing, positions should be taken as approximate and are intended for general guidance only and no representation is made by the NTA as to the accuracy, completeness, sufficiency or otherwise of this O.S. data used for plans are printed under © Ordnance Survey drawing and the position of the apparatus. The information contained herein does not purport to be comprehensive or final Ireland Government of Ireland. All rights reserved. Licence Number 2023/OSi_NMA_180 National Transport Authority. All as the apparatus is subject to being altered and/or superceded. elevations are in metres and relate to OSi Geoid Model (OSGM15) Malin Head. All Co-ordinates are in Irish Recipients should not rely on this information. Any liabilities

are hereby expressly disclaimed.

Transverse Mercator Grid (ITM) as defined by OSi active local e. The information contained herein has been provided by the NTA but does not purport to be comprehensive or final. Recipients should not rely on the information. Neither the NTA nor any of its directors, officers, employees, agents, stakeholders or advisers make any representation or warranty as to, or accept any liability or responsibility in relation to, the adequacy, accuracy, reasonableness or completeness of the information provided as part of this document or any matter on which the information is based (including but not limited to loss or damage arising as a result of reliance by recipients on the information or any part of it). Any liabilities are hereby expressly disclaimed.

Project Ireland 2040
Building Ireland's Future

Client	Description	App'd	Chk'd	Drn	Date	Rev
	ISSUE FOR PHASE 4: PLANNING	CA	AD	EM	21/03/23	M01
Úd Na						
Date 21/03/23						
Project Code BCIDA						

		Engineering D	esigner		
siúnta lompa nsport Authorit		A=C	MC	MO MA	TT CDON
 Scale 1:50	@ A1	Drawn	Checked		Approv

A.DUGGAN

NALD Approved

BUSCONNECTS DUBLIN CORE BUS CORRIDORS INFRASTRUCTURE WORKS

TALLAGHT/CLONDALKIN TO CITY CENTRE CORE BUS CORRIDOR SCHEME

TYPICAL CROSS SECTIONS C.ACTON Drawing File Name Sheet Number Status

Originator Code

ACM

1:100 @ A3 E.MINCHER

QMS Code