Chapter 16 Architectural Heritage

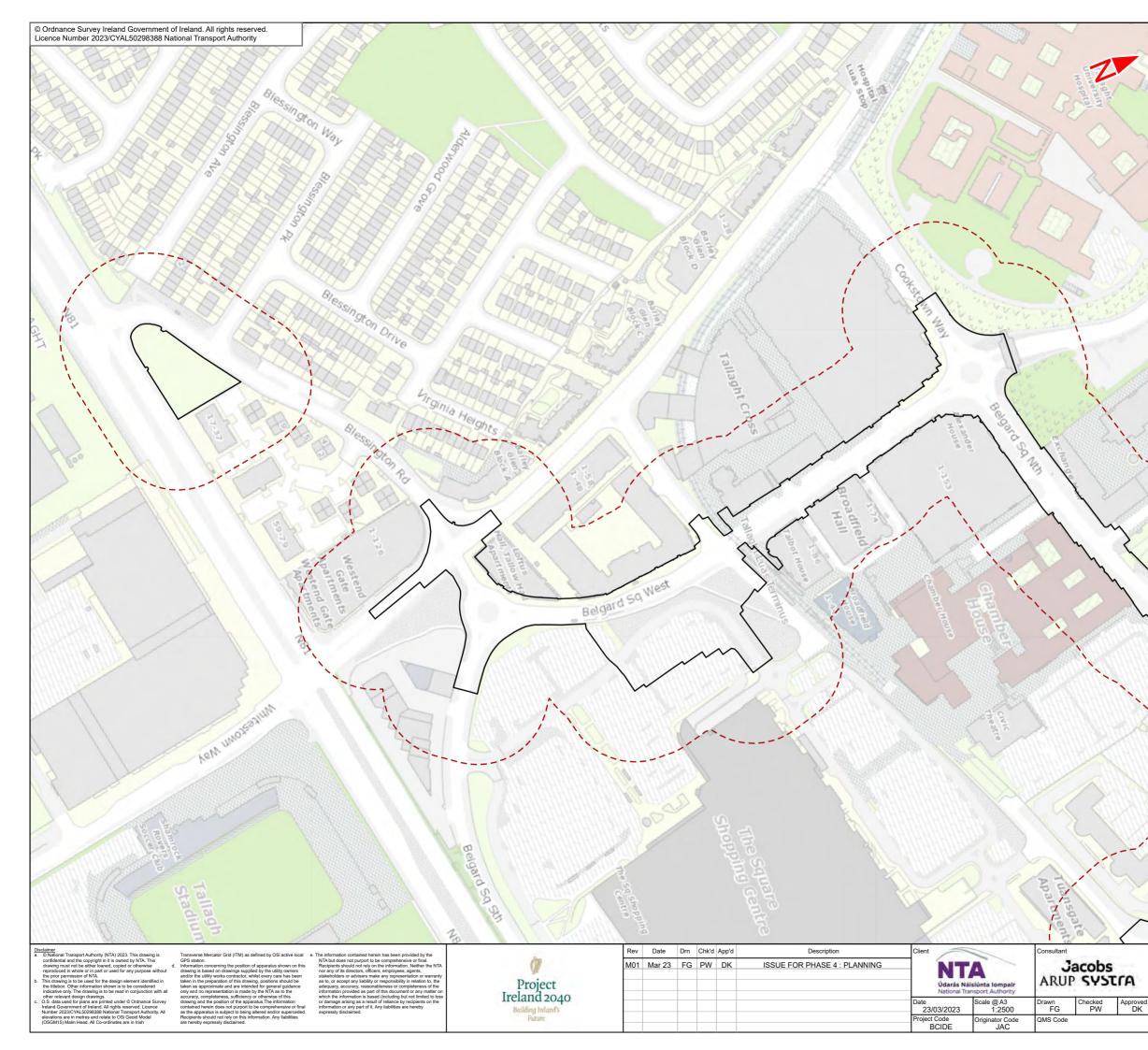




16.1 Architectural Heritage







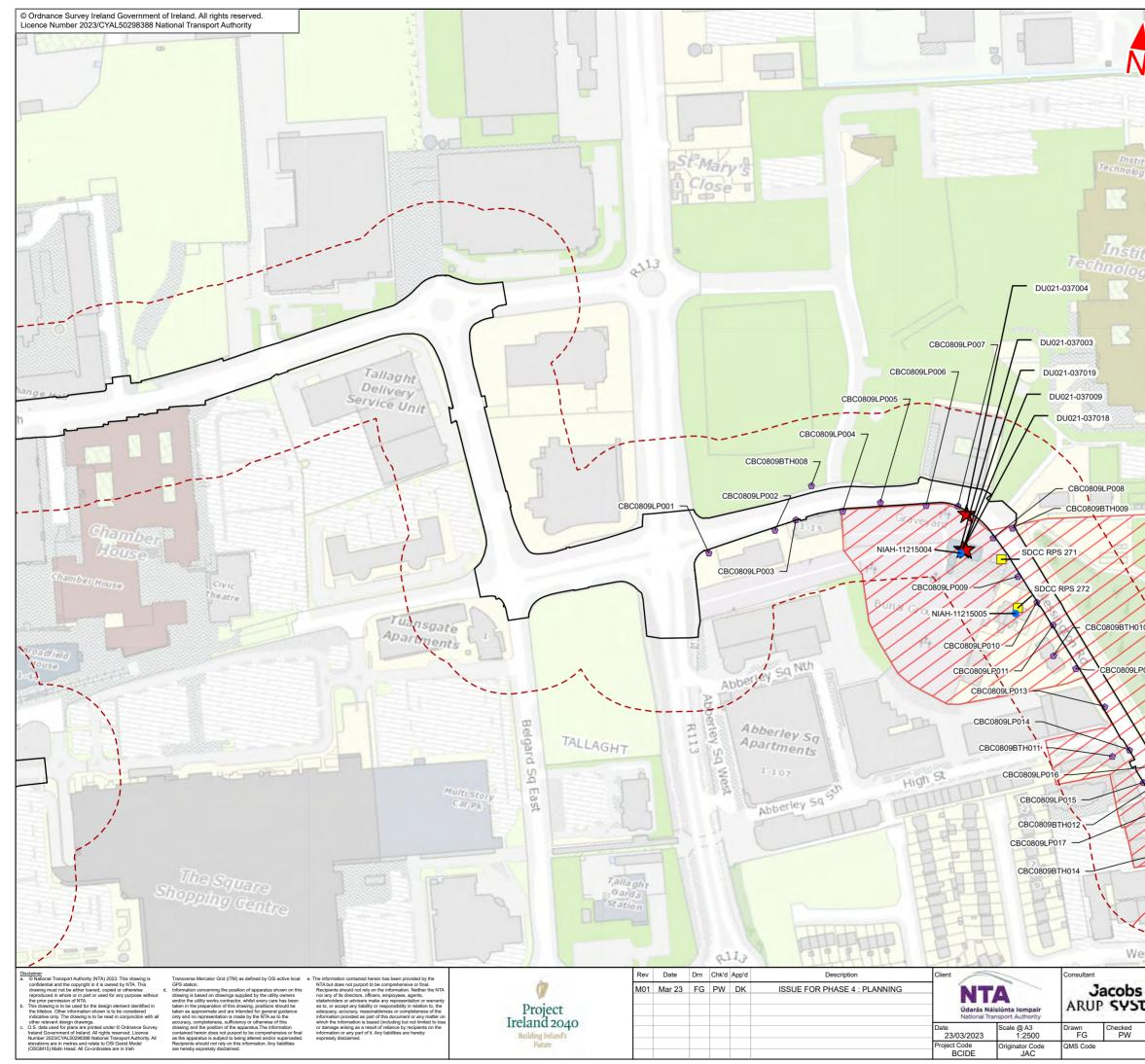
1 r		Chap eliz	Isla	ndbridge	Dubli
191	wn	Ballyfermot	Kilr	Dounin	T
~~	Fix 8		A	H	Ha olds Cross Rathgar
/	N7	A	mount	Kimmage	
1	sw ood	inamanan	ON	Rati empleogue 1 Tallaght	nfarnham W
6.23	Z	Firt	I X	Ballybo	oden ndstown
A State	Legend : Tallag Scher	ht / Clondalkin to (City Centre Co	re Bus Corridor	-
All All		Study Area			
XX					
Search -					
2					
~~~~~~~~~~~~~~~~~~~~~~~~~~~~~~~~~~~~~~~					
1					
1	This drawing is no and project as de under a Creative 0	ot to be used in wh fined on this drawi Commons Attributi 25 50	ng. Contains Ir on 4.0 Interna	other than for the ish Public Sector tional (CC BY 4.0 100 12	Data licensed )) licence

BAR SCALE

Programme Title
BUSCONNECTS DUBLIN
CORE BUS CORRIDORS INFRASTRUCTURE WORKS

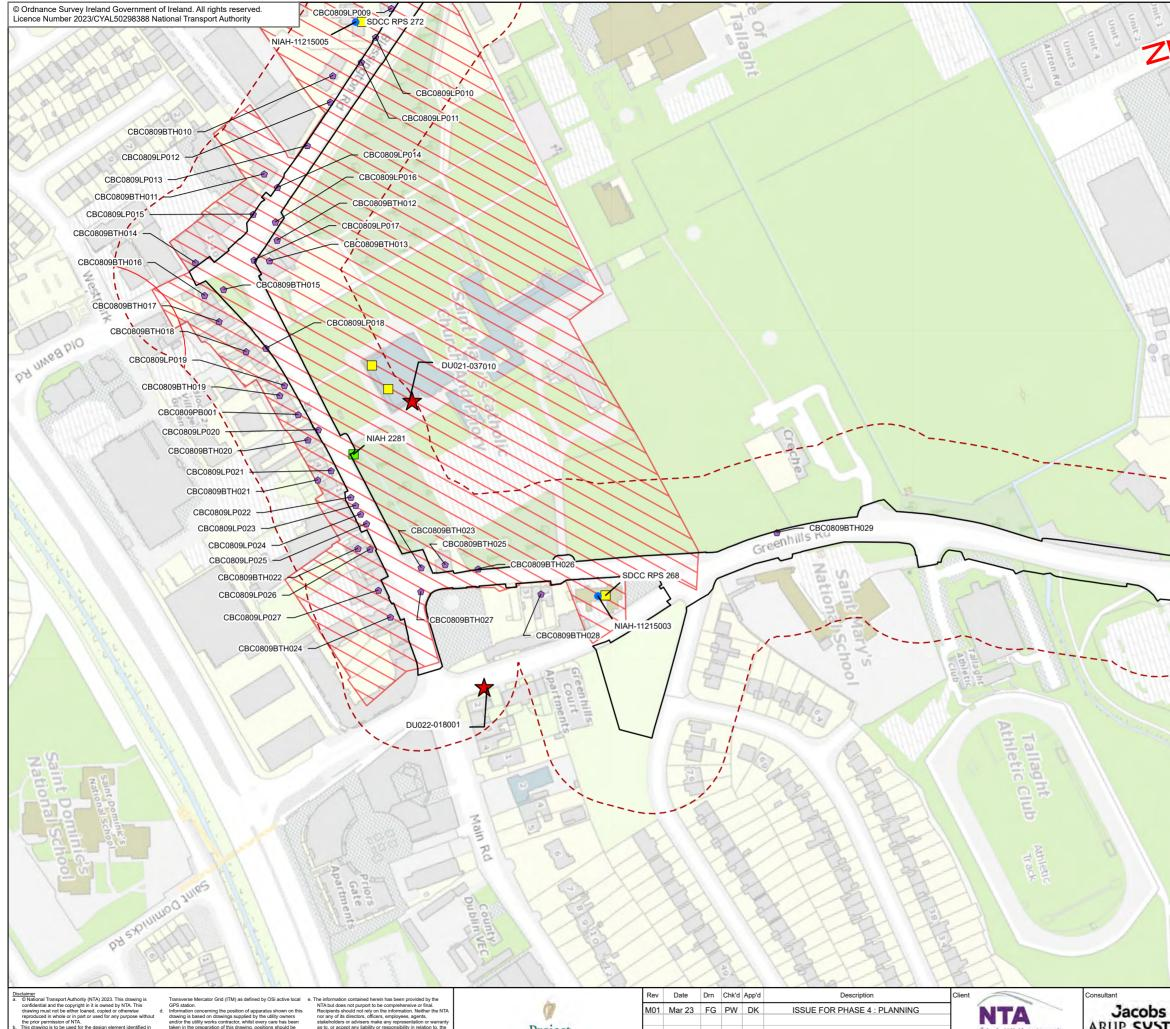
Drawing Title
Tallaght/Clondalkin to City Centre Core Bus Corridor Scheme
Figure 16.1
Architectural Heritage

Drawing File Name	Sheet Number	Status	Rev
BCIDE-JAC-ENV_AH-0809_XX_00-DR-GG-0001	1 of 27	A	M01



ute of y Tallaght	Chapelized Standbridge Duble Ballyterm ot Kilm ainh am Handbridge Inchicor e Duble dalkin Inchicor e Duble dalkin Rathgar Rathgar Rathfamham Rathfamham R Templeogue Has Tallaght Ballyboden Edmonds town B
	Tallaght / Clondalkin to City Centre Core Bus Corridor Scheme         50m Study Area         Architectural Heritage Sites         RMP/SMR Sites         RMP/SMR Zone of Archaeological Potential         National Inventory of Architectural Heritage (NIAH)         Record of Protected Structures         Architectural Conservation Areas
stpark	This drawing is not to be used in whole or in part other than for the intended purpose and project as defined on this drawing. Contains Irish Public Sector Data licensed under a Creative Commons Attribution 4.0 International (CC BY 4.0) licence 0 25 50 75 100 125 m BAR SCALE
	Programme Title BUSCONNECTS DUBLIN CORE BUS CORRIDORS INFRASTRUCTURE WORKS
A	Drawing Title Tallaght/Clondalkin to City Centre Core Bus Corridor Scheme
Approved	Figure 16.1 Architectural Heritage
Approved DK	Architectural Heritage

Drawing File Name	Sheet Number	Status	Rev
BCIDE-JAC-ENV_AH-0809_XX_00-DR-GG-0002	2 of 27	A	M01



Project Ireland 2040

Building Ireland's Future

© National transport Autionaly (NTA) 2023. This drawing is	
confidential and the copyright in it is owned by NTA. This	
drawing must not be either loaned, copied or otherwise	d.
reproduced in whole or in part or used for any purpose without	
the prior permission of NTA.	
This drawing is to be used for the design element identified in	
the titlebox. Other information shown is to be considered	
indicative only. The drawing is to be read in conjunction with all	
other relevant design drawings.	
O.S. data used for plans are printed under © Ordnance Survey	
Ireland Government of Ireland. All rights reserved. Licence	
Number 2023/CYAL50298388 National Transport Authority. All	
elevations are in metres and relate to OSi Geoid Model	
(OSGM15) Malin Head. All Co-ordinates are in Irish	

Information concerning the position of apparatus shown on this drawing is based on drawings supplied by the utility owners and/or the utility works contractor, while every care has been taken as approximate and are intended for general guidance taken as approximate and are intended for general guidance accuracy, completeness, sufficiency or otherwise of this drawing and the position of the apparatus. The information contained herein lose not purport to be comprehensive or final as the apparatus is subject to being altered and/or superceded. Recipients should not rely or this information and the sublities

The information contained herein has been provided by the NTA but does not purport to be comprehensive or final. Recipients should not rely on the information. Neither the NTA stakeholders or advisers make any representation or warrandy as to, or acoget any liability or recombinity in relation to, the adequacy, accuracy, reasonableness or completeness of the adequacy, accuracy, reasonableness or completeness of the which the information is based (notuding but not limited to loss or damage arising as a result of relations by recipients on the information or any part of it. Any liabilities are hereby expressly disclaimed.

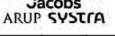
Chapeliz	zod Islan dbridge
Ballyfermot	Kilmainham
wn	Inchicor e Dol him him
	ebell Haolds
ndalkin	Rathga
N7 Gree	
P	Kimmage
	Rathfarnham
Kilnamanavh	Templeogue
AT	NS1 Tallaght
LYA N8	Ballyboden house Knocklyon
Fir	Edmondstown

	Tallaght / Clondalkin to City Centre Core Bus Corridor Scheme
22	50m Study Area
	Architectural Heritage Sites
$\star$	RMP/SMR Sites
	RMP/SMR Zone of Archaeological Potential
•	National Inventory of Architectural Heritage (NIAH)
	NIAH Garden Survey - Designed Landscape
	Record of Protected Structures
	Architectural Conservation Areas

This drawing is not to be used in whole or in part other than for the intended purpose
and project as defined on this drawing. Contains Irish Public Sector Data licensed
under a Creative Commons Attribution 4.0 International (CC BY 4.0) licence

0	25	50	75	100	125 m	
BAR SCALE						

## Programme Title BUSCONNECTS DUBLIN CORE BUS CORRIDORS INFRASTRUCTURE WORKS



Approved DK

Údarás Nálslúnta Iompair National Transport Authority

ate 23/03/2023

ect Code BCIDE Scale @ A3 1:2500

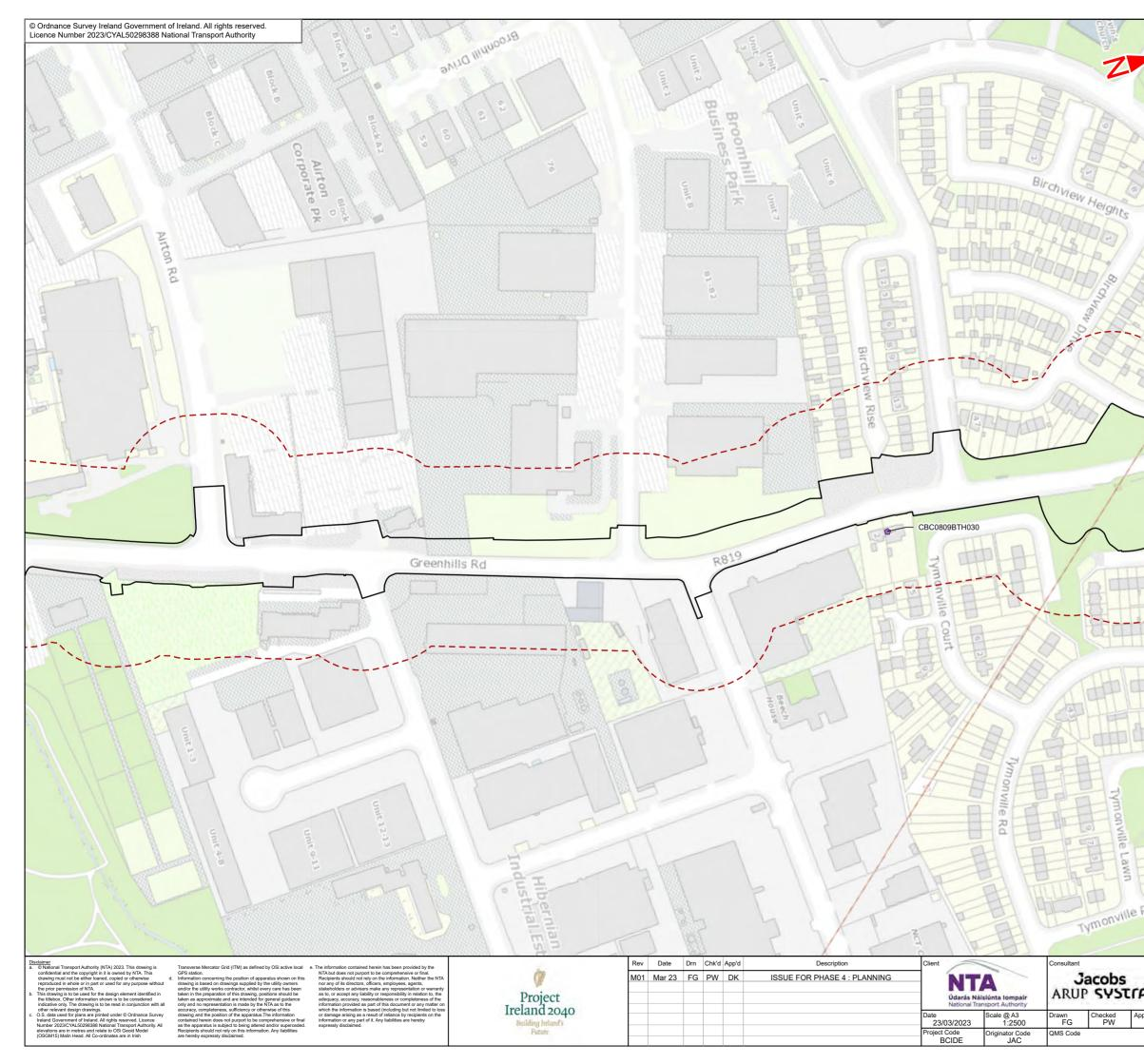
Driginator Code JAC Drawn FG

QMS Code

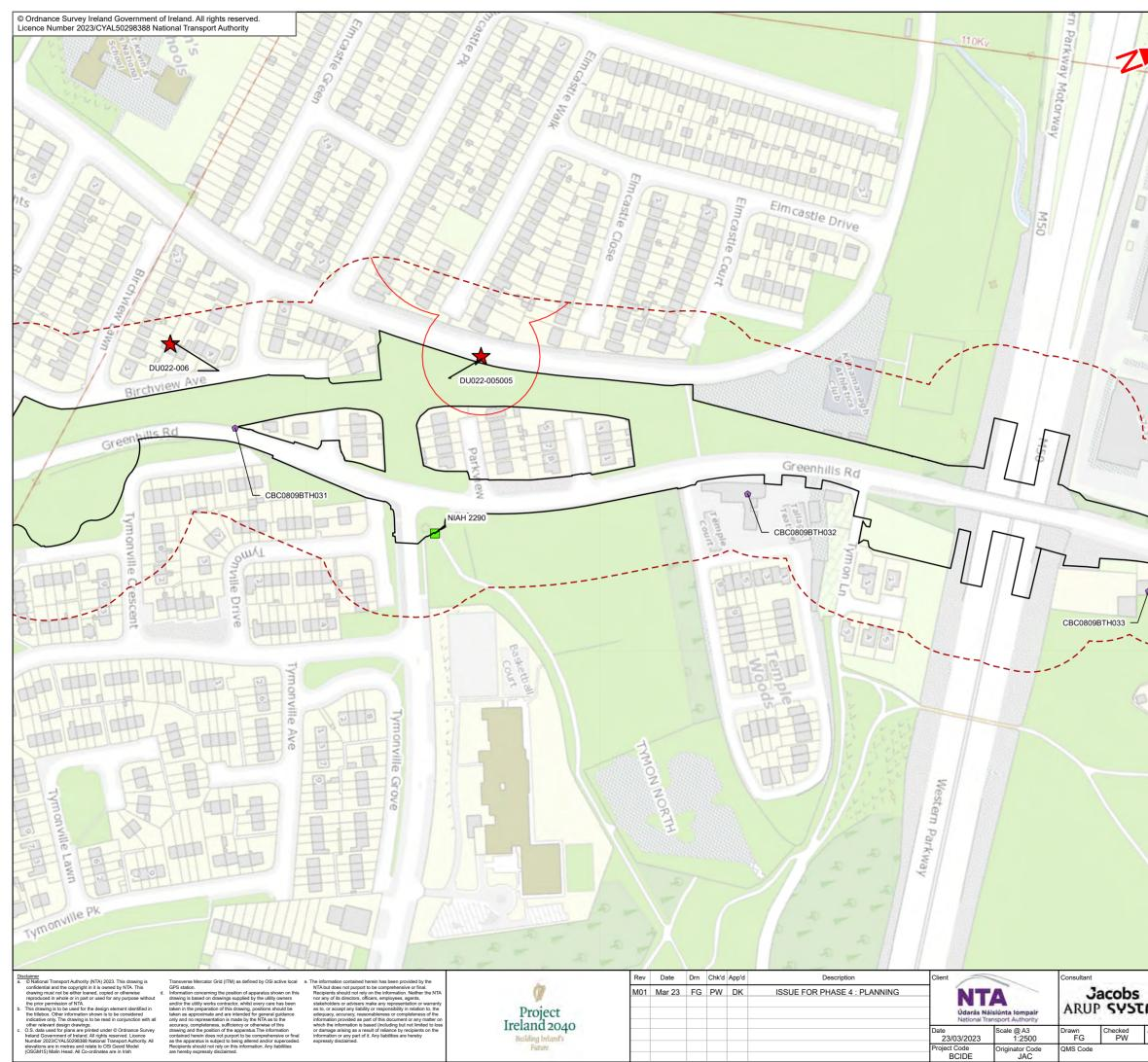
Checked PW

Drawing Title
Tallaght/Clondalkin to City Centre Core Bus Corridor Scheme
Figure 16.1
Architectural Heritage

		Drawing File Name BCIDE-JAC-ENV_AH-0809_XX_00-DR-GG-0003	Sheet Number 3 of 27	Status A	Rev M01
--	--	-------------------------------------------------------------	-------------------------	-------------	------------



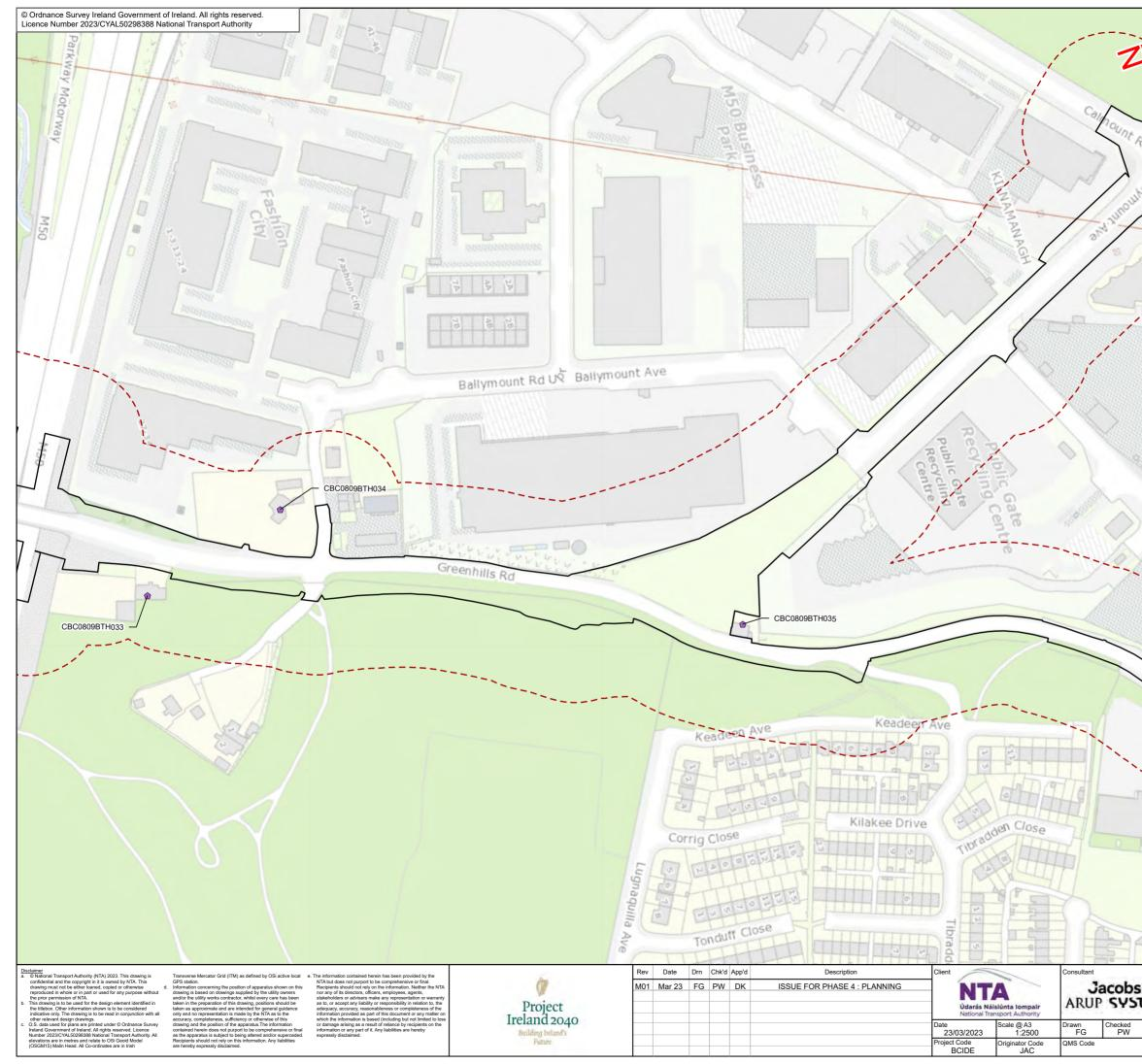
A PHAT AND	Chapelized       Islandbridge         Ballyternot       Kinnamhan         Inchicere       Damathan         Adkin       Tenpleogue         Martin       Ballyternot         Kinnamhan       Tenpleogue         Martin       Ballyternot         Kinnamhan       Tenpleogue         Martin       Ballytoden         Ballytoden       Ballytoden	, w
Pk	This drawing is not to be used in whole or in part other than for the intended pur and project as defined on this drawing. Contains Irish Public Sector Data license under a Creative Commons Attribution 4.0 International (CC BY 4.0) licence 0 25 50 75 100 125 m BAR SCALE Programme Title BUSCONNECTS DUBLIN CORE BUS CORRIDORS INFRASTRUCTURE WORKS	pose ed
Approved DK	Drawing Title Tallaght/Clondalkin to City Centre Core Bus Corridor Scheme Figure 16.1 Architectural Heritage	
DI	Drawing File Name         Sheet Number         Status         Re           BCIDE-JAC-ENV_AH-0809_XX_00-DR-GG-0004         4 of 27         A         Re	v M01



En veret a fire	Chap elizod Dubi Ballyferm ot Kilm ainh am Inchicor e Domini Unin Fix & Perfected of Time Haloids Cross Rathgar Vertex Halo Kilman nach Fir house Knockly on Edmonds town Ballyb oden Knockly on Edmonds town
	Tallaght / Clondalkin to City Centre Core Bus Corridor Scheme
190508655	Scheme 50m Study Area
Storessore	Architectural Heritage Sites
- oud	RMP/SMR Sites
	RMP/SMR Zone of Archaeological Potential
2	NIAH Garden Survey - Designed Landscape
m-	
<b>P</b>	
-	
2	
1	
-	
	This drawing is not to be used in whole or in part other than for the intended purpose
	and project as defined on this drawing. Contains Irish Public Sector Data licensed under a Creative Commons Attribution 4.0 International (CC BY 4.0) licence
	0 25 50 75 100 125 m
	BAR SCALE
	Programme Title BUSCONNECTS DUBLIN
re l	CORE BUS CORRIDORS INFRASTRUCTURE WORKS Drawing Title Tell-schildlandelikie to City Constant Core Rise Consider Scheme
Approved	Tallaght/Clondalkin to City Centre Core Bus Corridor Scheme Figure 16.1 Architectural Heritage
DK	

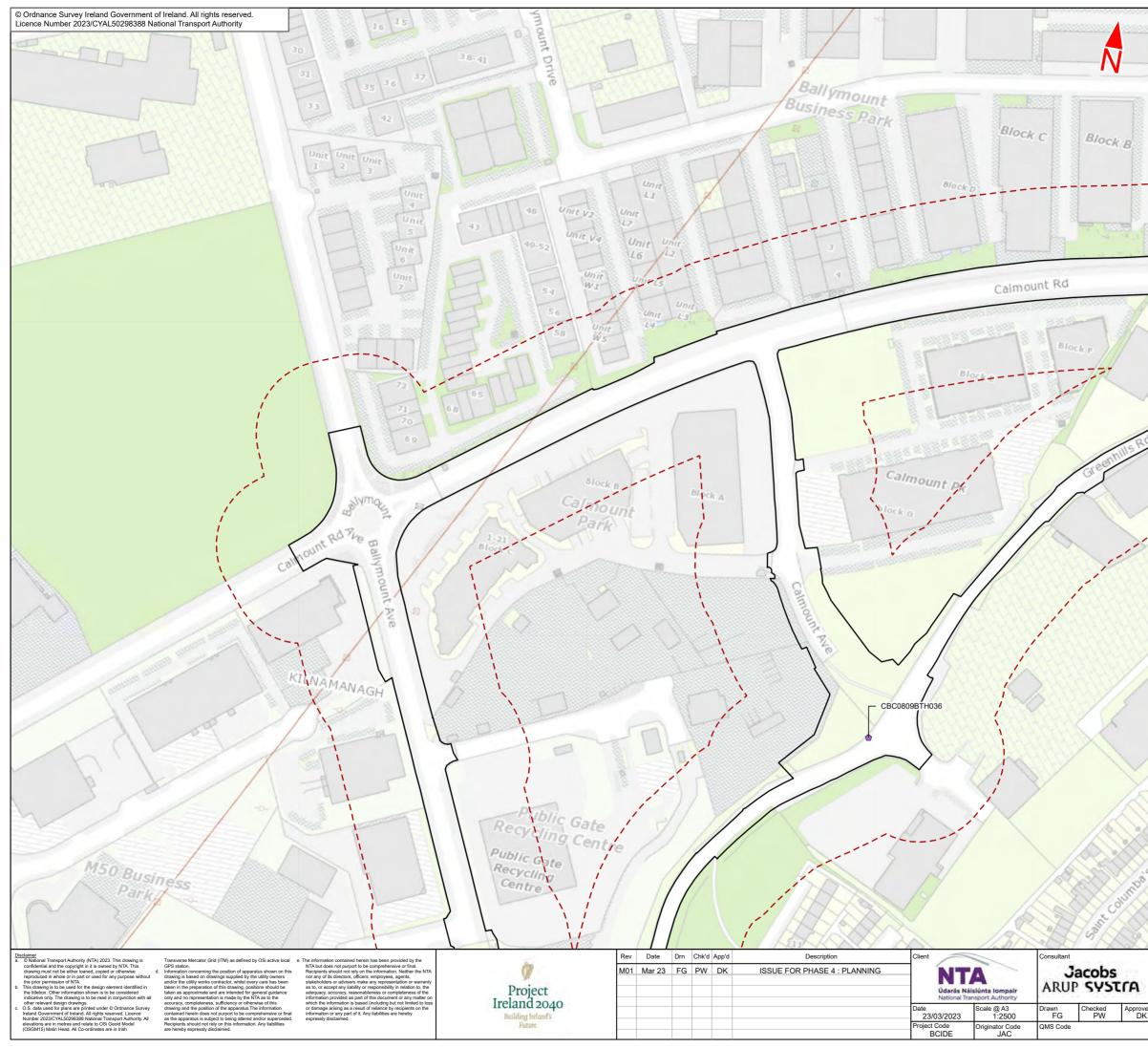
 Drawing File Name
 Sheet Number
 Status
 Rev

 BCIDE-JAC-ENV_AH-0809_XX_00-DR-GG-0005
 5 of 27
 A
 M01



Port Ball	Chapelizod Dubli Ballyferm ot Kilm ainh am Inchicor e Dolphin wirn Fixer e Breebell Tinnin Haolds ndalkin render in the Ballyford No Kilmannah Kimmage Kilmannah Kimmage Kilmannah Ballyforden Firhouse Knocklyon Edmondstown B
1-	Legend :
- 6-	Tallaght / Clondalkin to City Centre Core Bus Corridor Scheme
	50m Study Area
	Architectural Heritage Sites
K	
$\mathbb{C}$	
5	
×.	
i	
1	
	This drawing is not to be used in whole or in part other than for the intended purpose
	and project as defined on this drawing. Contains Irish Public Sector Data licensed under a Creative Commons Attribution 4.0 International (CC BY 4.0) licence
	0 25 50 75 100 125 m
1111	BAR SCALE
	Programme Title BUSCONNECTS DUBLIN CORE BUS CORRIDORS INFRASTRUCTURE WORKS
AT	Drawing Title Tallaght/Clondalkin to City Centre Core Bus Corridor Scheme
Approved	Figure 16.1 Architectural Heritage
DK	Drawing File Name Sheet Number Status Rev

Drawing File Name	Sheet Number	Status	Rev
BCIDE-JAC-ENV_AH-0809_XX_00-DR-GG-0006	6 of 27	A	M01



	Chapelizod Dubli Ballyferm ot Kilm ainh am Inchicor e Dominikurn Fix steel mebell man Haolds rodalkin Vyenn Wan Rathgar
	N7 Freehing Kimmage w ood Kilnamanah Templeogue N81 Tallaght Firhouse Knocklyon Edmondstown B
5	Legend : Tallaght / Clondalkin to City Centre Core Bus Corridor Scheme 50m Study Area Architectural Heritage Sites

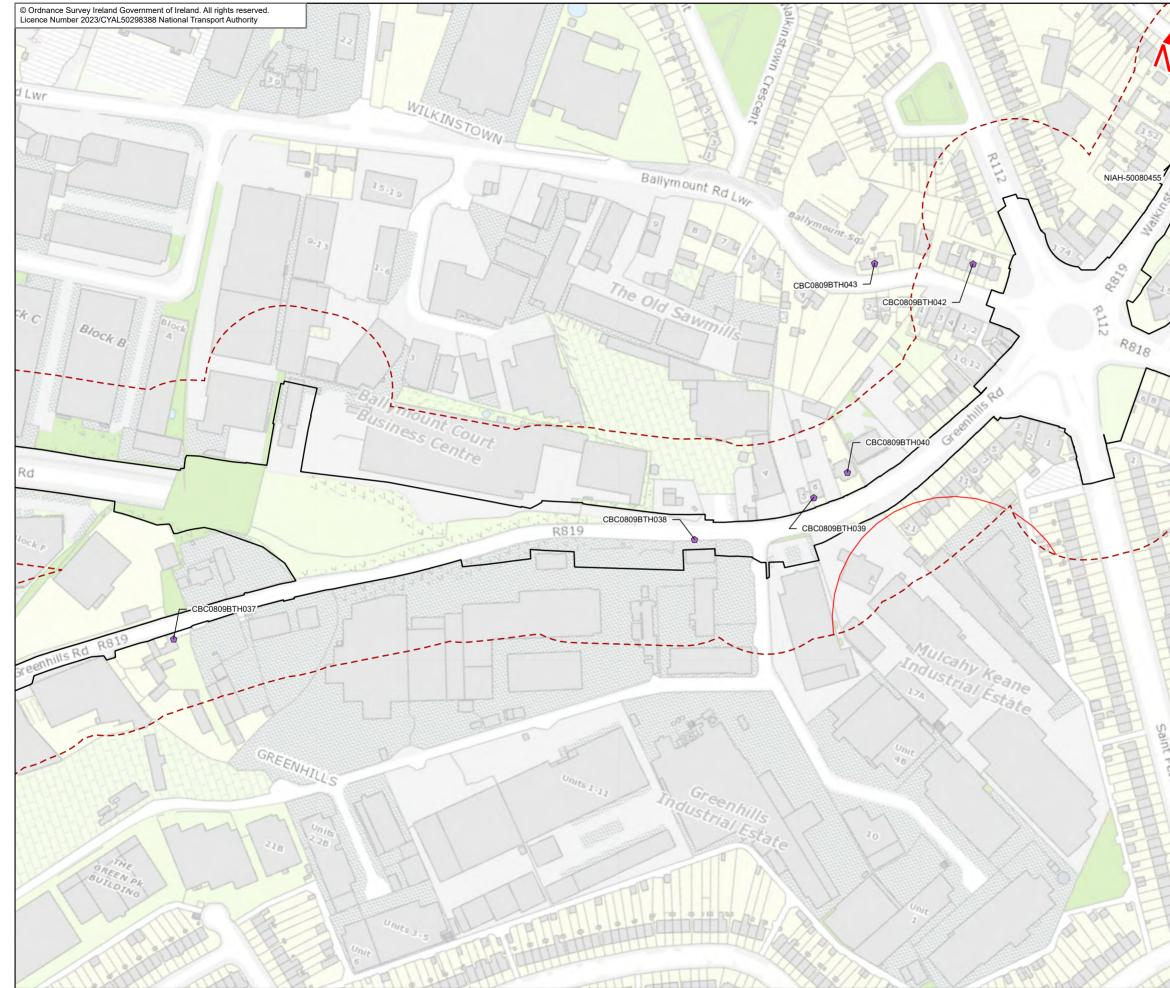
This drawing is not to be used in whole or in part other than for the intended purpose and project as defined on this drawing. Contains Irish Public Sector Data licensed under a Creative Commons Attribution 4.0 International (CC BY 4.0) licence

0	25	50	75	100	125 m			
BAR SCALE								

## Programme Title Title BUSCONNECTS DUBLIN CORE BUS CORRIDORS INFRASTRUCTURE WORKS



	CORE DUS CORRIDORS INFRAS	RUCTURE	WURNS			
	Drawing Title					
	Tallaght/Clondalkin to City Centre Core Figure 16.1	Bus Corridoi	Scheme			
ved K	Architectural Herita	ige				
	Drawing File Name BCIDE-JAC-ENV_AH-0809_XX_00-DR-GG-0007	Sheet Number 7 of 27	Status A	Rev M01		



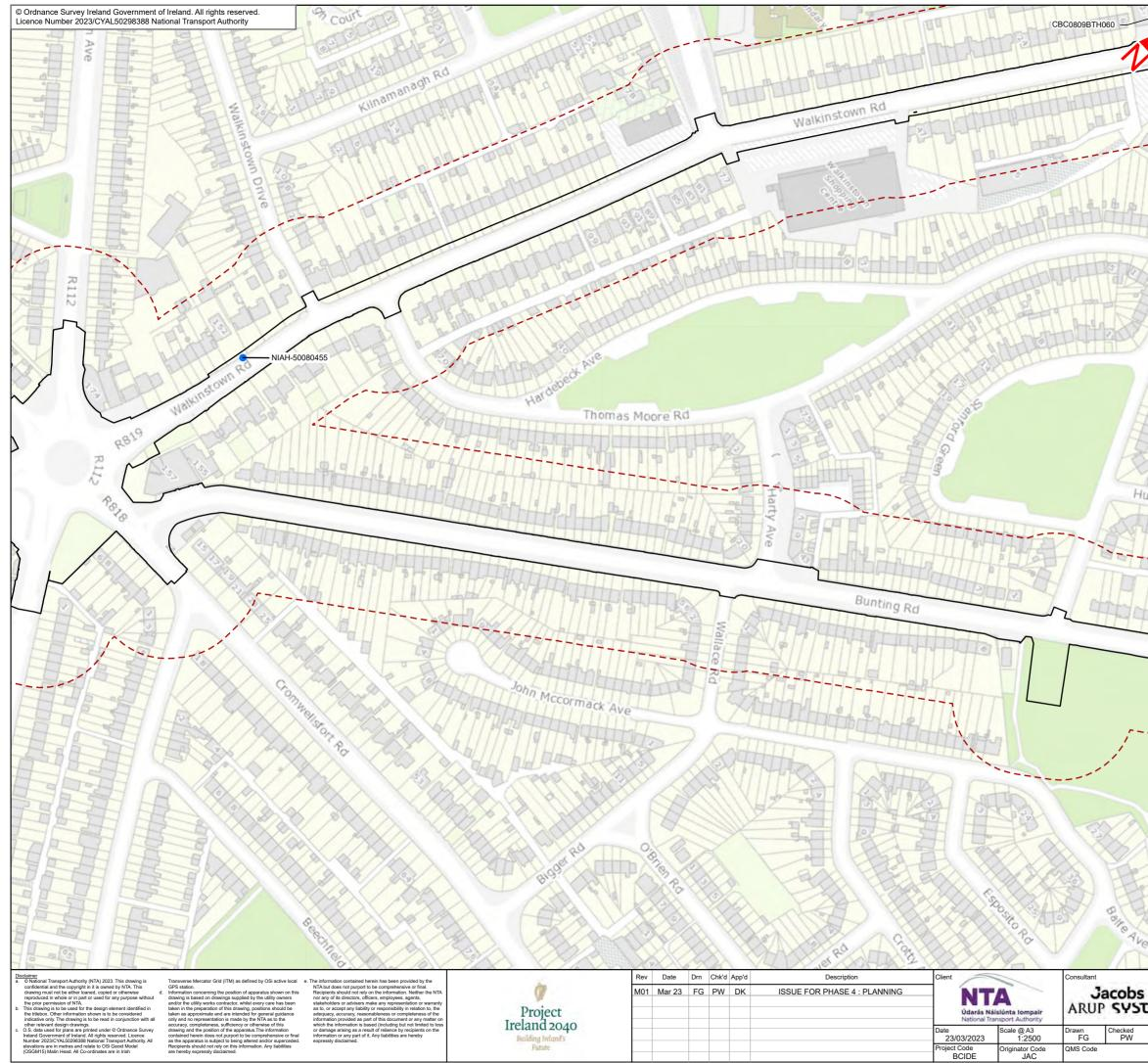
Disclaimer a. © National Transport Authority (NTA) 2023. This drawing is confidential and the copyright in it is owned by NTA. This drawing must not be either loaned, copied or otherwise reproduced in whole or in part or used for any purpose withou the noiro neumission of NTA. used for the design element id formation shown is to be consid rawing is to be read in conjunc nction with all other i O.S. da awings. are printed under © Ordnance Survey reland. All rights reserved. Licence 98388 National Transport Authority. All and relate to OSi Geoid Model All Co. ardiantes are in kinch Ireland Gc Number 2( elevations (OSGM15)

Transverse Mercator Grid (ITM) as defined by OSi active local e. The infor GPS station. NTA bu Jatation.
 Information con drawing is base and/or the utility taken in the prep taken as approximation only and no repres accuracy, complete drawing and the po.
 contained herein do as the apparatus is s Recipients should no. ming the position of apparatus shown on this on drawings supplied by the utility owners pplied by the utility owners r, whilst every care has been rawing, positions should be tended for general guidance ide by the NTA as to the new or otherwise of this

The information contained herein has been provided by th NTA but does not purport to be comprehensive or final. Recipients abund on my on the information. Neithert tabatholders or advises make any representation or wa as to, or accept my lability or responsibility in relation to adequacy, accuracy, reasonableness or completeness or information provided as part of this document or any mo-or damage arising as a result of relation by recipients or forfmation around part of 1. Any lability or response to the advised and the second second second and or damage arising as a result of relations by recipients or information or any part of 1. Any labilities are hereby



Baly mount Rd Baly mount Rd Ba				Chap elization in the interment of the inte
Industrial 55tate 10 Beneral 10 Unit			2 0 0 0	This drawing is not to be used in whole or in part other than for the intended purpose and project as defined on this drawing. Contains Irish Public Sector Data licensed under a Creative Commons Attribution 4.0 International (CC BY 4.0) licence 0 25 50 75 100 125 m BAR SCALE
HALT WE MAD	THE REAL	Philippi	1 Martin	Programme Title
Rev         Date         Drn         Chk/d         App'd         Description           Model         App'd         Description         Description         Description	Client		Consultant	Programme Title BUSCONNECTS DUBLIN
M01 Mar 23 FG PW DK ISSUE FOR PHASE 4 : PLANNING	NT	A	Jacobs	CORE BUS CORRIDORS INFRASTRUCTURE WORKS
	Údarás Nál	siúnta Iompair hsport Authority	ARUP SYSTIA	Tallaght/Clondalkin to City Centre Core Bus Corridor Scheme Figure 16.1
	Date	Scale @ A3	Drawn Checked Approved	Architectural Heritage
	23/03/2023 Project Code	1:2500 Originator Code	FG PW DK QMS Code	Drawing File Name Sheet Number Status Rev
	BCIDE	Originator Code JAC		Drawing File Name         Sheet Number         Status         Rev           BCIDE-JAC-ENV_AH-0809_XX_00-DR-GG-0008         8 of 27         A         M01



	Chapelized       Estandbridge       Dubli         Kilmainham       Kilmainham       Rathgar         Indekin       Febrei       Rathfammain         Kilmainham       Rathfammain       Rathfammain         Kilmainham       Rathfammain       Rathfammain         Kilmainham       Rathfammain       Rathfammain         Kilmainham       Rathfammain       Rathfammain         Kilmainham       Fitnous       Kinmain         Ballyboden       Ballyboden       Ballyboden         Storest       Ballyboden       Ballyboden         Mathfamilia       Ballyboden       Ballyboden         Storest       Ballyboden       Ballyboden         Mathfamilia       Mathfamilia       Ballyboden         Mathfamilia       Mathfamilia       Ballyboden         Mathfamilia       Mathfamilia       Ballyboden         Mathfamilia       Mathfamilia       Mathfamilia         Mathfamilia       Mathalyboden       Ballyboden </th
H.	This drawing is not to be used in whole or in part other than for the intended purpose and project as defined on this drawing. Contains Irish Public Sector Data licensed under a Creative Commons Attribution 4.0 International (CC BY 4.0) licence
H.	0 25 50 75 100 125 m BAR SCALE
TA	CORE BUS CORRIDORS INFRASTRUCTURE WORKS Drawing Title Tallaght/Clondalkin to City Centre Core Bus Corridor Scheme
Approved DK	Figure 16.1 Architectural Heritage
	Drawing File Name         Sheet Number         Status         Rev           BCIDE-JAC-ENV_AH-0809_XX_00-DR-GG-0009         9 of 27         A         M01

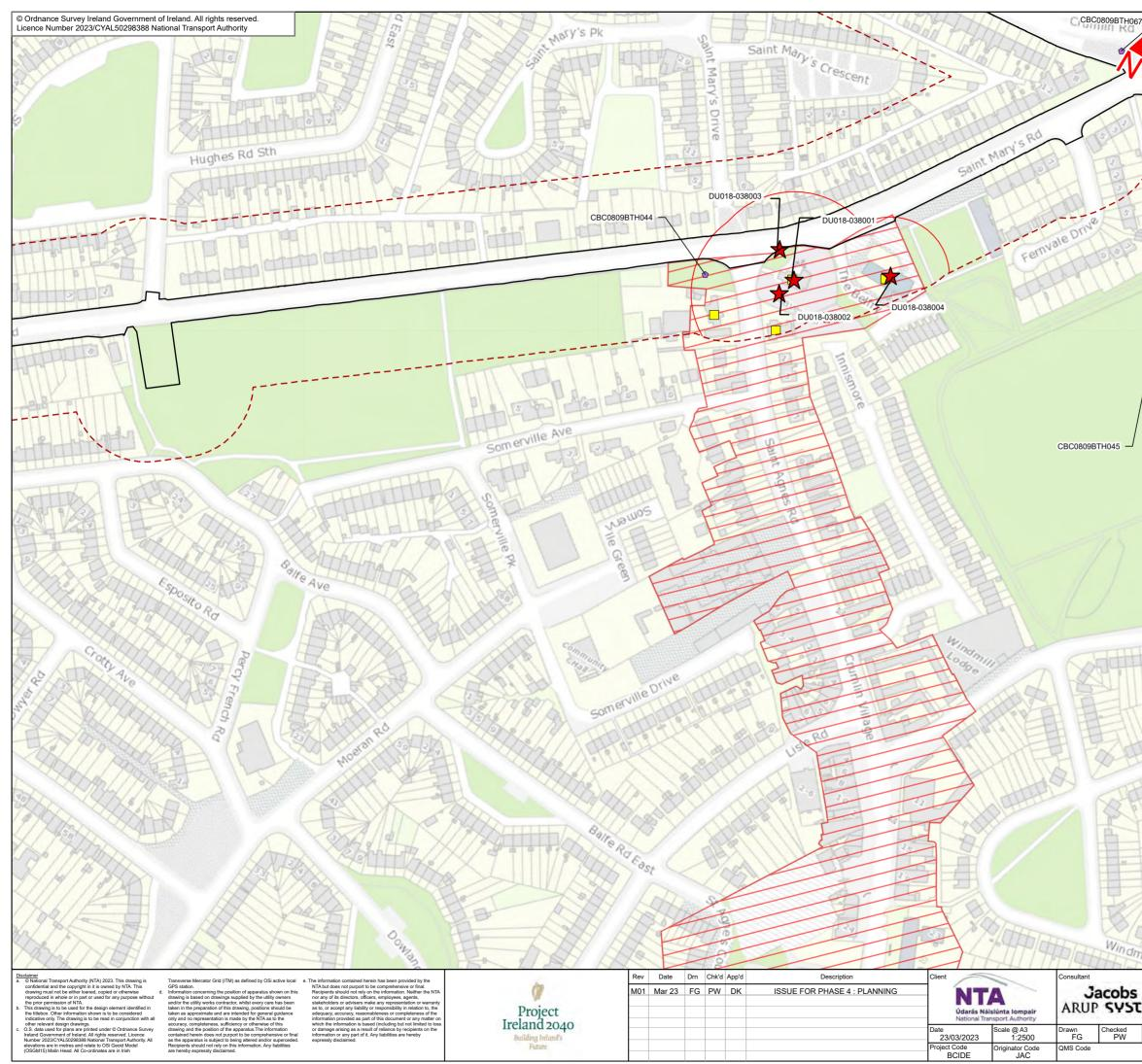
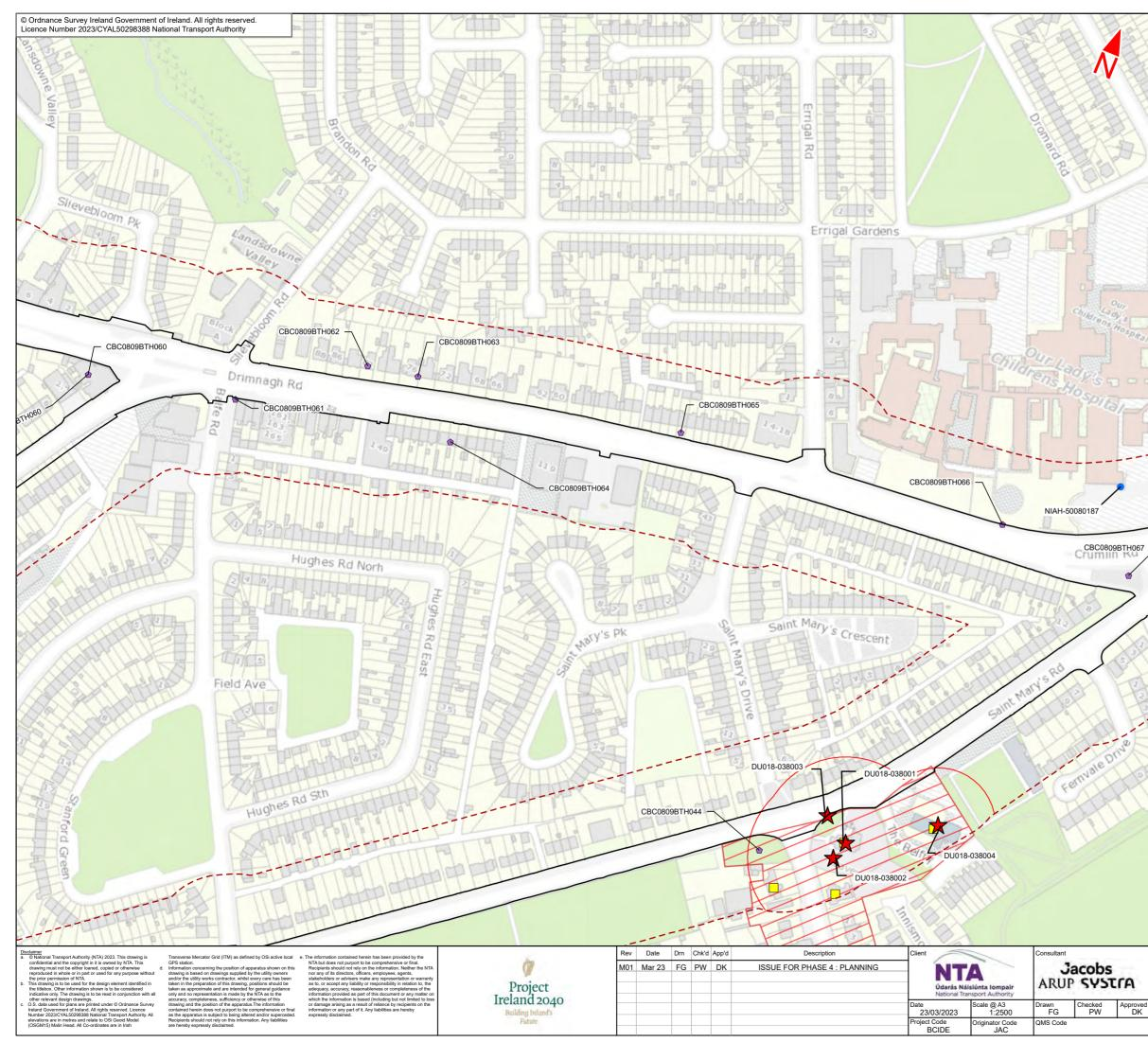


	Image: Competized Standbridge       Image: Competized Standbridge         Image: Competized Standbridge       Image: C
	This drawing is not to be used in whole or in part other than for the intended purpose and project as defined on this drawing. Contains Irish Public Sector Data licensed under a Creative Commons Attribution 4.0 International (CC BY 4.0) licence 0 25 50 75 100 125 m BAR SCALE
	CORE BUS CORRIDORS INFRASTRUCTURE WORKS
ITA	Drawing Title Tallaght/Clondalkin to City Centre Core Bus Corridor Scheme Figure 16.1
Approved DK	Architectural Heritage

ł	BCIDE-JAC-ENV AH-0809 XX 00-DR-GG-0010	10 of 27		M01
J		10 01 27	<b>_</b>	IVIO I

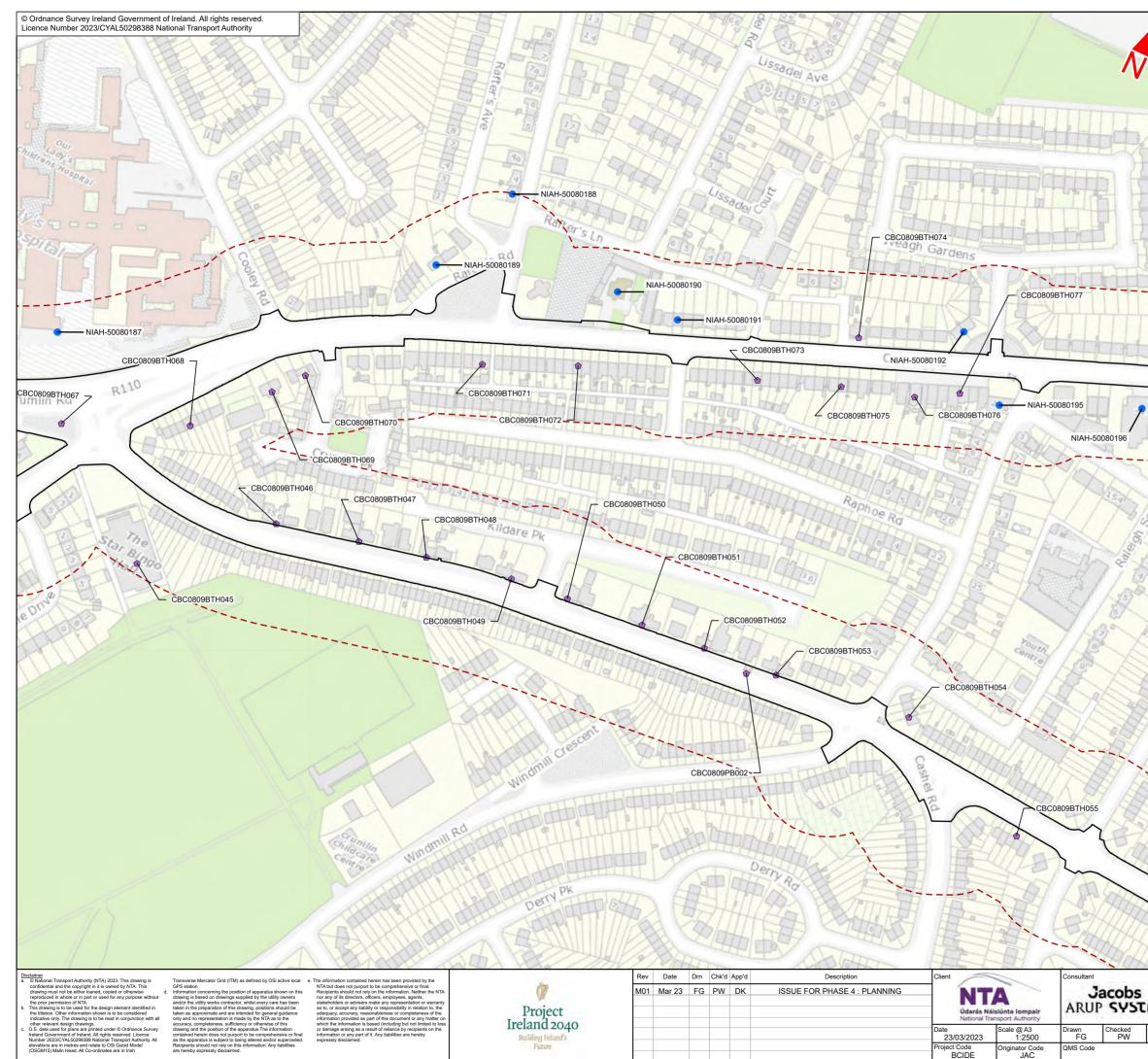


And the second sec	Chapelizod Dubli Islandbridge Dalwin den wn Inchicor e Delmin wn Inchicor e Delmin wn Inchicor e Delmin wn Inchicor e Delmin wn Inchicor I Inchicor e Delmin wn Inchicor e Delm
Anna anna anna anna anna anna anna anna	Legend :
's The	Tallaght / Clondalkin to City Centre Core Bus Corridor Scheme
ospital	50m Study Area
	Architectural Heritage Sites
•	RMP/SMR Sites
ZA	RMP/SMR Zone of Archaeological Potential     National Inventory of Architectural Heritage (NIAH)
F	Record of Protected Structures
	Architectural Conservation Areas
T11007	
STH067 -	
6	
>	
1	
32	
5 L	
12	
P	
1 A	
pp	
(1)	
/	
	This drawing is not to be used in whole or in part other than for the intended purpose and project as defined on this drawing. Contains Irish Public Sector Data licensed
	under a Creative Commons Attribution 4.0 International (CC BY 4.0) licence 0 25 50 75 100 125 m
	BAR SCALE

BUSCONNECTS DUBLIN CORE BUS CORRIDORS INFRASTRUCTURE WORKS

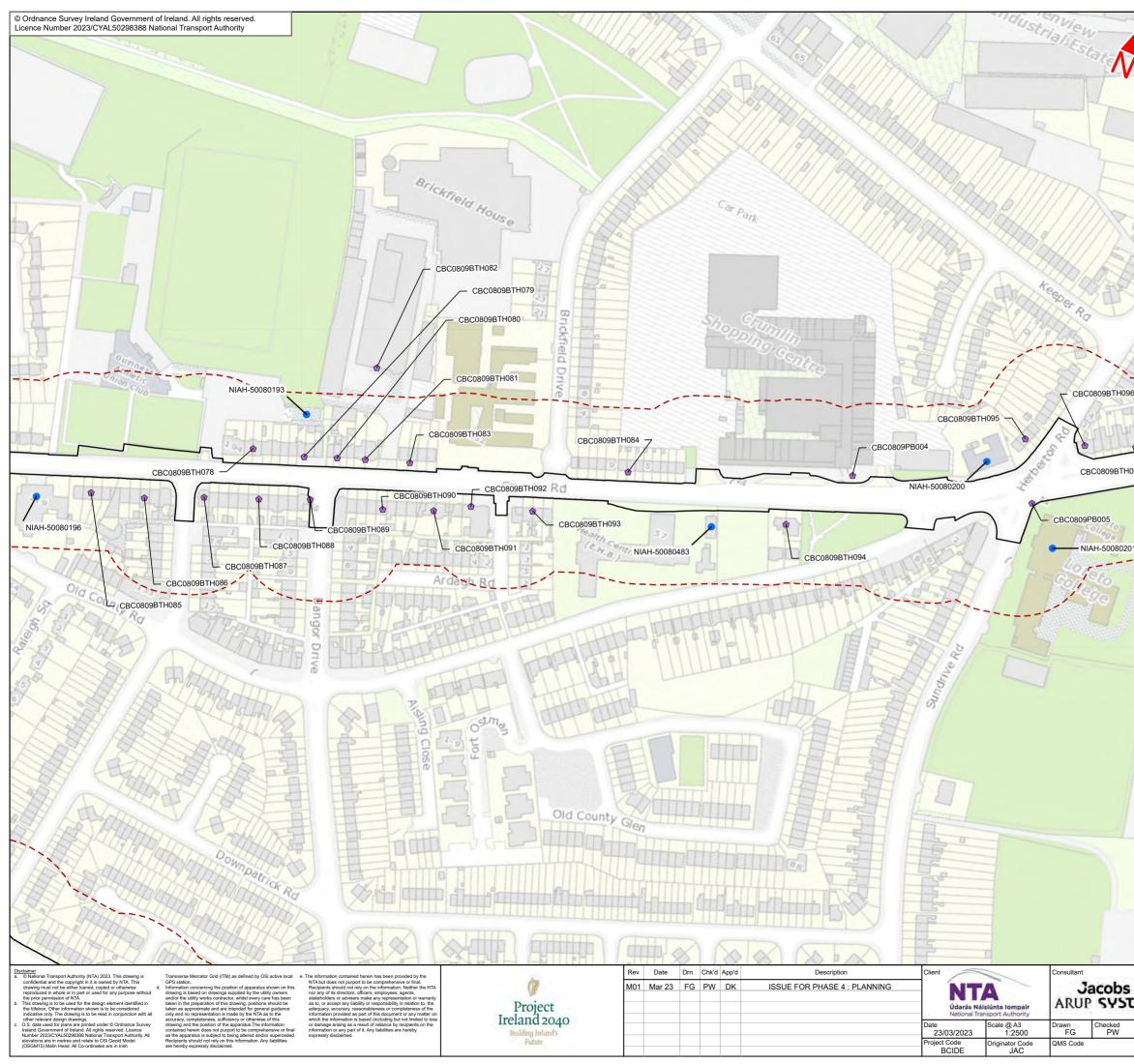
Drawing Title Tallaght/Clondalkin to City Centre Core Bus Corridor Scheme Figure 16.1 Architectural Heritage

Drawing File Name	Sheet Number	Status	Rev
BCIDE-JAC-ENV AH-0809 XX 00-DR-GG-0011	11 of 27	A	M01

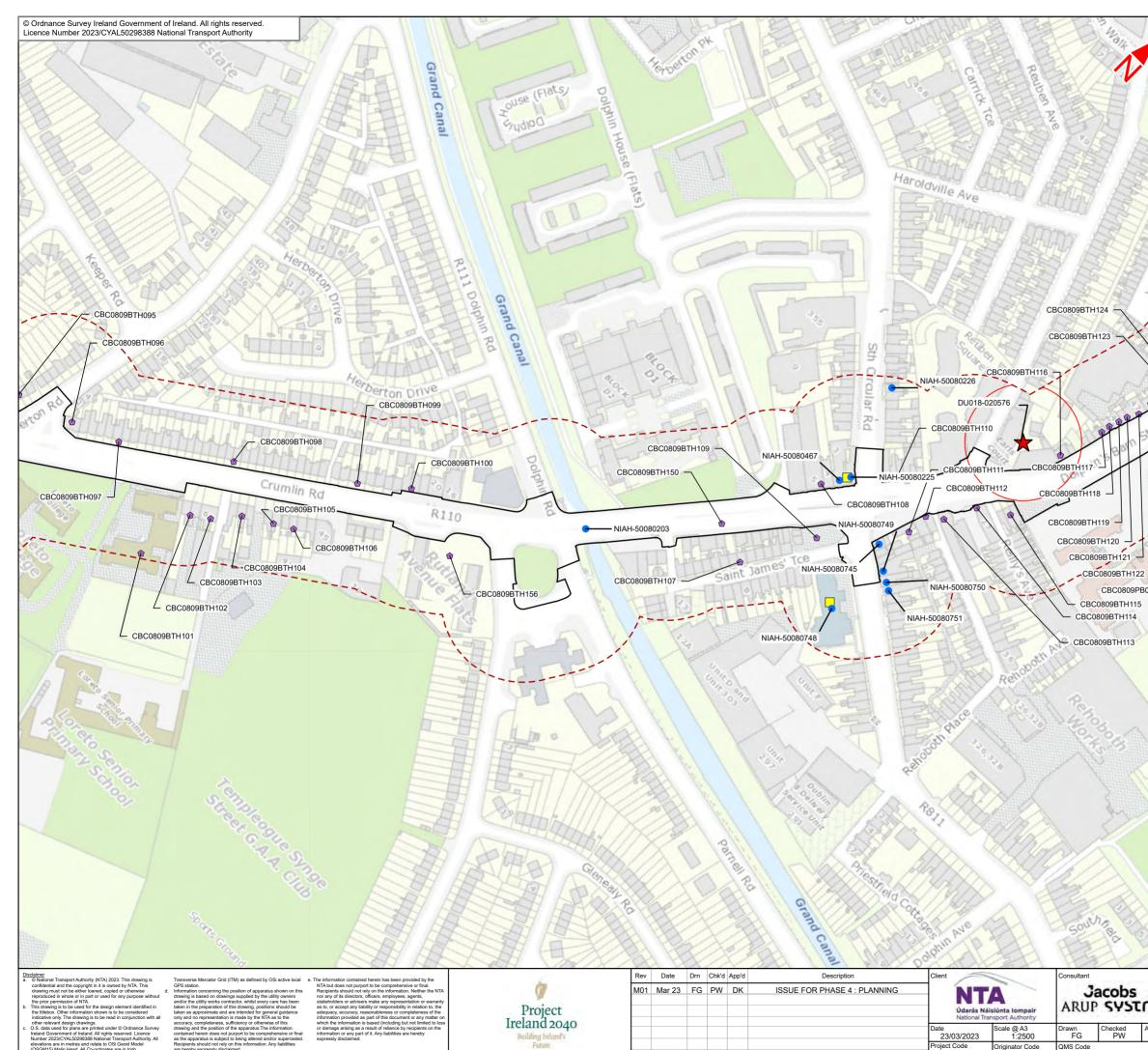


	Chapelized       Islandbridge         Ballytern of       Kimain am         Inchicer e       Duffind as         Ballytern of       Kimain am         Inchicer e       Duffind as         Ballytern of       Kimain am         Inchicer e       Duffind as         Ballytern of       Kimain am         Inchicer e       Ballytern of         Kimain bridge       Ballytern of         Kimain bridge       Ballytern of         Kimain bridge       Ballytern of         Ballytern of       Ballytern of         Ballytern of
A CHANNE PORT	
	This drawing is not to be used in whole or in part other than for the intended purpose and project as defined on this drawing. Contains Irish Public Sector Data licensed under a Creative Commons Attribution 4.0 International (CC BY 4.0) licence 0 25 50 75 100 125 m BAR SCALE
	Programme Title BUSCONNECTS DUBLIN CORE BUS CORRIDORS INFRASTRUCTURE WORKS
rA	Drawing Title Tallaght/Clondalkin to City Centre Core Bus Corridor Scheme
Approved	Figure 16.1 Architectural Heritage
ÖK	-

Drawing File Name BCIDE-JAC-ENV_AH-0809_XX_00-DR-GG-0012 Status N01



	Line of the set of the s
Ira	Drawing Title Tallaght/Clondalkin to City Centre Core Bus Corridor Scheme Figure 16.1
Approved DK	Architectural Heritage
- <u> </u>	Drawing File Name         Sheet Number         Status         Rev           BCIDE-JAC-ENV_AH-0809_XX_00-DR-GG-0013         13 of 27         A         M01



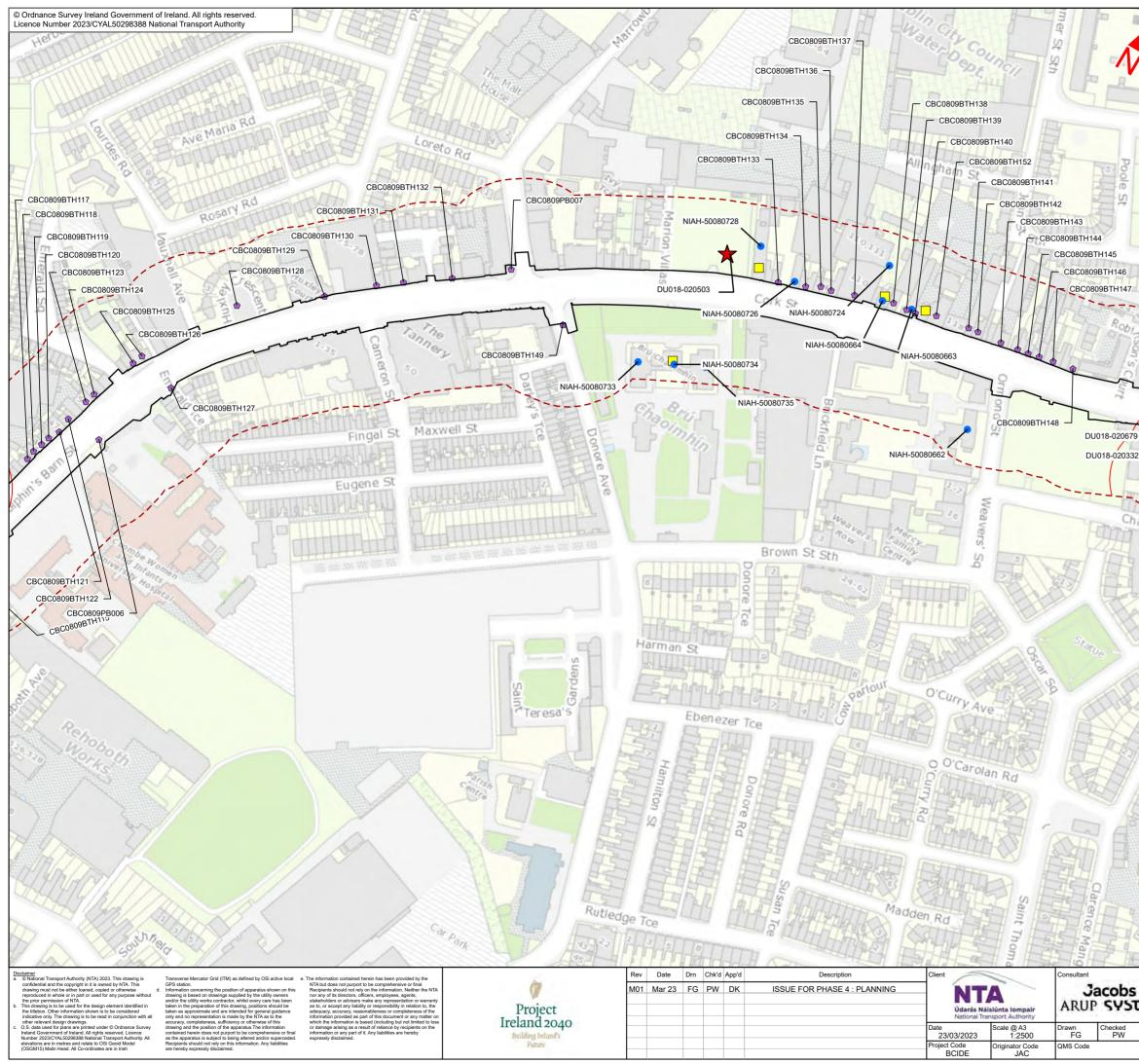
1	Chapelizod Telendhridge
	Chapelizod Islandbridge Ballyfermot Kilmainham
1-	wn Inchicore Dokningern
	THE THE
-	ndalkin Wyrith Lynn Rathgar
9	N7 Freehing Kimmage
TE	sw ood Rathfarnham W
E	Kilnamanah Templeogue o
heral	Aut N81 Ballyboden
Emerald Sq	Firhouse Knocktyon Edmondstown
13	Legend : Tallaght / Clondalkin to City Centre Core Bus Corridor
	Scheme 50m Study Area
	Architectural Heritage Sites
	RMP/SMR Sites
-	RMP/SMR Zone of Archaeological Potential
N	National Inventory of Architectural Heritage (NIAH)     Record of Protected Structures
1	
A	
1 Jan	
15 Q	
006 –	
/	
1	
A	
1	
R.	
	This drawing is not to be used in whole or in part other than for the intended purpose and project as defined on this drawing. Contains Irish Public Sector Data licensed
L	under a Creative Commons Attribution 4.0 International (CC BY 4.0) licence 0 25 50 75 100 125 m
Y	BAR SCALE
1	Programme Title BUSCONNECTS DUBLIN
-	CORE BUS CORRIDORS INFRASTRUCTURE WORKS Drawing Title
Approved	Tallaght/Clondalkin to City Centre Core Bus Corridor Scheme Figure 16.1 Architectural Heritage
DIC	-

	Sheet Number		Rev
BCIDE-JAC-ENV_AH-0809_XX_00-DR-GG-0014	14 of 27	A	M01

QMS Code

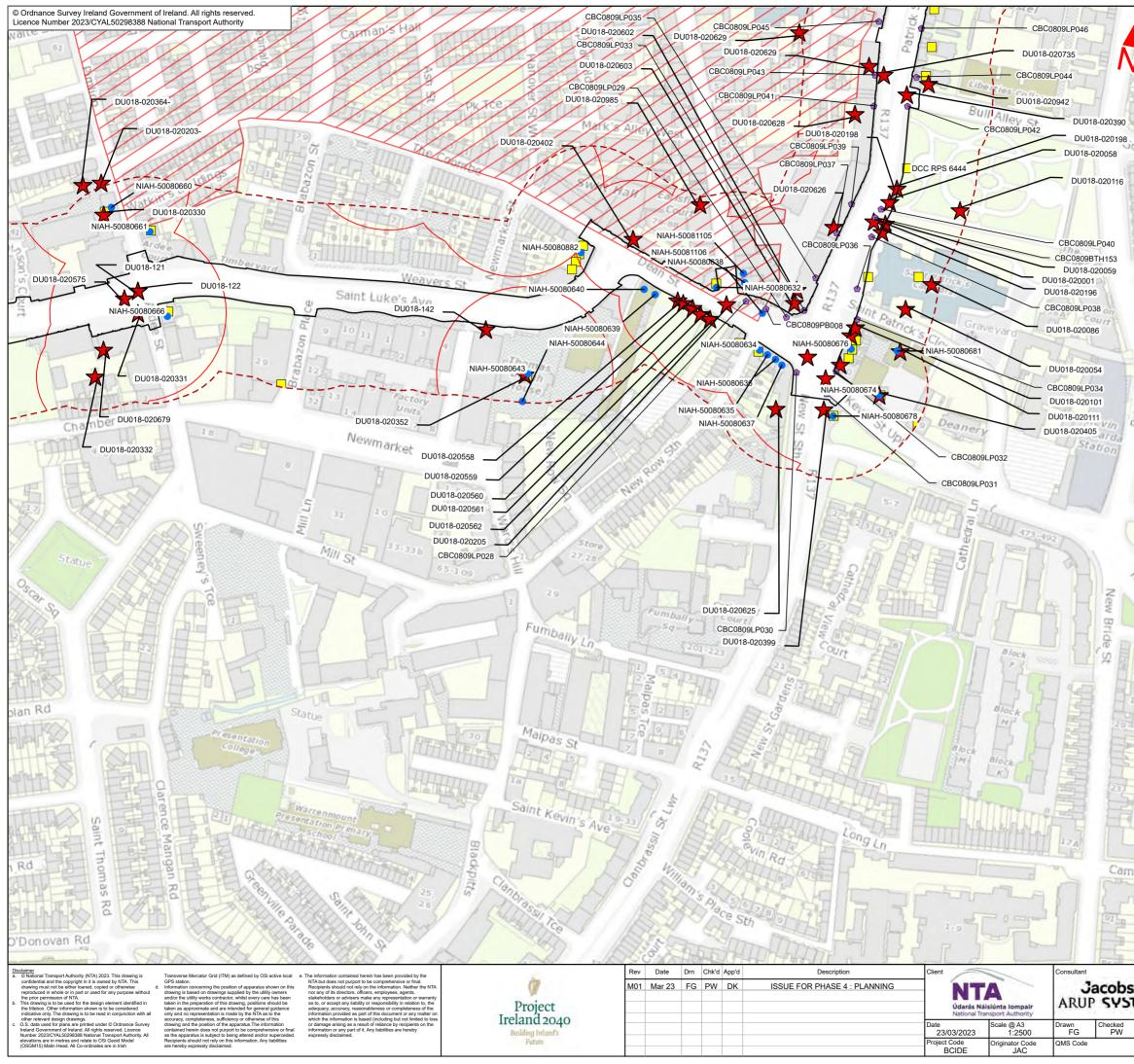
Driginator Code JAC

ect Code BCIDE



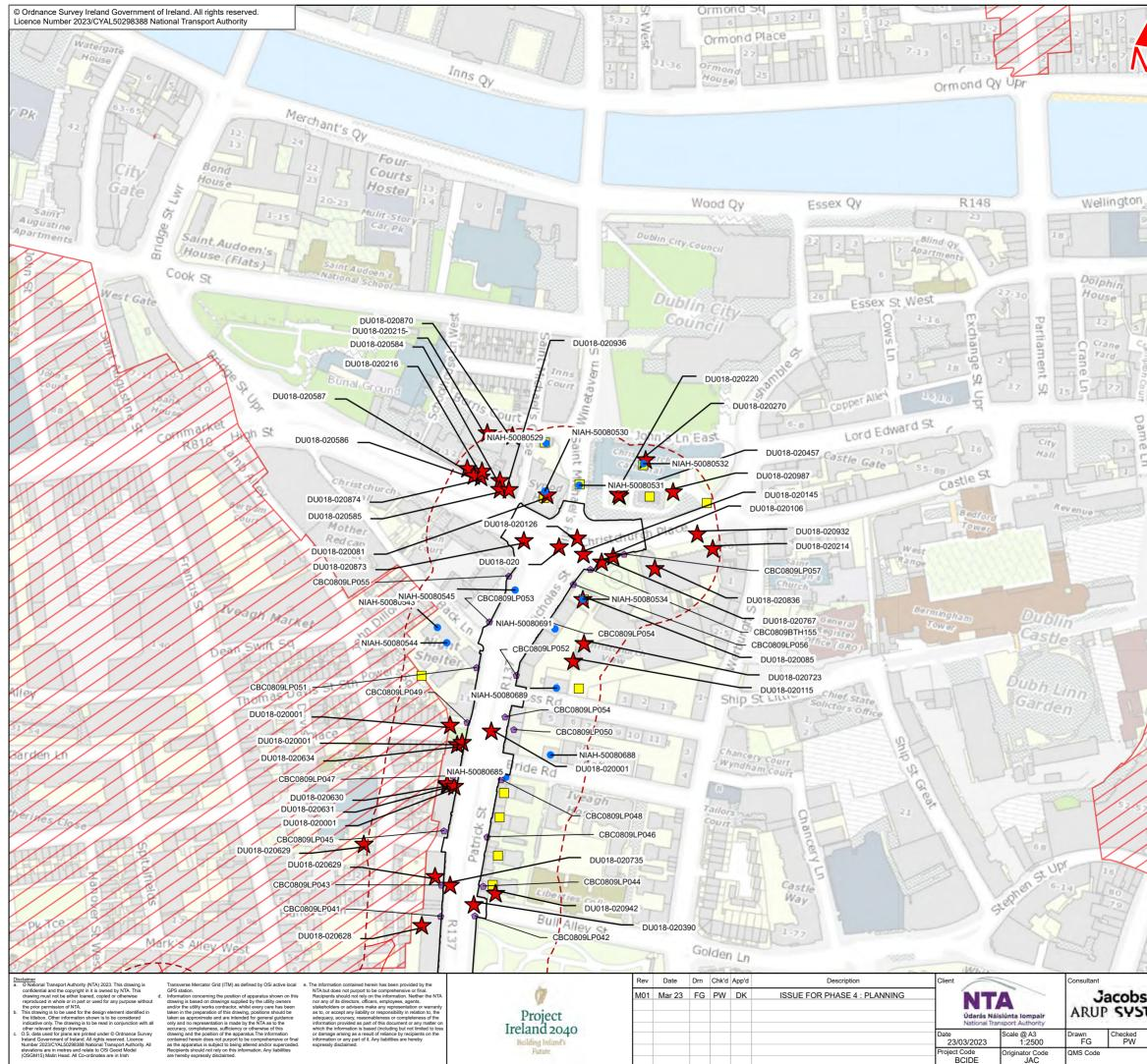
Bra	Chapelized       Islandbridge         Ballyfermot       Kilm ainh am         Inchicor e       Domini un n         Inchicor e       Ballyborden         Inchicor e       Ballyborden
	50m Study Area
$\geq$	Architectural Heritage Sites
	RMP/SMR Sites
	RMP/SMR Zone of Archaeological Potential
	National Inventory of Architectural Heritage (NIAH)     Record of Protected Structures
amber s	
AHA:	
He is	
100	This drawing is not to be used in whole or in part other than for the intended purpose and project as defined on this drawing. Contains Irish Public Sector Data licensed under a Creative Commons Attribution 4.0 International (CC BY 4.0) licence
	0 25 50 75 100 125 m
I and	BAR SCALE
	Programme Title BUSCONNECTS DUBLIN
11	CORE BUS CORRIDORS INFRASTRUCTURE WORKS
	Tallaght/Clondalkin to City Centre Core Bus Corridor Scheme Figure 16.1
Approved DK	Architectural Heritage

Diawing File Name	Sheet Number	Status	Rev
BCIDE-JAC-ENV_AH-0809_XX_00-DR-GG-0015	15 of 27	A	M01



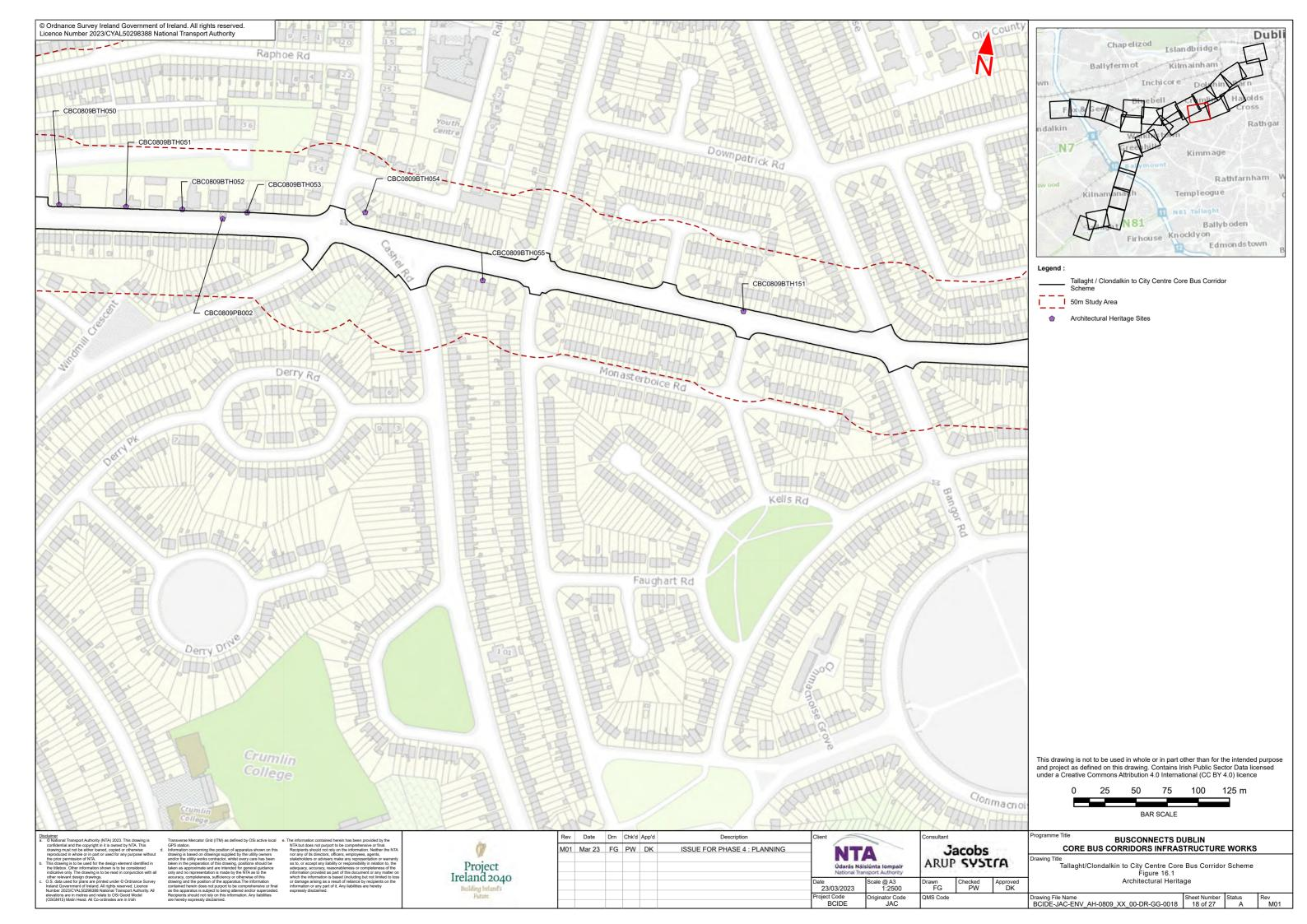
olden Ln	Chapelizod Islandbridge Ballyferm ot Kilm ainh am Inchicor e Dominitarin Fix & Eee Beell Thum Haolds ndalkin Brebell Thum Haolds ross Rathgar N7 Beell Kilmange Rathfarnham W Templeogue Kilnamonnh Templeogue Kilnamonnh Ballyboden Firhouse Knocklyon Edmondstown B
4	Legend :
Adela Sq	Tallaght / Clondalkin to City Centre Core Bus Corridor Scheme
36	50m Study Area
	Architectural Heritage Sites
e St	RMP/SMR Sites RMP/SMR Zone of Archaeological Potential
Bride St	National Inventory of Architectural Heritage (NIAH)
The	Record of Protected Structures
Are	Architectural Conservation Areas
-	
TA-SH TA-SH TA-SH TA-SH	
den Rov	This drawing is not to be used in whole or in part other than for the intended purpose
211	and project as defined on this drawing. Contains Irish Public Sector Data licensed under a Creative Commons Attribution 4.0 International (CC BY 4.0) licence
SIGH	0 25 50 75 100 125 m
114	BAR SCALE
	Programme Title BUSCONNECTS DUBLIN
TrA	CORE BUS CORRIDORS INFRASTRUCTURE WORKS Drawing Title Tallaght/Clondalkin to City Centre Core Bus Corridor Scheme
Approved	Figure 16.1 Architectural Heritage
DK	Drawing File Name         Sheet Number         Status         Rev           BCIDE-JAC-ENV         AH-0809         XX         00-DR-GG-0016         16 of 27         A         M01
	BCIDE-JAC-ENV_AH-0809_XX_00-DR-GG-0016 16 of 27 A M01

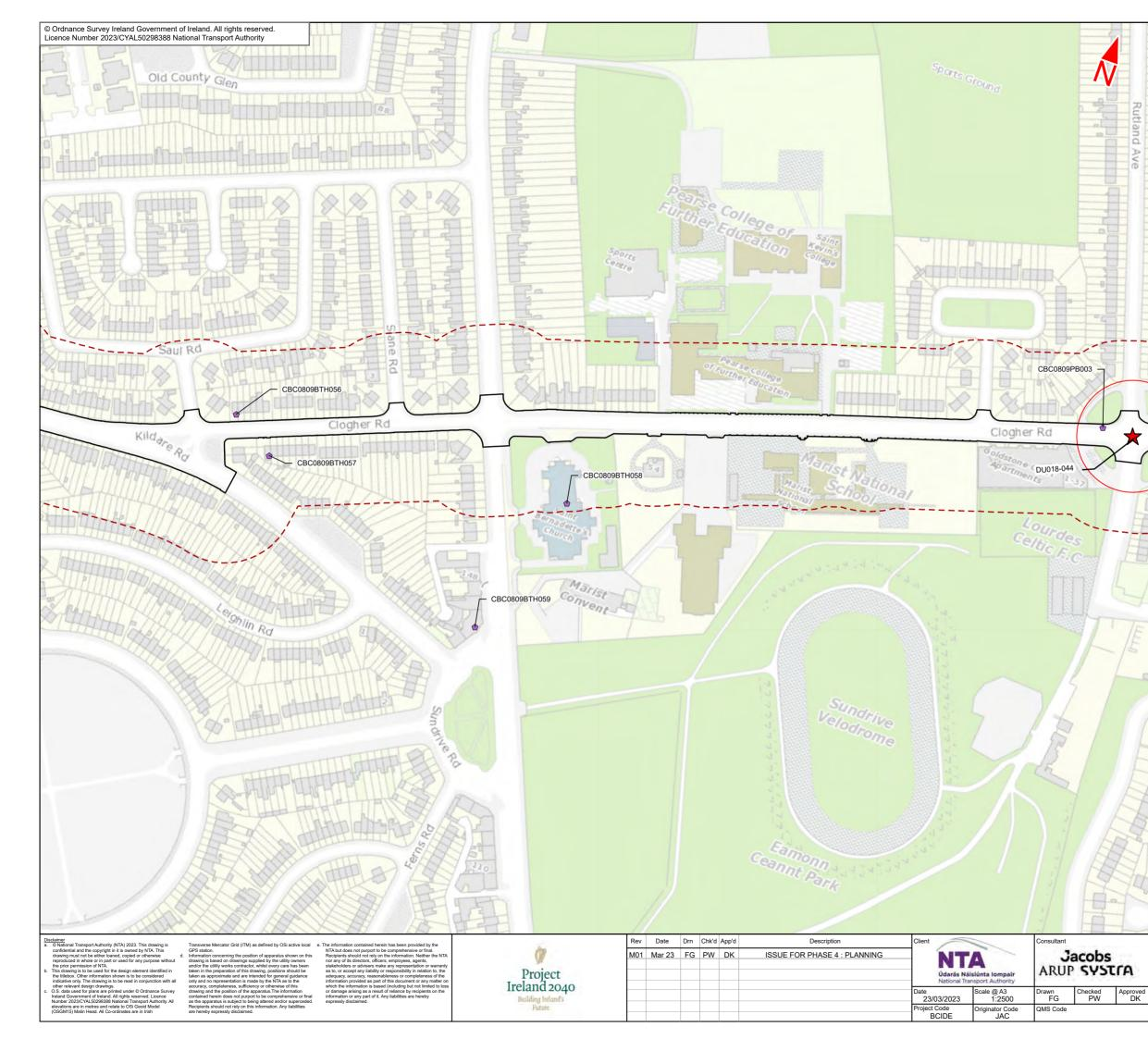
Diawing File Name	Sheet Number	Status	rtev
BCIDE-JAC-ENV_AH-0809_XX_00-DR-GG-0016	16 of 27	A	M01



Qy	Chapelizod Islandbridge Ballyfermot Kilmainham Inchicore Dokninkur n Inchicore Dokninkur n Haolds rdalkin Werkfullen N7 Ferfullen Kimmage Mount Rathfarnham W
20,C 9 Esse 37-41	Kilnamana h Templeogue c Kilnamana h Templeogue c N83 Tallaght Ballyboden Firhouse Knocklyon 12 Edmondstown B
I DR	Legend :
Bolympie	Tallaght / Clondalkin to City Centre Core Bus Corridor Scheme
Theatre	Som Study Area
72 O d	Architectural Heritage Sites
Tou	RMP/SMR Sites
1 S	RMP/SMR Zone of Archaeological Potential
0	National Inventory of Architectural Heritage (NIAH)
7-1	Record of Protected Structures
3	Architectural Conservation Areas
	This drawing is not to be used in whole or in part other than for the intended purpose and project as defined on this drawing. Contains Irish Public Sector Data licensed under a Creative Commons Attribution 4.0 International (CC BY 4.0) licence
The	BAR SCALE
	Programme Title BUSCONNECTS DUBLIN CORE BUS CORRIDORS INFRASTRUCTURE WORKS
TrA	Drawing Title Tallaght/Clondalkin to City Centre Core Bus Corridor Scheme
Approved	Figure 16.1 Architectural Heritage
DK	1

		<u> </u>	
BCIDE-JAC-ENV AH-0809 XX 00-DR-GG-0017	17 of 27	A	M01
Drawing File Name	Sheet Number	Status	rtev



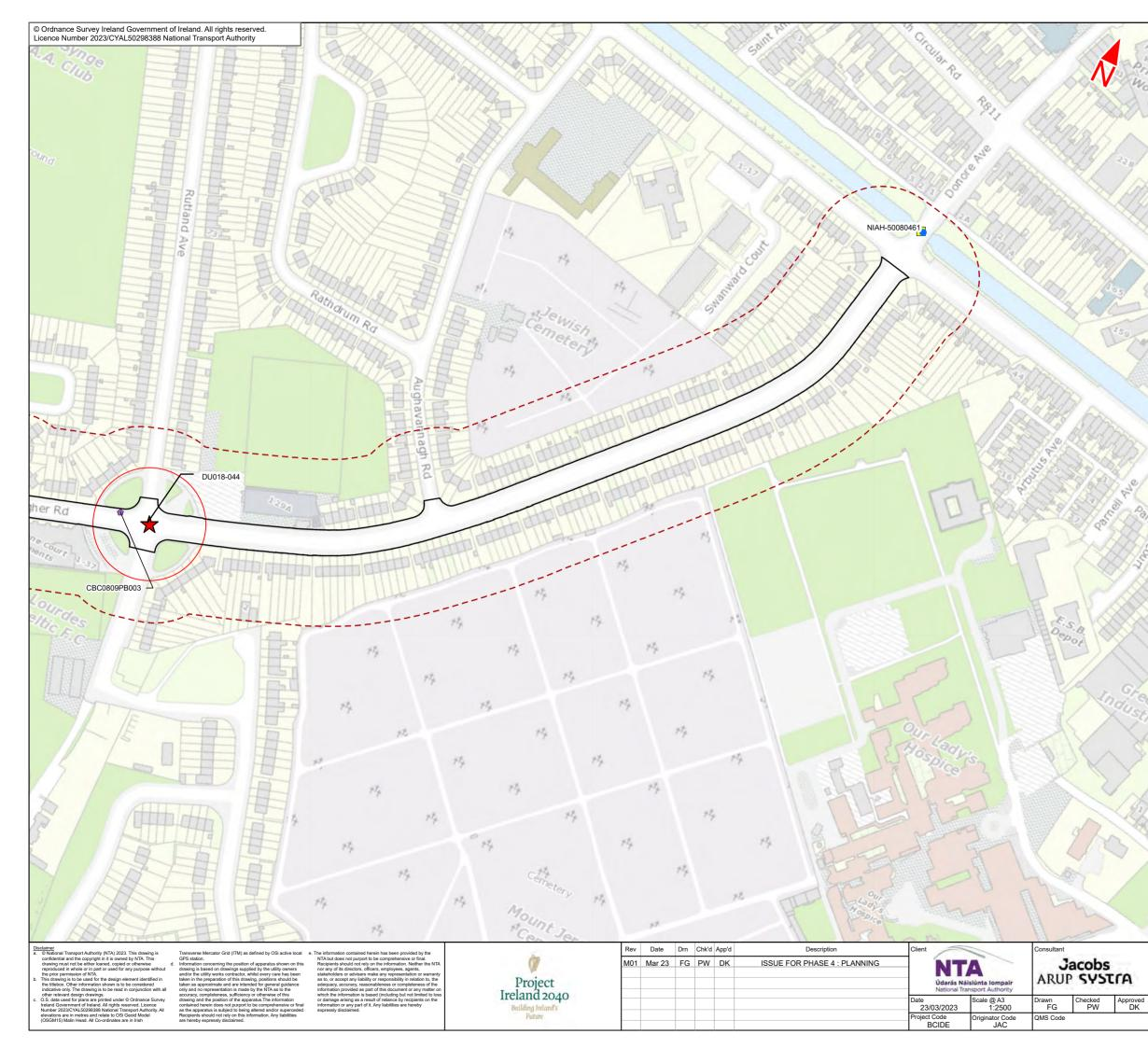


	Chapelized Islan dbridge Dubli Ballytermot Kilm ainham Inchicore Domini Virn Freebell United Haolds Rathgar N7 Freebell United Haolds Rathgar Kilmannan Kilmannan Kilmannan Kilmannan Kilmannan Kilmannan Kilmannan Kilmannan Kilmannan Kilmannan Kilmannan Kilmannan Kilmannan Kilmannan Kilmannan Kilmannan Kilmannan Kilmannan Kilmannan Kilmannan Kilmannan Kilmannan Kilmannan Kilmannan Kilmannan Kilmannan Kilmannan Kilmannan Kilmannan Kilmannan Kilmannan Kilmannan Kilmannan Kilmannan Kilmannan Kilmannan Kilmannan Kilmannan Kilmannan Kilmannan Kilmannan Kilmannan Kilmannan Kilmannan Kilmannan Kilmannan Kilmannan Kilmannan Kilmannan Kilmannan Kilmannan Kilmannan Kilmannan Kilmannan Kilmannan Kilmannan Kilmannan Kilmannan Kilmannan Kilmannan Kilmannan Kilmannan Kilmannan Kilmannan Kilmannan Kilmannan Kilmannan Kilmannan Kilmannan Kilmannan Kilmannan Kilmannan Kilmannan Kilmannan Kilmannan Kilmannan Kilmannan Kilmannan Kilmannan Kilmannan Kilmannan Kilmannan Kilmannan Kilmannan Kilmannan Kilmannan Kilmannan Kilmannan Kilmannan Kilmannan Kilmannan Kilmannan Kilmannan Kilmannan Kilmannan Kilmannan Kilmannan Kilmannan Kilmannan Kilmannan Kilmannan Kilmannan Kilmannan Kilmannan Kilmannan Kilmannan Kilmannan Kilmannan Kilmannan Kilmannan Kilmannan Kilmannan Kilmannan Kilmannan Kilmannan Kilmannan Kilmannan Kilmannan Kilmannan Kilmannan Kilmannan Kilmannan Kilmannan Kilmannan Kilmannan Kilmannan Kilmannan Kilmannan Kilmannan Kilmannan Kilmannan Kilmannan Kilmannan Kilmannan Kilmannan Kilmannan Kilmannan Kilmannan Kilmannan Kilmannan Kilmannan Kilmannan Kilmannan Kilmannan Kilmannan Kilmannan Kilmannan Kilmannan Kilmannan Kilmannan Kilmannan Kilmannan Kilmannan Kilmannan Kilmannan Kilmannan Kilmannan Kilmannan Kilmannan Kilmannan Kilmannan Kilmannan Kilmannan Kilmannan Kilmannan Kilmannan Kilmannan Kilmannan Kilmannan Kilmannan Kilmannan Kilmannan Kilmannan Kilmannan Kilmannan Kilmannan Kilmannan Kilmannan Kilmannan Kilmannan Kilmannan Kilmannan Kilmannan Kilmannan Kilmannan Kilmannan Kilmannan Kilmannan Kilmannan Kilmannan Kilm
+	Legend : Tallaght / Clondalkin to City Centre Core Bus Corridor
1	Scheme 50m Study Area
H	Architectural Heritage Sites
t	RMP/SMR Sites
1	RMP/SMR Zone of Archaeological Potential
4	
2	
Ř	
H	
Ŧ	
7	
1	
-	
-	
F	
1	
1	
F	
4	
1	
1	This drawing is not to be used in whole or in part other than for the intended purpose and project as defined on this drawing. Contains Irish Public Sector Data licensed
K	under a Creative Commons Attribution 4.0 International (CC BY 4.0) licence
4	0 25 50 75 100 125 m
	BAR SCALE

Programme Title BUSCONNECTS DUBLIN CORE BUS CORRIDORS INFRASTRUCTURE WORKS Drawing Title

Tallaght/Clondalkin to City Centre Core Bus Corridor Scheme Figure 16.1 Architectural Heritage

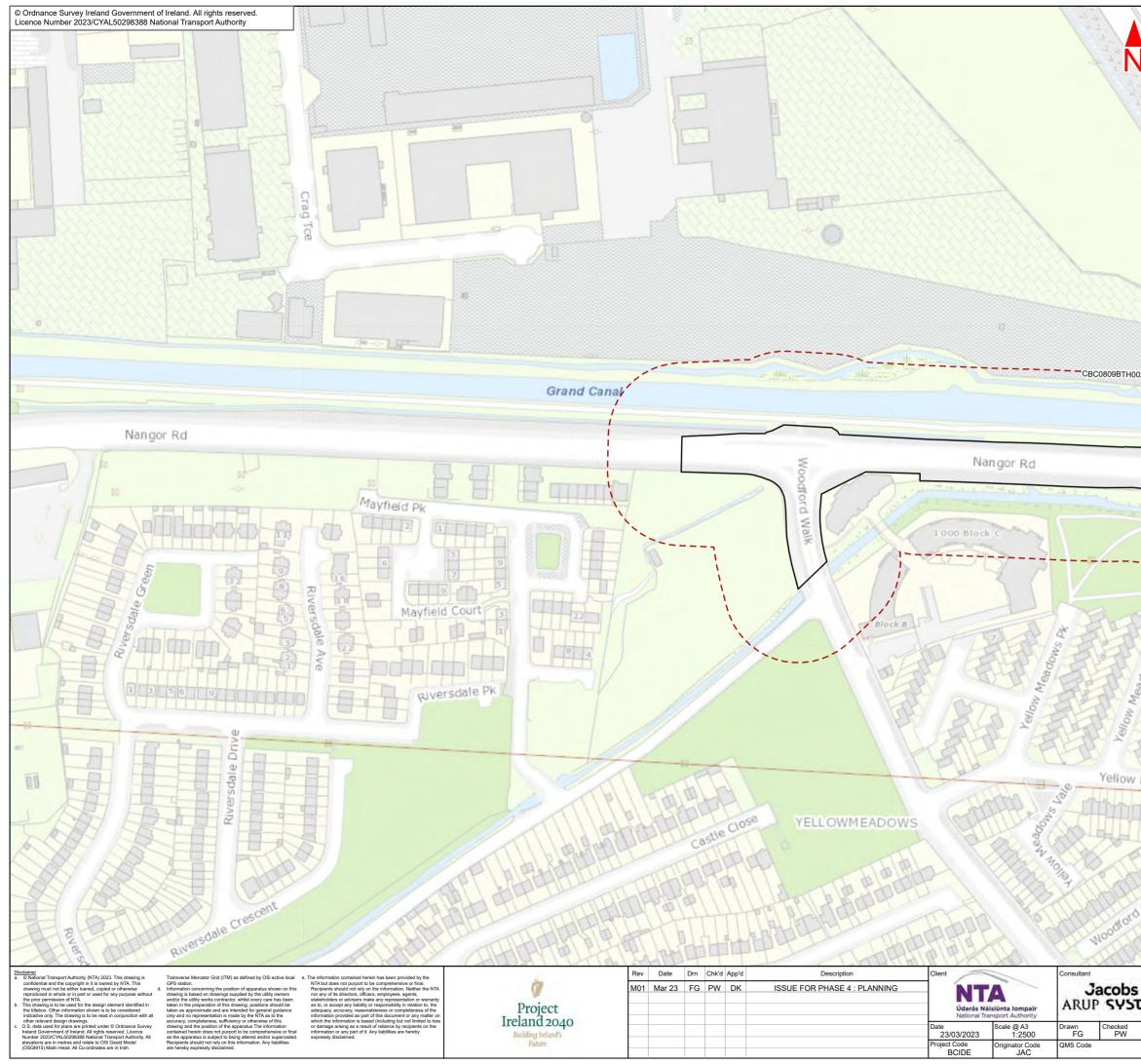
Drawing File Name	Sheet Number	Status	Rev
BCIDE-JAC-ENV_AH-0809_XX_00-DR-GG-0019	19 of 27	A	M01



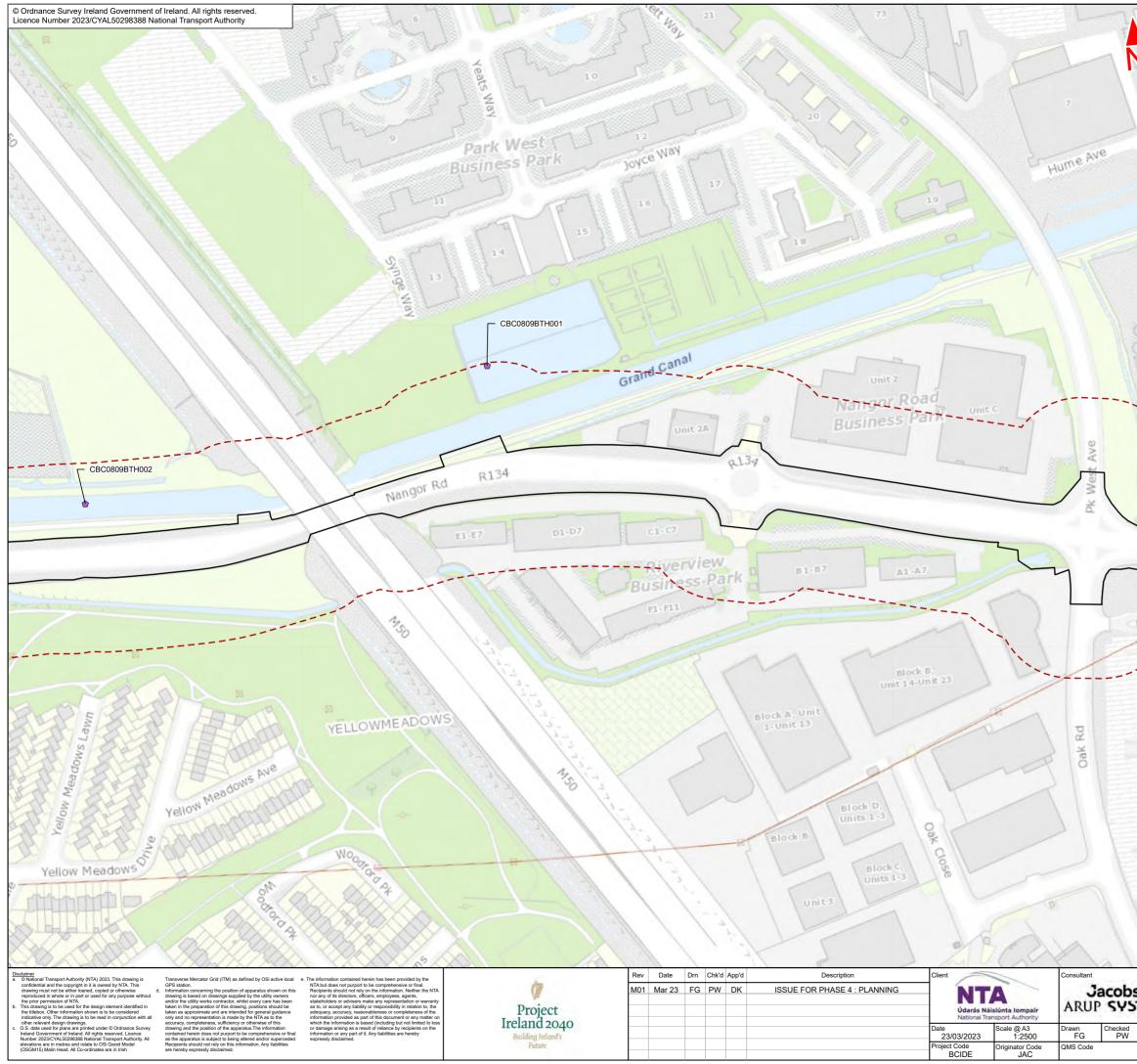
1	Dubli
a bin	Chapelizod Islandbridge
w	Ballyfermot Kilmainham
AF	wn Inchicore Doumin warn
M	
~	n dalkin Rathgar
20/	
N	Kimmage
-72/	Rathfarnham W
× C	sw ood Kilnamana h Templeogue g
0	III NEI Tallaght
	Aut N81 Ballyboden
	Firhouse Knocklyon Edmondstown
18	В
	Legend : Tallaght / Clondalkin to City Centre Core Bus Corridor
0	Scheme
1	50m Study Area
	Architectural Heritage Sites
and	RMP/SMR Sites
1	RMP/SMR Zone of Archaeological Potential
2	National Inventory of Architectural Heritage (NIAH)     Record of Protected Structures
257	
7	
on	
Pa	
SQ 3	
28	
17/	
$\sim$	
1	
1	
Gra	
454	
27	
X	
1	
./	
stal a	
A.	
1ª	
/	This drawing is not to be used in whole or in part other than for the intended purpose and project as defined on this drawing. Contains Irish Public Sector Data licensed
	under a Creative Commons Attribution 4.0 International (CC BY 4.0) licence
	0 25 50 75 100 125 m
5	BAR SCALE
	Programme Title BUSCONNECTS DUBLIN
	CORE BUS CORRIDORS INFRASTRUCTURE WORKS Drawing Title
	Tollaght/Clandallin to City Control Core Due Consider Och

Tallaght/Clondalkin to City Centre Core Bus Corridor Scheme Figure 16.1 Architectural Heritage

	Sheet Number		Rev
BCIDE-JAC-ENV_AH-0809_XX_00-DR-GG-0020	20 of 27	A	M01



	Chapelizod Dubli Islan dbridge Ballyfermot Kilmainham Inchicore Dominiculum Fix & e e e e e e o o o o o o o o o o o o o
800	в
	Legend : Tallaght / Clondalkin to City Centre Core Bus Corridor
	Scheme
	50m Study Area
	Architectural Heritage Sites
02	
6	
and a second second	
Charles and	
1.2.1	
unier smoopen	This drawing is not to be used in whole or in part other than for the intended purpose and project as defined on this drawing. Contains Irish Public Sector Data licensed under a Creative Commons Attribution 4.0 International (CC BY 4.0) licence
tet ?	BAR SCALE
THU	
	Programme Title BUSCONNECTS DUBLIN CORE BUS CORRIDORS INFRASTRUCTURE WORKS
TrA	Drawing Title Tallaght/Clondalkin to City Centre Core Bus Corridor Scheme
Approved DK	Figure 16.1 Architectural Heritage
	Drawing File Name         Sheet Number         Status         Rev           BCIDE-JAC-ENV_AH-0809_XX_00-DR-GG-0021         21 of 27         A         M01



	Chapelizod Dubli Islandbridge Ballyfermot Kilmainham Inchicore Dolmin wirn Fix de Bell Transform Rathgar N7 Kilmainham Kilmainham Kilmainham Kilmainham Kilmainham Kilmainham Kilmainham Kilmainham Kilmainham Kilmainham Kilmainham Kilmainham Kilmainham Kilmainham Kilmainham Kilmainham Kilmainham Kilmainham Kilmainham Kilmainham Kilmainham Kilmainham Kilmainham Kilmainham Kilmainham Kilmainham Kilmainham Kilmainham Kilmainham Kilmainham Kilmainham Kilmainham Kilmainham Kilmainham Kilmainham Kilmainham Kilmainham Kilmainham Kilmainham Kilmainham Kilmainham Kilmainham Kilmainham Kilmainham Kilmainham Kilmainham Kilmainham Kilmainham Kilmainham Kilmainham Kilmainham Kilmainham Kilmainham Kilmainham Kilmainham Kilmainham Kilmainham Kilmainham Kilmainham Kilmainham Kilmainham Kilmainham Kilmainham Kilmainham Kilmainham Kilmainham Kilmainham Kilmainham Kilmainham Kilmainham Kilmainham Kilmainham Kilmainham Kilmainham Kilmainham Kilmainham Kilmainham Kilmainham Kilmainham Kilmainham Kilmainham Kilmainham Kilmainham Kilmainham Kilmainham Kilmainham Kilmainham Kilmainham Kilmainham Kilmainham Kilmainham Kilmainham Kilmainham Kilmainham Kilmainham Kilmainham Kilmainham Kilmainham Kilmainham Kilmainham Kilmainham Kilmainham Kilmainham Kilmainham Kilmainham Kilmainham Kilmainham Kilmainham Kilmainham Kilmainham Kilmainham Kilmainham Kilmainham Kilmainham Kilmainham Kilmainham Kilmainham Kilmainham Kilmainham Kilmainham Kilmainham Kilmainham Kilmainham Kilmainham Kilmainham Kilmainham Kilmainham Kilmainham Kilmainham Kilmainham Kilmainham Kilmainham Kilmainham Kilmainham Kilmainham Kilmainham Kilmainham Kilmainham Kilmainham Kilmainham Kilmainham Kilmainham Kilmainham Kilmainham Kilmainham Kilmainham Kilmainham Kilmainham Kilmainham Kilmainham Kilmainham Kilmainham Kilmainham Kilmainham Kilmainham Kilmainham Kilmainham Kilmainham Kilmainham Kilmainham Kilmainham
	Legend :
	Tallaght / Clondalkin to City Centre Core Bus Corridor Scheme
	Scheme 50m Study Area Architectural Heritage Sites
1	
6	
D	
	This drawing is not to be used in whole or in part other than for the intended purpose
골	and project as defined on this drawing. Contains Irish Public Sector Data licensed under a Creative Commons Attribution 4.0 International (CC BY 4.0) licence
	0 25 50 75 100 125 m
E	BAR SCALE
	Programme Title BUSCONNECTS DUBLIN
S TCO	CORE BUS CORRIDORS INFRASTRUCTURE WORKS Drawing Title
Approved	Tallaght/Clondalkin to City Centre Core Bus Corridor Scheme Figure 16.1 Architectural Heritage
DK	Drawing File Name Sheet Number Status Rev
	BCIDE-JAC-ENV_AH-0809_XX_00-DR-GG-0022 22 of 27 A M01

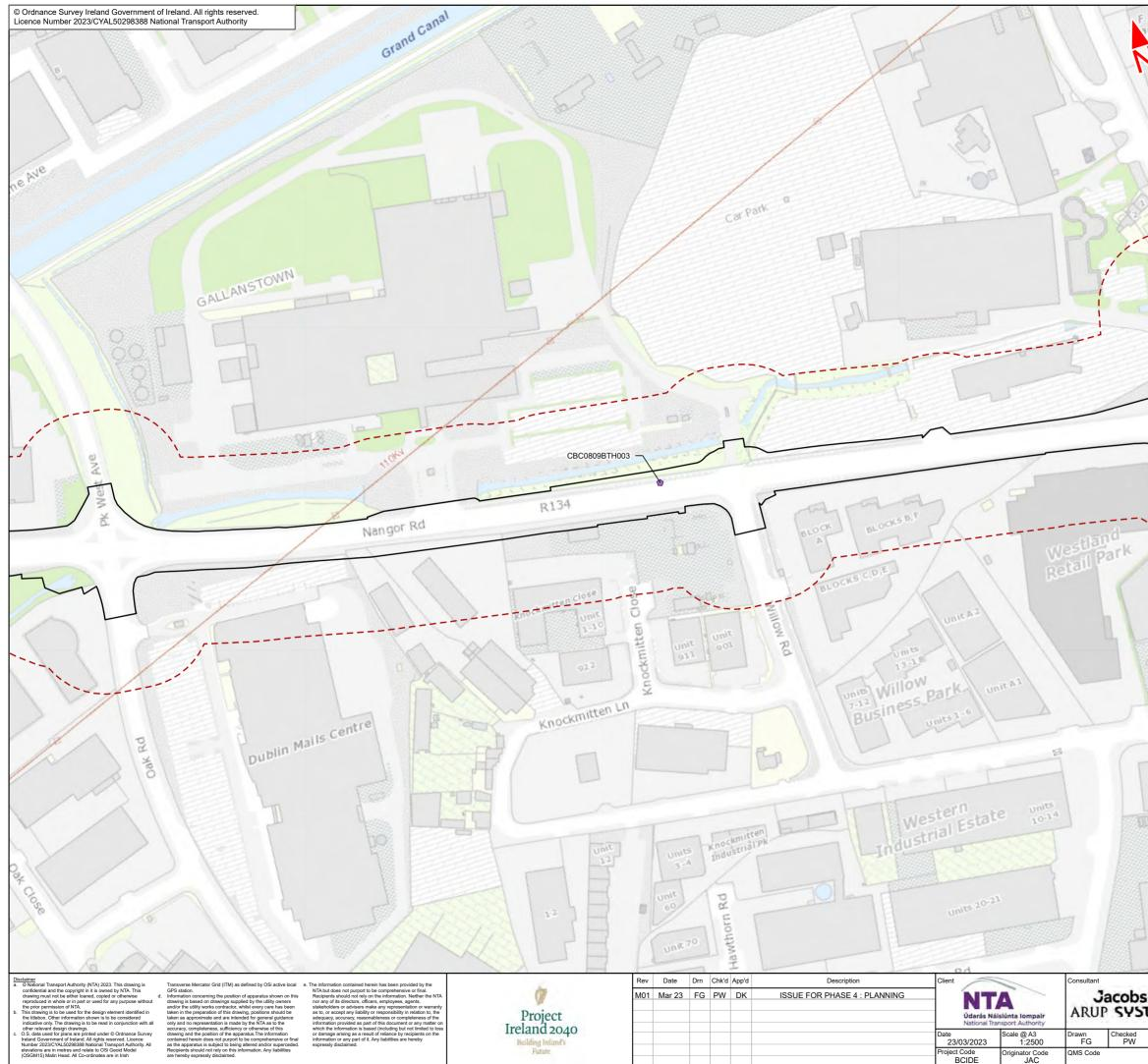
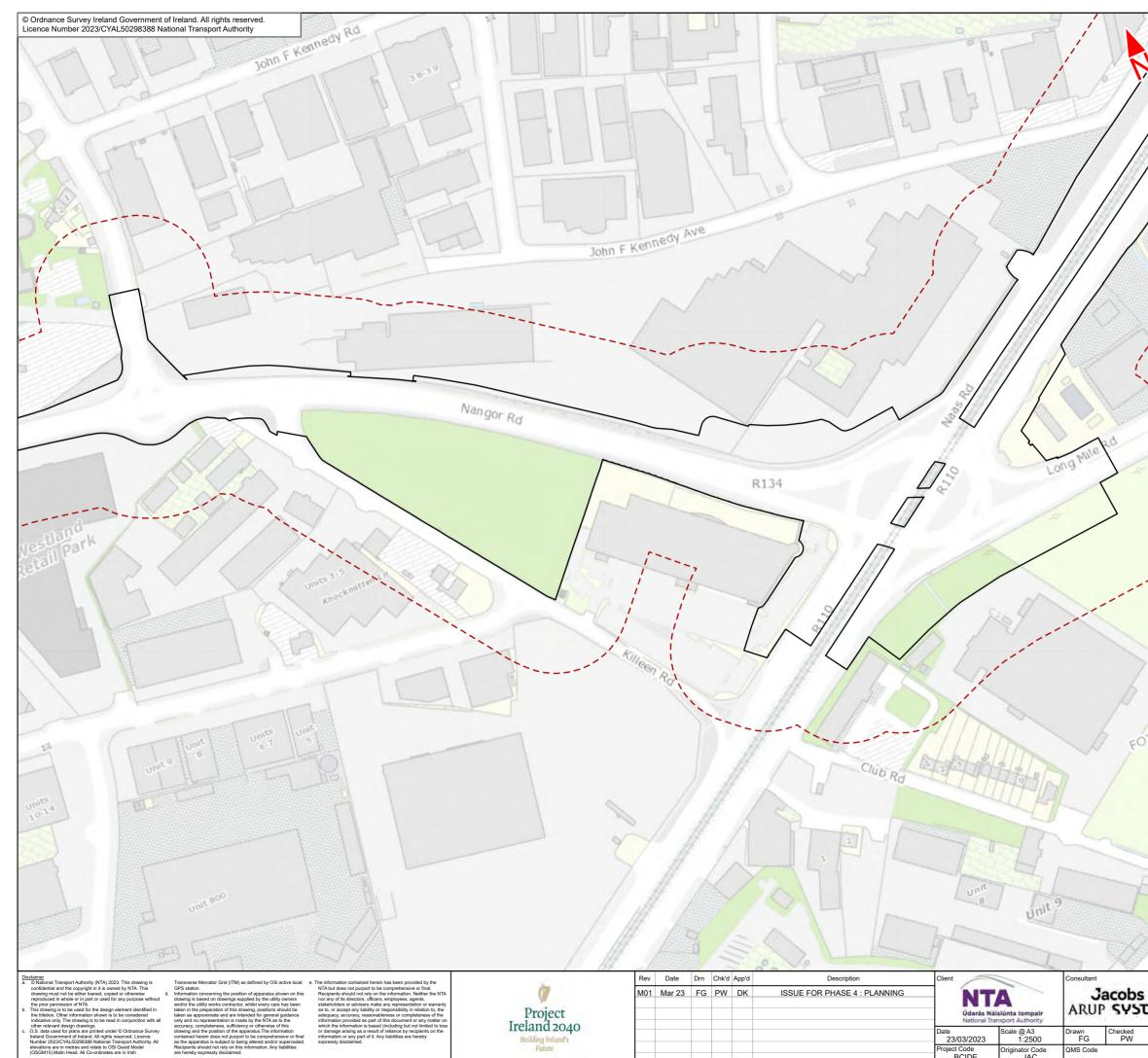


	Image: Second
	0 25 50 75 100 125 m
	BAR SCALE
al H la	Programme Title PUSCONNECTS DUPLIN
	BUSCONNECTS DUBLIN
	CORE BUS CORRIDORS INFRASTRUCTURE WORKS Drawing Title Tallaght/Clondalkin to City Centre Core Bus Corridor Scheme
STAT.	Tallaght/Clondalkin to City Centre Core Bus Corridor Scheme Figure 16.1
Approved	Architectural Heritage
DK	
	Drawing File Name         Sheet Number         Status         Rev           BCIDE-JAC-ENV_AH-0809_XX_00-DR-GG-0023         23 of 27         A         M01



Building Ireland's Future

Ireland Go Number 20 elevations

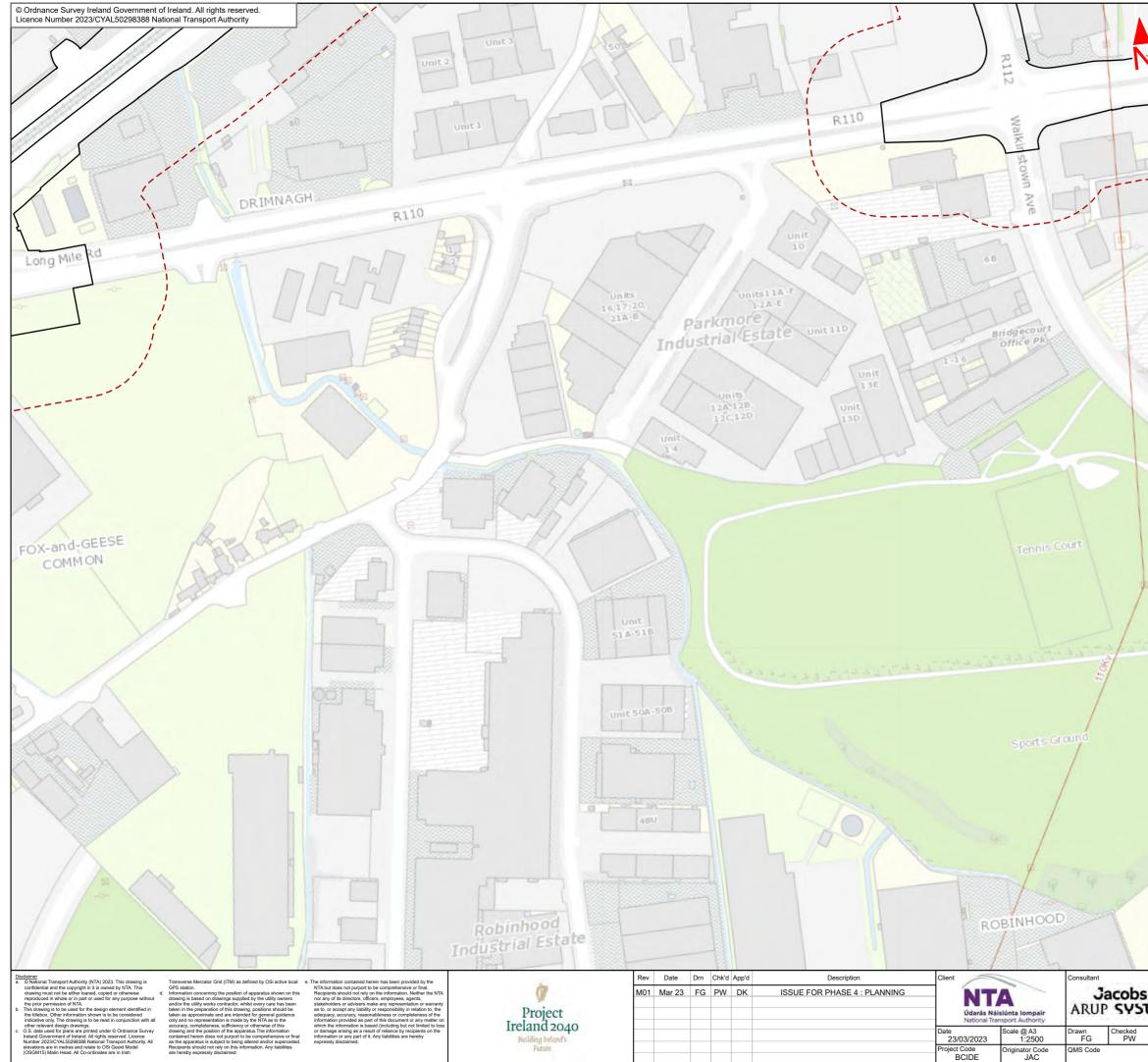
11	Chapelizod Telandbridge
	Chapelizod Islandbridge Ballyfermot Kilmainham
	wn Inchicore Dominiarn
	The street Bing bell that Hadolds
	n dalkin Rathgar
/ /	N7 Free burn Kimmage
/	mount
/	sw ood Kilnamana h Templeogue
	III N81 Tallaght
	Finduse Knocklyon
	Firhouse Knocklyon Edmondstown B
X	Legend :
15	Tallaght / Clondalkin to City Centre Core Bus Corridor Scheme
	50m Study Area
$\times$	
~	
1	
1	
1	
/	
A	
X-and-COMM	
0	
2	
ZA	This drawing is not to be used in whole or in part other than for the intended purpose and project as defined on this drawing. Contains Irish Public Sector Data licensed under a Creative Commons Attribution 4.0 International (CC BY 4.0) licence
Y.	0 25 50 75 100 125 m
	BAR SCALE
IN	Programme Title BUSCONNECTS DUBLIN
TrA	CORE BUS CORRIDORS INFRASTRUCTURE WORKS Drawing Title
Approved	Tallaght/Clondalkin to City Centre Core Bus Corridor Scheme Figure 16.1 Architectural Heritage
DK	

			•
BCIDE-JAC-ENV AH-0809 XX 00-DR-GG-0024	24 of 27	A	M01
	Sheet Number		Rev

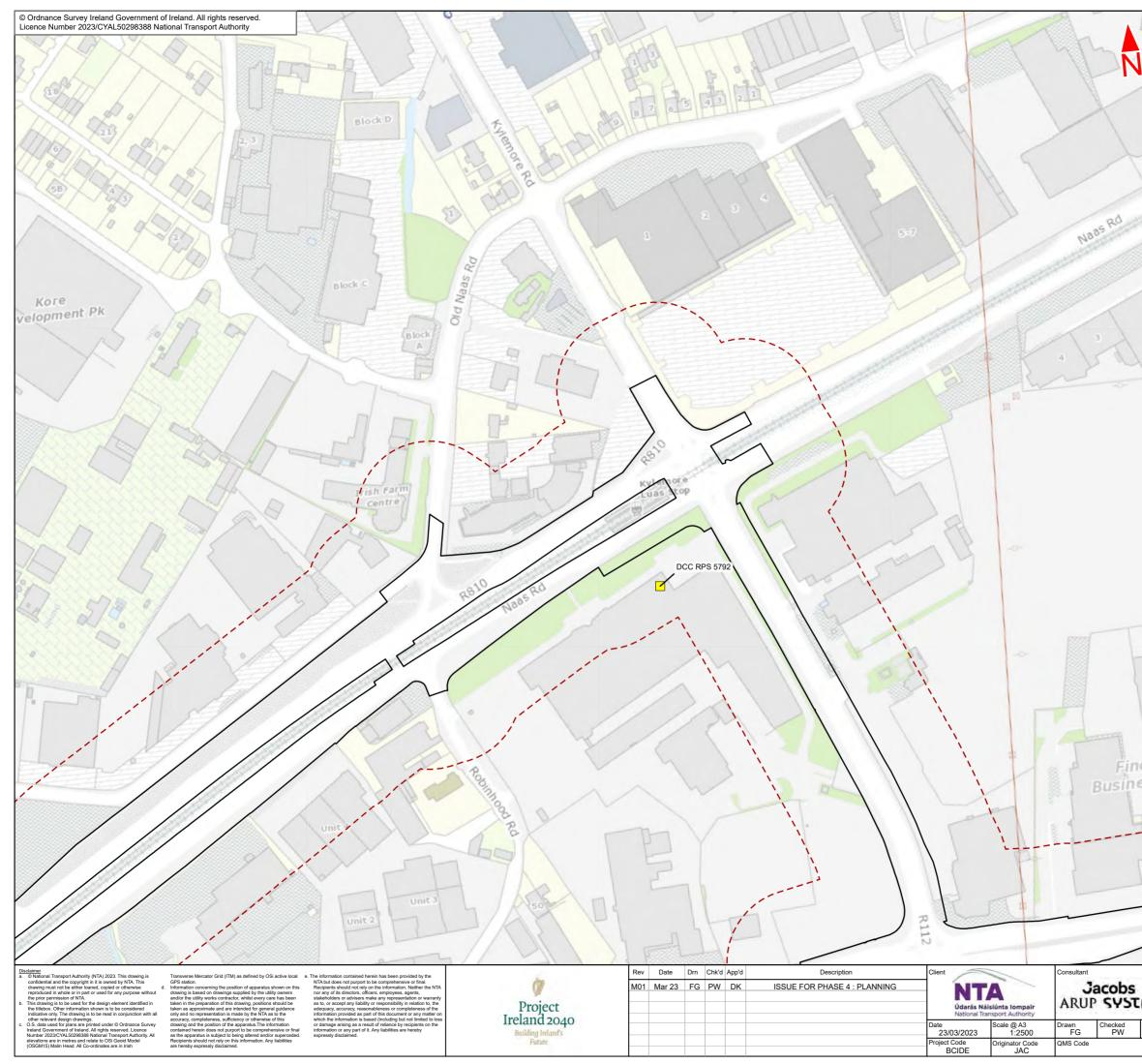
QMS Code

Driginator Code JAC

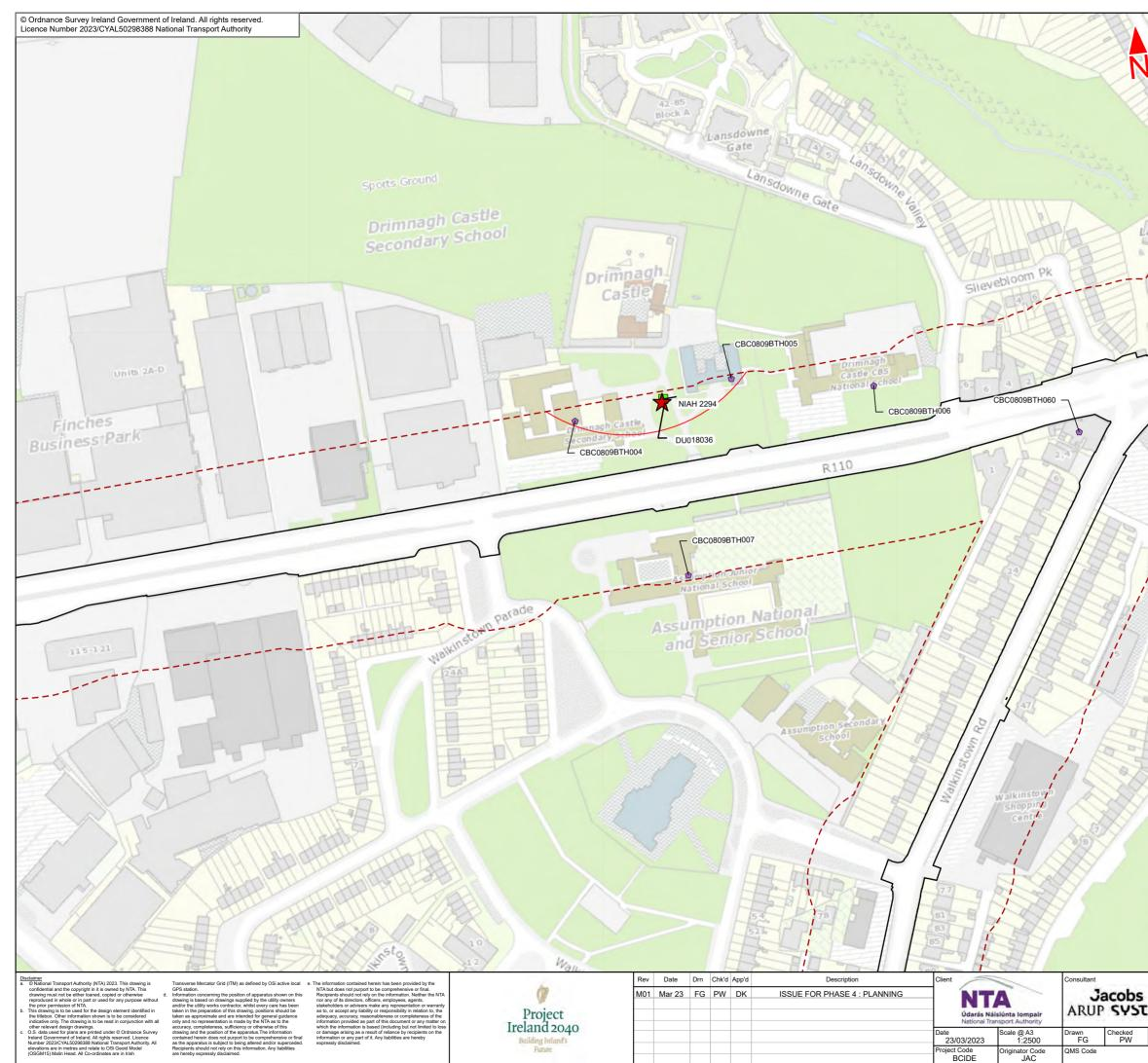
ect Code BCIDE



	<form><form></form></form>
	Programme Title BUSCONNECTS DUBLIN
C	BUSCONNECTS DUBLIN CORE BUS CORRIDORS INFRASTRUCTURE WORKS
TCO	Drawing Title
Tra	Tallaght/Clondalkin to City Centre Core Bus Corridor Scheme Figure 16.1
Approved	Figure 16.1 Architectural Heritage
DK	Drawing File Name Sheet Number Status Rev
	BCIDE-JAC-ENV_AH-0809_XX_00-DR-GG-0025 25 of 27 A M01



1º R810	Chap elized       Islan doridge         Ballyterm ot       Kilm ainh am         Inchicore       Dufninger         Indalkin       Templecogue         Indalkin       Ballyboden         Indalkin       Ballyboden         Edmondstown       Ballyboden
2	Iallaght / Clondalkin to City Centre Core Bus Corridor Scheme
/	50m Study Area
11	Record of Protected Structures
ches esstPa	
Ţ	This drawing is not to be used in whole or in part other than for the intended purpose and project as defined on this drawing. Contains Irish Public Sector Data licensed under a Creative Commons Attribution 4.0 International (CC BY 4.0) licence
	0 25 50 75 100 125 m
_	BAR SCALE
	Programme Title BUSCONNECTS DUBLIN CORE BUS CORRIDORS INFRASTRUCTURE WORKS
ITA	Drawing Title Tallaght/Clondalkin to City Centre Core Bus Corridor Scheme Figure 16.1
Approved DK	Architectural Heritage
	Drawing File Name BCIDE-14C-ENV_4H-0809_XX_00-DR-CC-0026_26.6f.27A



and sdo	Chapelized Estandbridge Dubli Ballytermot Kilm ainh am Inchicor e Dominium n Hebel Chapelized Ballyter Rathfarnham Kilmange Mount Kilmannam K
Block	Tallaght / Clondalkin to City Centre Core Bus Corridor
11ª	Scheme 50m Study Area
d	Architectural Heritage Sites
	RMP/SMR Sites
1	RMP/SMR Zone of Archaeological Potential
12	NIAH Garden Survey - Designed Landscape
YT	
Lt	
X	
10	
4	
5	
HAT	
H	
H	
田	
FE	
VE	
F	
E	
H	This drawing is not to be used in whole or in part other than for the intended purpose and project as defined on this drawing. Contains Irish Public Sector Data licensed
一样	under a Creative Commons Attribution 4.0 International (CC BY 4.0) licence 0 25 50 75 100 125 m
#	
F-7.5	BAR SCALE
	Programme Title BUSCONNECTS DUBLIN CORE BUS CORRIDORS INFRASTRUCTURE WORKS
ITA	Drawing Title Tallaght/Clondalkin to City Centre Core Bus Corridor Scheme
Approved DK	Figure 16.1 Architectural Heritage

Drawing File Name Sheet Number Status Rev BCIDE-JAC-ENV_AH-0809_XX_00-DR-GG-0027 A M01