Chapter 17 Landscape and Visual





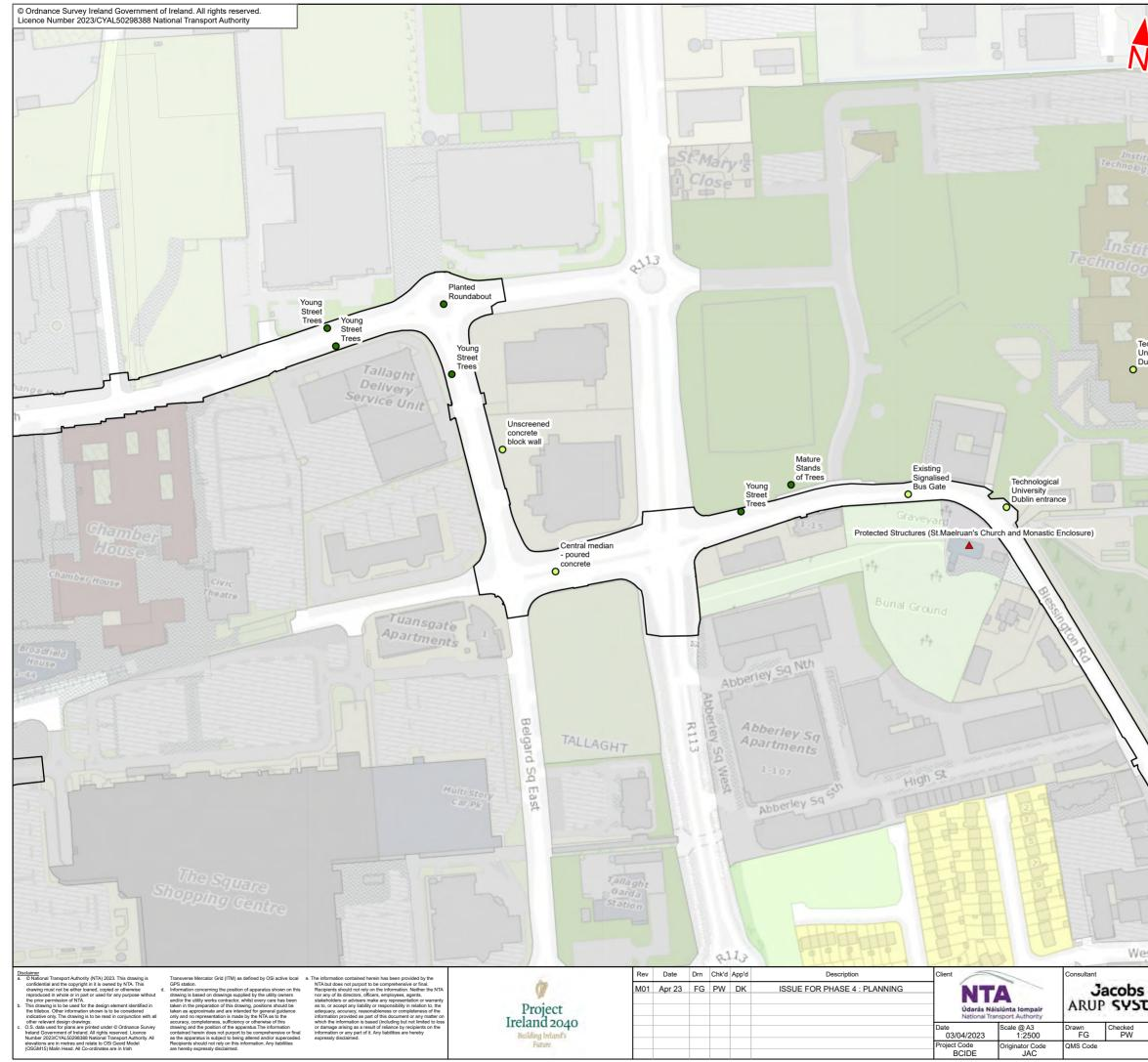
17.1Landscape (Townscape)& Visual Impact



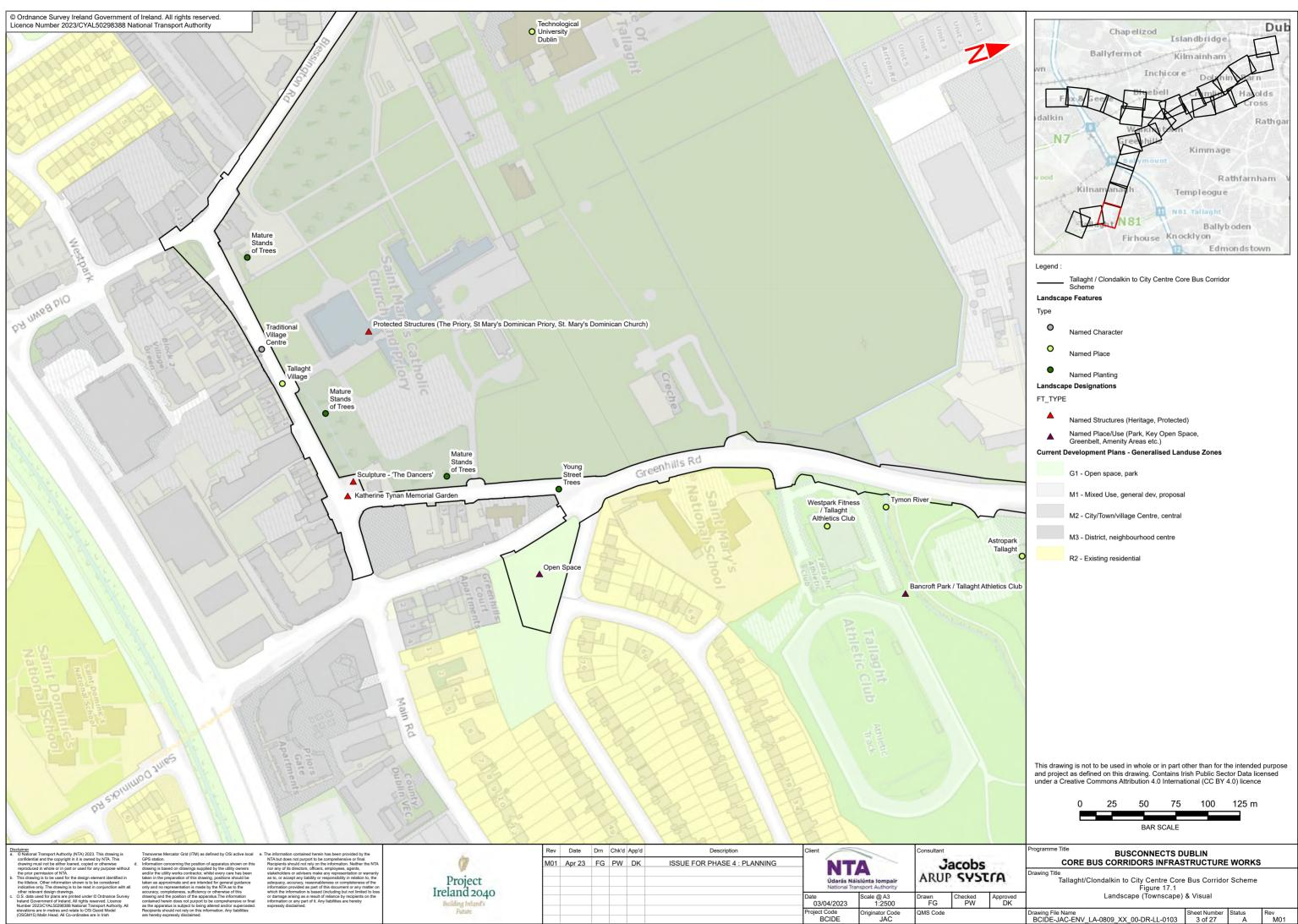




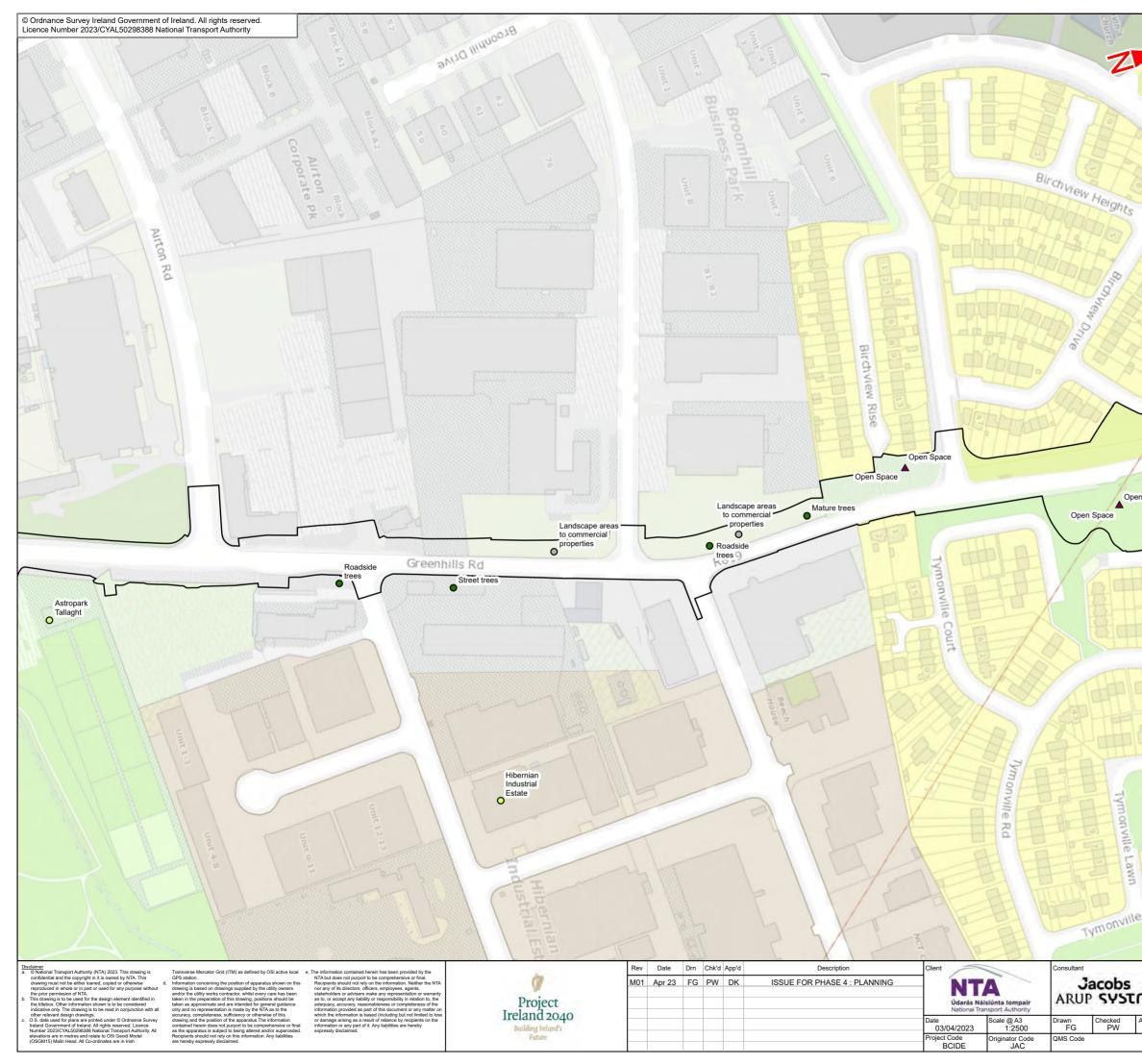
| L AV | Chap elizod Dub Ballyferm ot Kilm ainh am Inchicor e Deministrarin Fx street Bell of the b |
|---------------|---|
| | Image: Constraint of the second se |
| 1 | Landscape Features Type Named Character Named Planting Landscape Designations FT_TYPE Named Place/Use (Park, Key Open Space, |
| 0 | Greenbelt, Amenity Areas etc.) Current Development Plans - Generalised Landuse Zones G1 - Open space, park M1 - Mixed Use, general dev, proposal M2 - City/Town/village Centre, central R2 - Existing residential |
| / / | |
| | |
| | This drawing is not to be used in whole or in part other than for the intended purpose and project as defined on this drawing. Contains Irish Public Sector Data licensed under a Creative Commons Attribution 4.0 International (CC BY 4.0) licence |
| ~ | 0 25 50 75 100 125 m BAR SCALE |
| A | Programme litte BUSCONNECTS DUBLIN CORE BUS CORRIDORS INFRASTRUCTURE WORKS Drawing Title Tallaght/Clondalkin to City Centre Core Bus Corridor Scheme |
| pproved DK | Figure 17.1 Landscape (Townscape) & Visual |
| | Drawing File Name Sheet Number Status Rev BCIDE-JAC-ENV_LA-0809_XX_00-DR-LL-0101 1 of 27 A M01 |



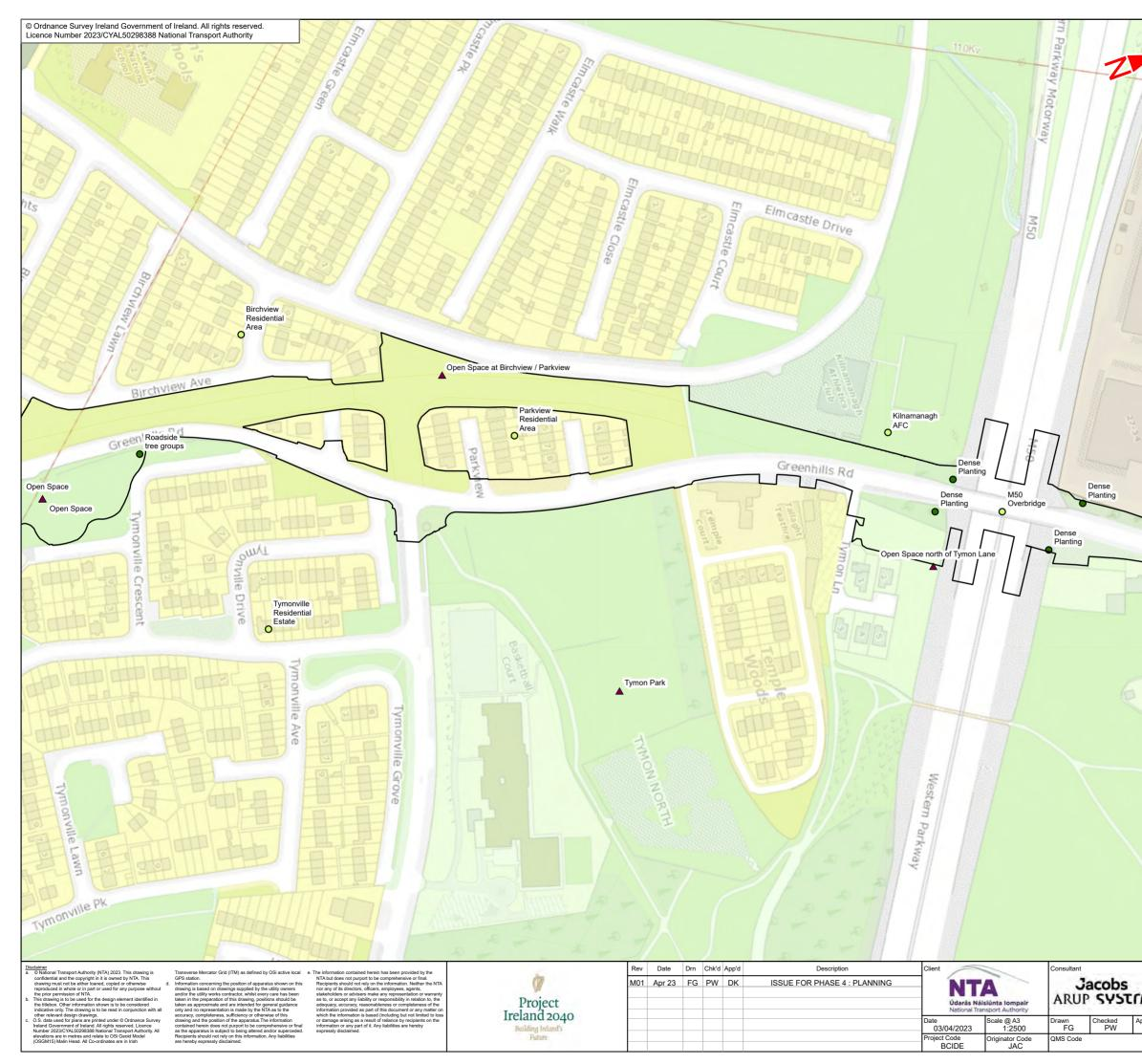
| tute of av Tallaghi tute O Dy Tal | Chapelizod Dub Ballyfermot Kilmainham Inchicore Dolmin Jarn Fires Centre Bell Communication dalkin Present Coss dalkin Rathgar N7 Recent Kilmana N7 Recent Kilmana N7 Recent Kilmana Rathfarnham Kilmana Kilmananah Templeogue Kilmananah Ballyboden Firhouse Knocklyon D Edmondstown |
|--|--|
| - | Legend : |
| | Tallaght / Clondalkin to City Centre Core Bus Corridor |
| | Scheme Landscape Features |
| echnological Iniversity | Туре |
| ublin | 9 |
| - | Named Place |
| 1 | Named Planting |
| | Landscape Designations |
| | FT_TYPE |
| | Named Structures (Heritage, Protected) |
| | Current Development Plans - Generalised Landuse Zones |
| | G1 - Open space, park |
| - 37 | |
| | M1 - Mixed Use, general dev, proposal |
| | M2 - City/Town/village Centre, central |
| | R2 - Existing residential |
| | |
| 9 | |
| 4 | |
| 9 4 | |
| 1 | |
| Q 10 | |
| 1 " | |
| 6 1 | |
| X Y | |
| | |
| 5 | |
| | |
| 71 | |
| 1 | |
| 1-10 | |
| | |
| - | This descript is not to be used in whole or in next other than far the intended summary |
| 3 | This drawing is not to be used in whole or in part other than for the intended purpose and project as defined on this drawing. Contains Irish Public Sector Data licensed under a Creative Common Attribution 4.0 International (CC RY 4.0) licensed |
| T | under a Creative Commons Attribution 4.0 International (CC BY 4.0) licence |
| 1 | 0 25 50 75 100 125 m |
| | |
| estpark | BAR SCALE |
| | Programme Title BUSCONNECTS DUBLIN |
| 1.1 | CORE BUS CORRIDORS INFRASTRUCTURE WORKS Drawing Title |
| TIA | Tallaght/Clondalkin to City Centre Core Bus Corridor Scheme Figure 17.1 |
| Approved DK | Landscape (Townscape) & Visual |
| | Drawing File Name BCIDE-IAC-ENV A-0809 XX 00-DR-I I-0102 2 of 27 A M01 |



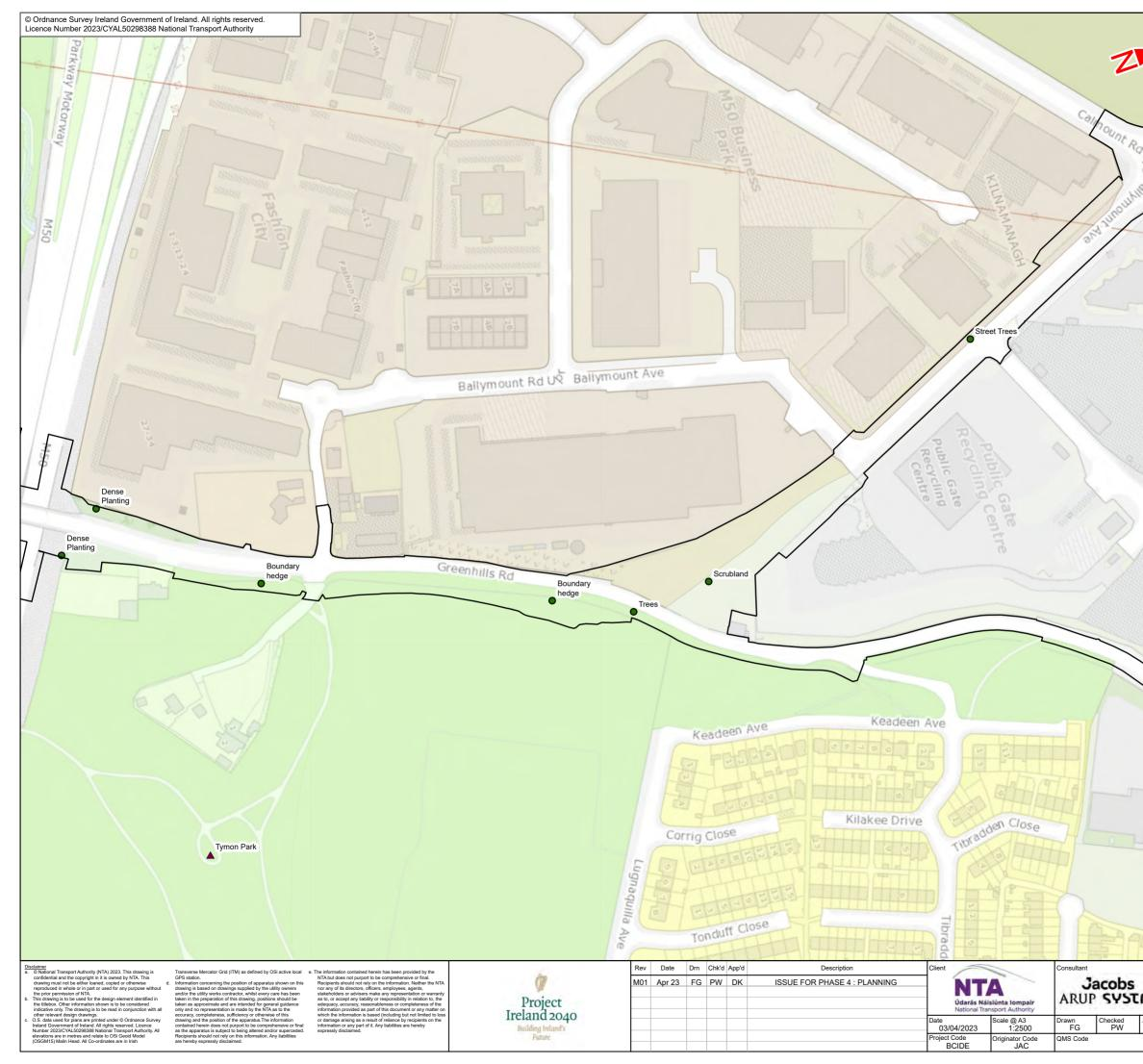
| 1100 | Date | Dill | GIIKU | App a | Description | Cilent | | |
|------|--------|------|-------|-------|------------------------------|-----------------------|--|----------|
| M01 | Apr 23 | FG | PW | DK | ISSUE FOR PHASE 4 : PLANNING | - N | TA | / |
| | | | | | | | rás Náisiúnta Iom onal Transport Auth | |
| | | | | | | Date 03/04/20 | Scale @ A 1:25 | |
| | | | | | | Project Code BCIDE | | Co AC |



| THERE AND IN A | Chapelizod Dub Ballyfermot Kilmainham Inchicor e Dominicurin Freebell Commune dalkin Venebell Commune dalkin Venebell Commune Haolds Cross dalkin Venebell Commune Haolds Cross Rathgar Kilmannan Kimmage Rathfarnham V Templeogue Ballyboden Fir house Knocklyon |
|----------------|---|
| P | Legend : |
| 2/3 | Tallaght / Clondalkin to City Centre Core Bus Corridor Scheme |
| XX | Landscape Features |
| 5 | Туре |
| S | Named Character |
| 5 | 0 |
| 1 | Named Place |
| | Named Planting |
| 1 | Landscape Designations |
| 1 | FT_TYPE |
| | ▲ Named Place/Use (Park, Key Open Space, Greenbelt, Amenity Areas etc.) |
| en Space | Current Development Plans - Generalised Landuse Zones |
| | C2.1 - Industrial, enterprise, employment |
| | |
| | G1 - Open space, park |
| The | M1 - Mixed Use, general dev, proposal |
| tH: | M3 - District, neighbourhood centre |
| 1- | |
| In ta | R2 - Existing residential |
| +17 | |
| 1.1.171 | |
| | |
| 44 | |
| | |
| | |
| | |
| | |
| | |
| - | |
| 0 | This drawing is not to be used in whole or in part other than for the intended purpose |
| P | and project as defined on this drawing. Contains Irish Public Sector Data licensed under a Creative Commons Attribution 4.0 International (CC BY 4.0) licence |
| | |
| e PK | 0 25 50 75 100 125 m |
| - | BAR SCALE |
| | |
| | Programme Title BUSCONNECTS DUBLIN |
| | CORE BUS CORRIDORS INFRASTRUCTURE WORKS Drawing Title |
| ſA | Tallaght/Clondalkin to City Centre Core Bus Corridor Scheme Figure 17.1 |
| Approved DK | Landscape (Townscape) & Visual |
| | Drawing File Name Sheet Number Status Rev BCIDE-JAC-ENV LA-0809 XX 00-DR-LL-0104 4 of 27 A M01 |
| | |



| En protest | Chap elizod Dub Ballytermot Kilmainham Inchicor e Dub dalkin Inchicor e Jallytermot Ballytermot Kilmainham Holdstage dalkin Firhouse No Ballytermot Kilmainham Rathgar No Rathfarnham Templeogue Ballyboden Kilman distage Ballyboden Ballyboden Edmondstown |
|-------------------|--|
| References | Scheme Landscape Features |
| and a | Туре |
| | O Named Place |
| | Named Planting Landscape Designations FT_TYPE |
| | Named Place/Use (Park, Key Open Space, Greenbelt, Amenity Areas etc.) |
| | Current Development Plans - Generalised Landuse Zones |
| | C2.1 - Industrial, enterprise, employment |
| | G1 - Open space, park |
| - | M3 - District, neighbourhood centre |
| | R2 - Existing residential |
| | |
| a la | |
| | |
| | This drawing is not to be used in whole or in part other than for the intended purpose and project as defined on this drawing. Contains Irish Public Sector Data licensed under a Creative Commons Attribution 4.0 International (CC BY 4.0) licence |
| $\langle \rangle$ | 0 25 50 75 100 125 m |
| | BAR SCALE |
| | Programme Title BUSCONNECTS DUBLIN |
| A | CORE BUS CORRIDORS INFRASTRUCTURE WORKS Drawing Title Tallaght/Clondalkin to City Centre Core Bus Corridor Scheme |
| pproved | Figure 17.1 Landscape (Townscape) & Visual |
| DK | Drawing File Name Sheet Number Status Rev BCIDE-JAC-ENV_LA-0809_XX_00-DR-LL-0105 5 of 27 A M01 |

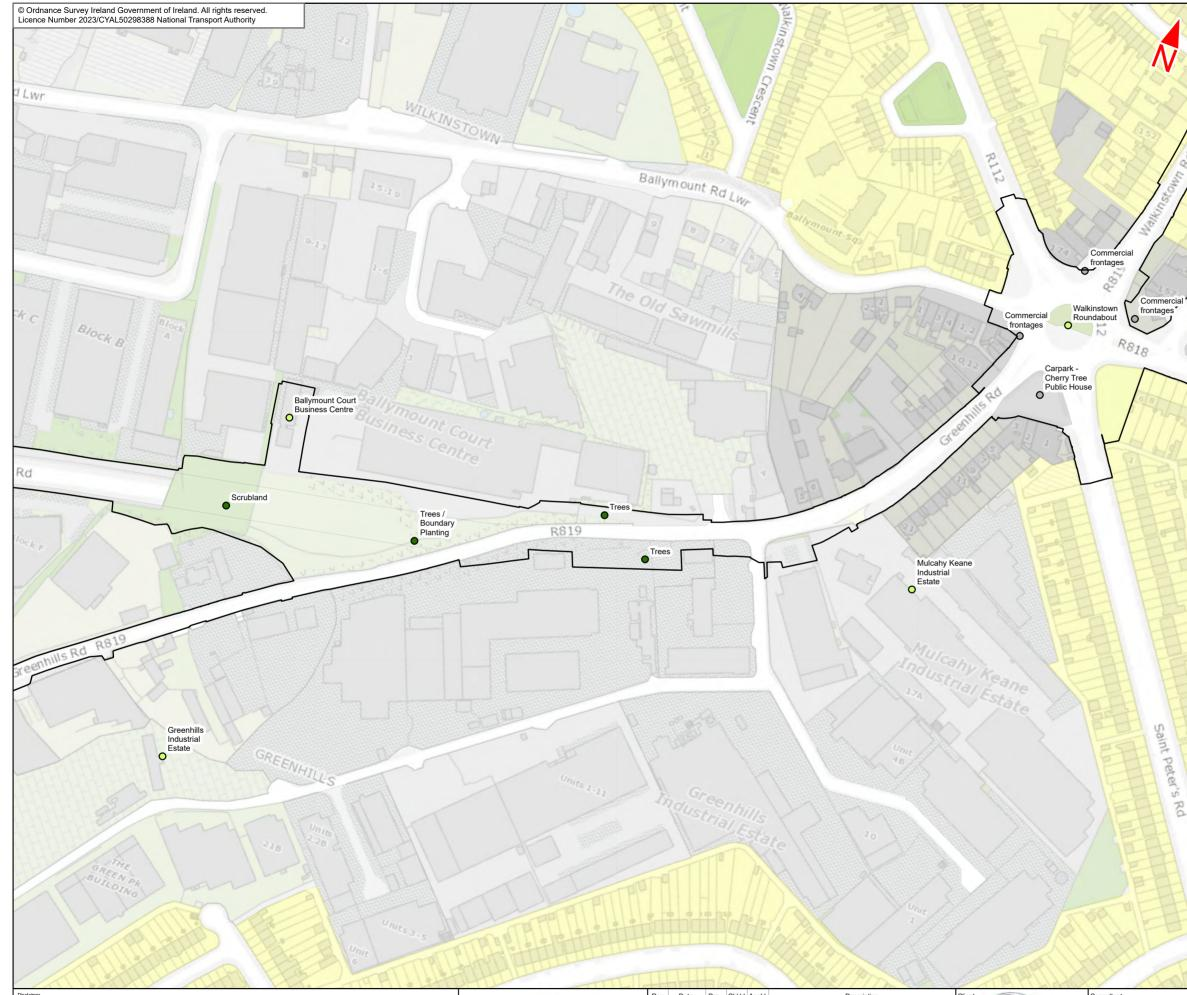


| Bally D | Chapelizod Dub Islandbridge Ballyfermot Kilmainham Inchicor e Dominikarin Free bell Angel Haolids Cross dalkin Verter Market dalkin Verter Market Rathgar N7 Verter Market Rathgar Kilmannan Kilmanan V Templeogue Kilnannan Market Firhouse Knocklyon Ballyboden Firhouse Knocklyon |
|----------------|---|
| | Lumonus town |
| | Legend : Tallaght / Clondalkin to City Centre Core Bus Corridor Scheme Landscape Features Type Named Planting Landscape Designations |
| | FT_TYPE Image: A start of the s |
| | C2.1 - Industrial, enterprise, employment |
| | G1 - Open space, park |
| 10 | |
| 6 | M1 - Mixed Use, general dev, proposal |
| 1000 | R2 - Existing residential |
| 65 | |
| | |
| | |
| | |
| | |
| 5 | |
| ~ | |
| | |
| | |
| | |
| | |
| | |
| - | |
| | |
| - | |
| 10 | |
| | This drawing is not to be used in whole or in part other than for the intended purpose and project as defined on this drawing. Contains Irish Public Sector Data licensed under a Creative Commons Attribution 4.0 International (CC BY 4.0) licence |
| | 0 25 50 75 100 125 m |
| | |
| 411 | BAR SCALE |
| | |
| rA | CORE BUS CORRIDORS INFRASTRUCTURE WORKS Drawing Title Title activities to Other Ocean Date Operations Operations |
| ora inte | Tallaght/Clondalkin to City Centre Core Bus Corridor Scheme Figure 17.1 |
| Approved DK | Landscape (Townscape) & Visual |
| | Drawing File Name Sheet Number Status Rev |



| 8 | Chapelizod Dub Ballyfermot Kilmainham Inchicor e Dominicurin Free bell I mark Haolds ross dalkin Vice Free Bell I mark Haolds ross dalkin Vice Free Bell I mark Haolds Rathgan Rathfarnham V Templeogue Kilnandan I Firhouse Knocklyon Edmondstown |
|----------------|---|
| 7 | Legend : Tallaght / Clondalkin to City Centre Core Bus Corridor Scheme Landscape Features |
| | Туре |
| - A | Named Place |
| 1 | Named Planting Current Development Plans - Generalised Landuse Zones |
| RO | C2.1 - Industrial, enterprise, employment |
| | G1 - Open space, park |
| | M1 - Mixed Use, general dev, proposal |
| | R2 - Existing residential |
| | |
| Jumbaspe | This drawing is not to be used in whole or in part other than for the intended purpose and project as defined on this drawing. Contains Irish Public Sector Data licensed under a Creative Commons Attribution 4.0 International (CC BY 4.0) licence |
| Jun | 0 25 50 75 100 125 m |
| X | BAR SCALE |
| | Programme Title BUSCONNECTS DUBLIN CORE BUS CORRIDORS INFRASTRUCTURE WORKS |
| An | Drawing Title Tallaght/Clondalkin to City Centre Core Bus Corridor Scheme Figure 17.1 Landscape (Townscape) & Visual |
| Approved DK | Drawing File Name Sheet Number Status Rev |

| BOIDE-0A0-EINV_EA-0003_XX_00-DIX-EE-0107 | 10121 | | IVIOI |
|--|--------------|--------|-------|
| BCIDE-JAC-ENV LA-0809 XX 00-DR-LL-0107 | 7 of 27 | Δ | M01 |
| Drawing File Name | Sheet Number | Status | Rev |



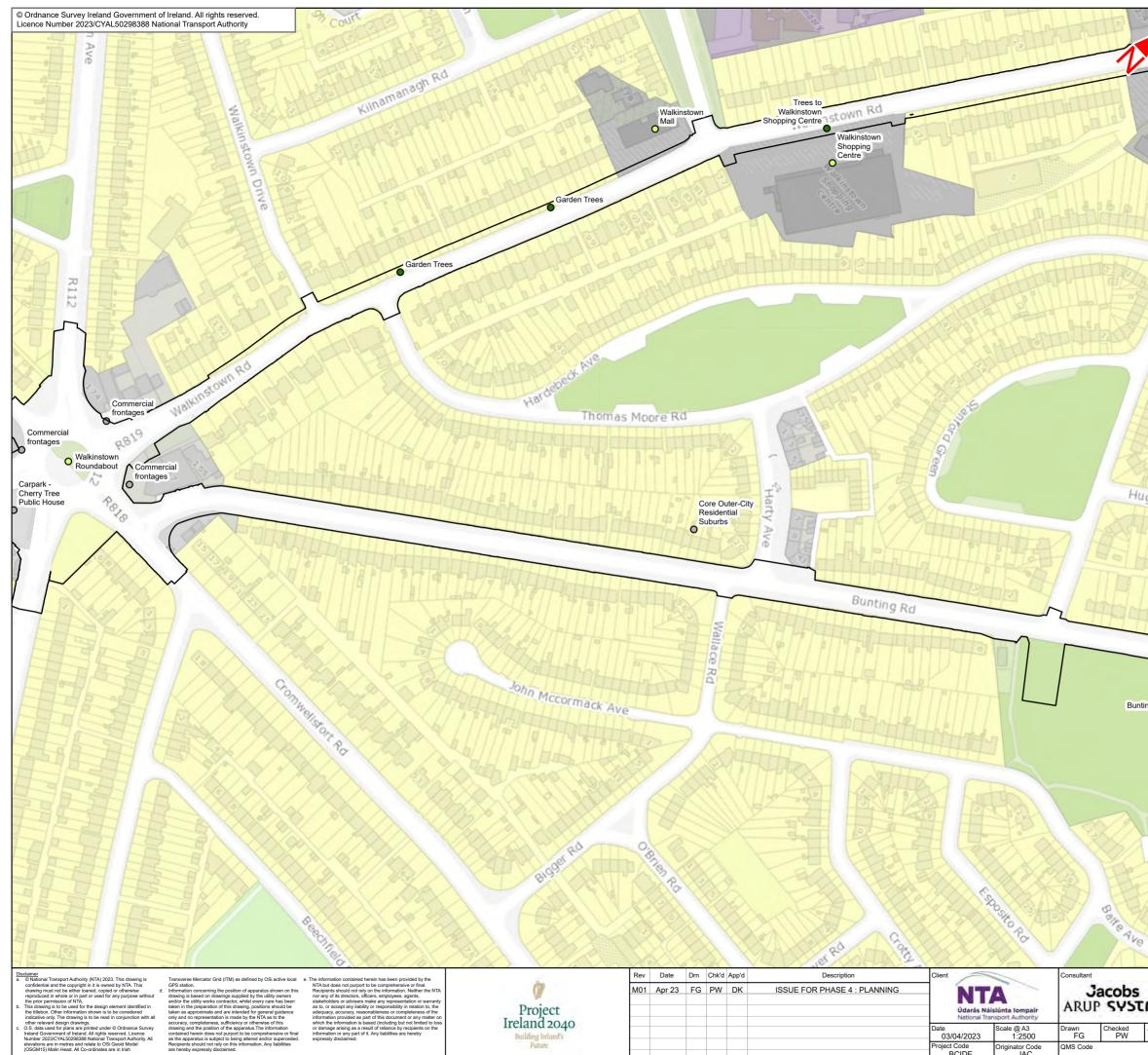
Disclaimer a. © National Transport Authority (NTA) 2023. This drawing is confidential and the copyright in it is owned by NTA. This drawing must not be either loaned, copied or otherwise reproduced in whole or in part or used for any purpose withw ed for the design nction with all other r O.S. da vings. e printed under © Ordnance Survey and. All rights reserved. Licence 388 National Transport Authority. All di relate to OSi Geoid Model Co-ordinates are in Irish Ireland Go Number 20 elevations (OSGM15)

Transverse Mercator Grid (ITM) as defined by OSi active local e. The information contained herein has been pro GPS station. NTA but does not purport to be comprehensi coming the position of apparatus shown on this of on drawings supplied by the utility owners works contractor, whilst every care has been paration of this drawing, positions should be winate and are intended for general guidance resentation in anale by the NTA as to the leteness, utiliciancy or otherwise of this position of the apparatus. The information fer Leasuft.
Information cordination cordination cordination cordination cordination cordination cordination (1998) and the prepit taken as approximely and no represerved, complet drawing and the pt contained herein dk as the apparatus is Recipients should not are hereby expressival are hereby expressival cordination (1998).

The information contained herein has been provided by th NTb but does not purport to be comprehensive of final. Recipients should not rely on the information. Neither th nor any of dis discost, officans, empresentiation or wa statishtidens or advises in native any impresentiation or wa adequaya, accuracy, reasonableres or completeness information provided as part of this document or any ma which the information is based (noticing) but not timed or damage arising as a result of relance by recipients or information any part of I. Any isolatilies are hereby

| | Rev | Date | Drn | Chk'd | App'd | Description | Client | - | | Consultant | | |
|------------------------------------|-----|--------|-----|-------|-------|------------------------------|-----------------|--|----------------------|-------------|---------------|----|
| Ø | M01 | Apr 23 | FG | PW | DK | ISSUE FOR PHASE 4 : PLANNING | NTA | | Jacobs | | | |
| Project | | | | | | | | Údarás Náislúnta Iompair National Transport Authority | | ARUP SYSTE | | |
| Ireland 2040 Building Ireland's | | | | | | | Date 03/0 | 4/2023 | Scale @ A3 1:2500 | Drawn FG | Checked PW | Ap |
| Future | | | - | | | | Project C BC | ct Code Originator Code JAC | | QMS Code | | |

| | Chapelizod Dub Ballyferm ot Kilm ainh am Inchicor e Dominicur n Free Bell Chapelizon Haolds Cross dalkin D Wink Vinn Rathgar N7 Free Mark Vinn Rathfarnham V Fermional Rathfarnham V Fermional Ballyboden Fir house Rocklyon D Edmondstown |
|-----------------|---|
| cial | Legend : |
| s | Tallaght / Clondalkin to City Centre Core Bus Corridor |
| 1 | Scheme |
| 14 | Landscape Features |
| | Туре |
| - | 0 |
| 1 | Named Character |
| 441 | O Named Place |
| Parto | |
| H 1X | Named Planting Current Development Plans - Generalised Landuse Zones |
| LIFE | |
| | G5 - Mixed/general 'green'/recreation/conservation |
| | M1 - Mixed Use, general dev, proposal |
| | M3 - District, neighbourhood centre |
| the | |
| TE | R2 - Existing residential |
| The sector's Rd | This drawing is not to be used in whole or in part other than for the intended purpose and project as defined on this drawing. Contains Irish Public Sector Data licensed under a Creative Commons Attribution 4.0 International (CC BY 4.0) licence $0 25 \\ 0 \\ 0 \\ 0 \\ 0 \\ 0 \\ 0 \\ 0 \\ 0 \\ 0 \\ $ |
| 2311 | Programme Title BUSCONNECTS DUBLIN |
| | CORE BUS CORRIDORS INFRASTRUCTURE WORKS Drawing Title |
| | Tallaght/Clondalkin to City Centre Core Bus Corridor Scheme Figure 17.1 |
| Approved DK | Landscape (Townscape) & Visual |
| | Drawing File Name Sheet Number Status Rev BCIDE-JAC-ENV_LA-0809_XX_00-DR-LL-0108 8 of 27 A M01 |

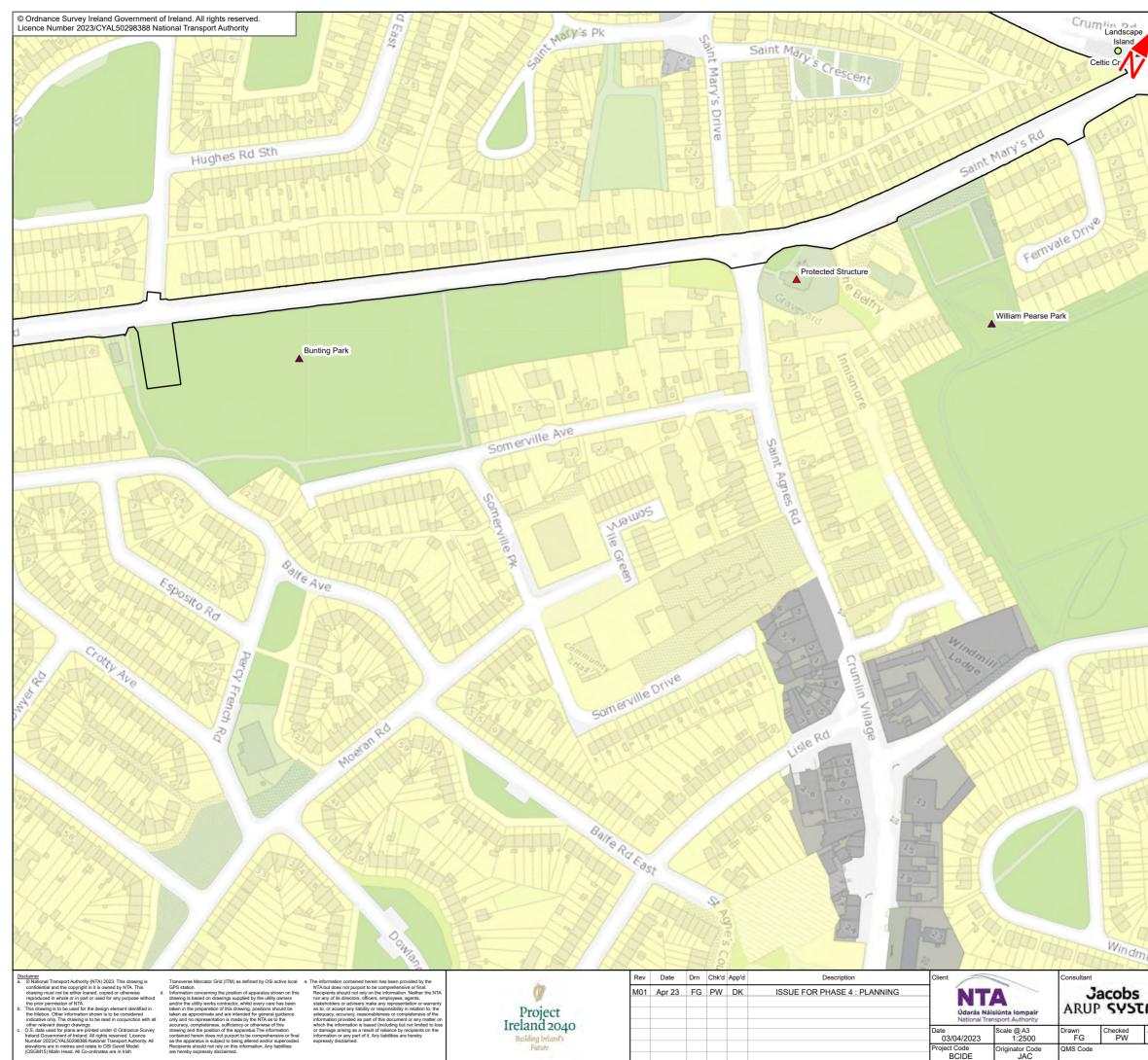


| Feid Aghes R | Image: Section of the sec |
|----------------|---|
| Tutt | G5 - Mixed/general 'green'/recreation/conservation |
| | M3 - District, neighbourhood centre |
| ATT | M5 - Other mix of uses |
| 44 | R2 - Existing residential |
| | S5 - Mixed/general community services/facilities |
| ng Park | |
| THE REAL | This drawing is not to be used in whole or in part other than for the intended purpose and project as defined on this drawing. Contains Irish Public Sector Data licensed under a Creative Commons Attribution 4.0 International (CC BY 4.0) licence |
| AD | 0 25 50 75 100 125 m |
| X | BAR SCALE |
| 11 | Programme Title BUSCONNECTS DUBLIN CORE BUS CORRIDORS INFRASTRUCTURE WORKS |
| ſA | Drawing Title Tallaght/Clondalkin to City Centre Core Bus Corridor Scheme Figure 17.1 |
| Approved DK | Landscape (Townscape) & Visual |

| BCIDE-JAC-ENV LA-0809 XX 00-DR-LL-0109 | 9 of 27 | A | M01 |
|--|--------------|--------|-----|
| Drawing File Name | Sheet Number | Status | Rev |

Driginator Code JAC

ect Code BCIDE

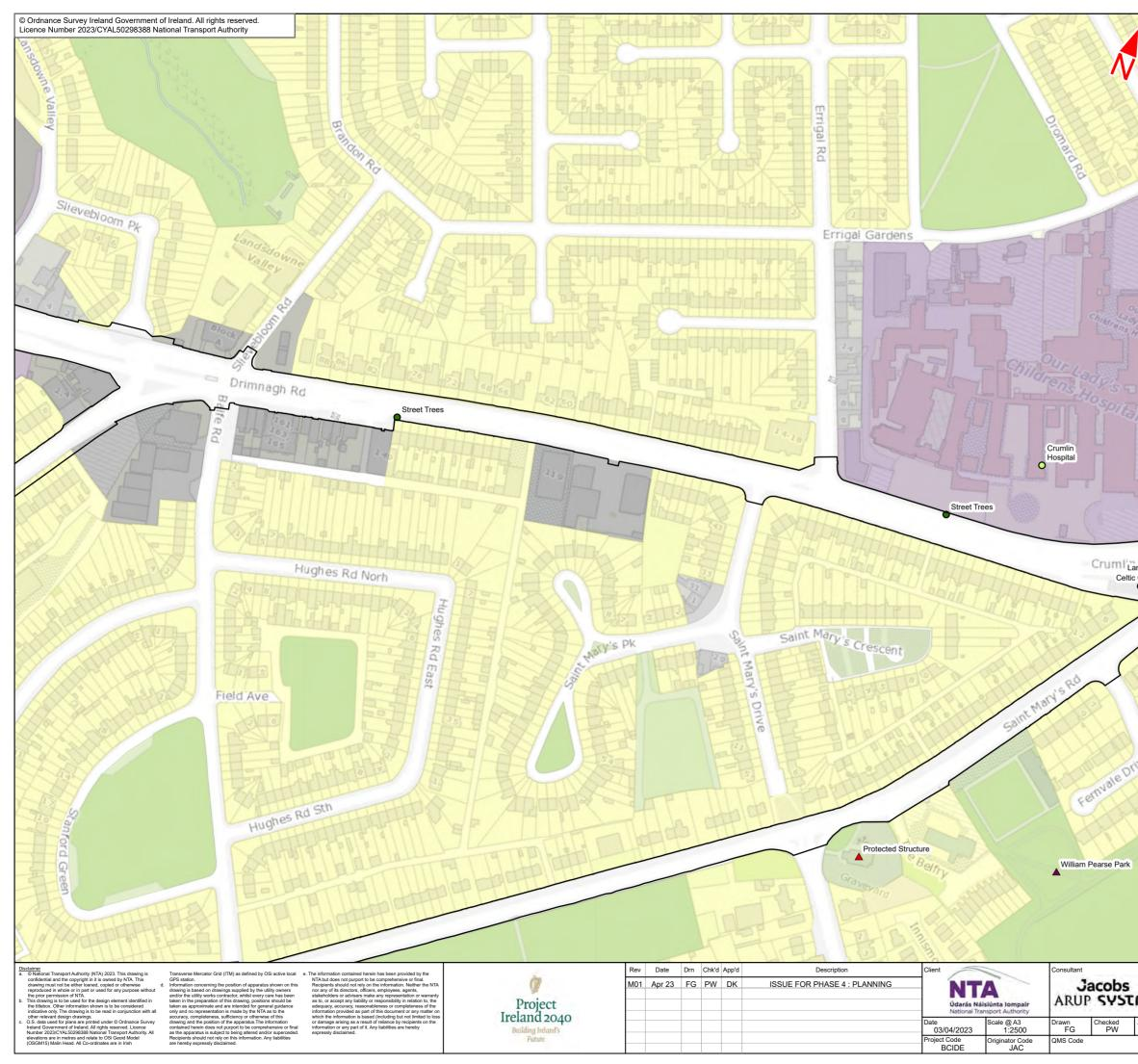


| R Lagarda | Chap elizod Islandbridge Ballyterm ot Inchicor e Dub Kilmainham Inchicor e Dub Hadids Rathgar Rathgar Rathfarnham Templeogue Rathfarnham Templeogue Rathfarnham Templeogue Rathfarnham Templeogue Rathfarnham Templeogue Rathfarnham Templeogue Rathfarnham Templeogue |
|-----------|--|
| | Scheme |
| | Landscape Features |
| | Туре |
| | O Named Place |
| | Landscape Designations |
| | FT_TYPE |
| | Named Structures (Heritage, Protected) |
| | Named Place/Use (Park, Key Open Space, |
| | Greenbelt, Amenity Areas etc.) Current Development Plans - Generalised Landuse Zones |
| | |
| | G5 - Mixed/general 'green'/recreation/conservation |
| | M3 - District, neighbourhood centre |
| | M5 - Other mix of uses |
| | R2 - Existing residential |
| | |
| | |
| | |
| | |
| HIT | |
| Test | |
| | |
| HIT | |
| 111 | |
| HET | |
| HI | |
| TH | |
| TPI41 | |
| 9111 | |
| 18 | |
| -R | |
| 0 4 | |
| | This drawing is not to be used in whole or in part other than for the intended purpose and project as defined on this drawing. Contains Irish Public Sector Data licensed |
| 1/1 | under a Creative Commons Attribution 4.0 International (CC BY 4.0) licence |
| TITT | 0 25 50 75 100 125 m |
| Atth | |
| nill Pk | BAR SCALE |
| PK | Programme Title |
| | BUSCONNECTS DUBLIN CORE BUS CORRIDORS INFRASTRUCTURE WORKS |
| ITA . | Drawing Title Tallaght/Clondalkin to City Centre Core Bus Corridor Scheme |
| Approved | Figure 17.1 Landscape (Townscape) & Visual |
| "DK | Drawing File Name Sheet Number Status Rev |
| | BCIDE-JAC-ENV_LA-0809_XX_00-DR-LL-0110 10 of 27 A M01 |

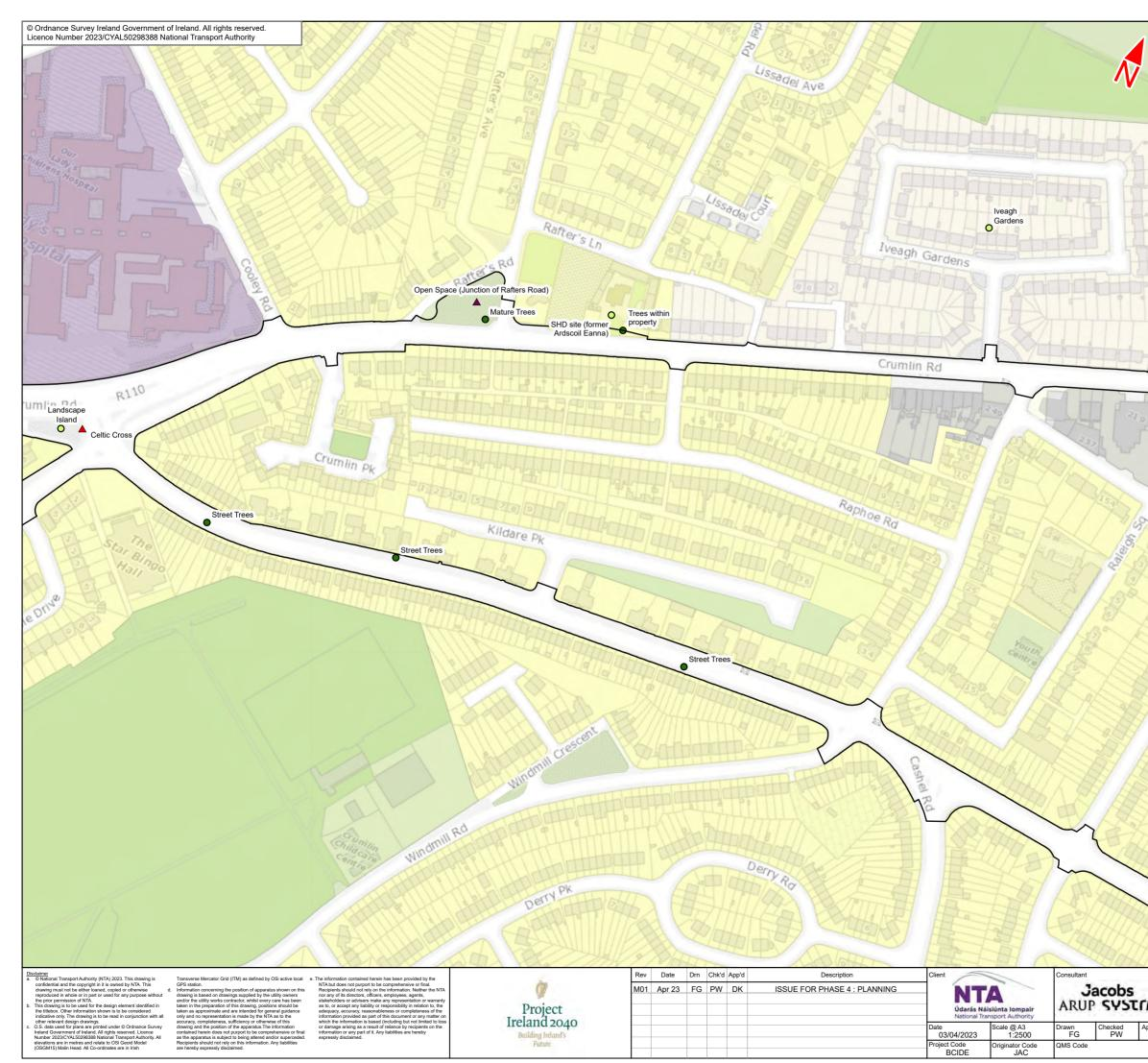
QMS Code

Driginator Code JAC

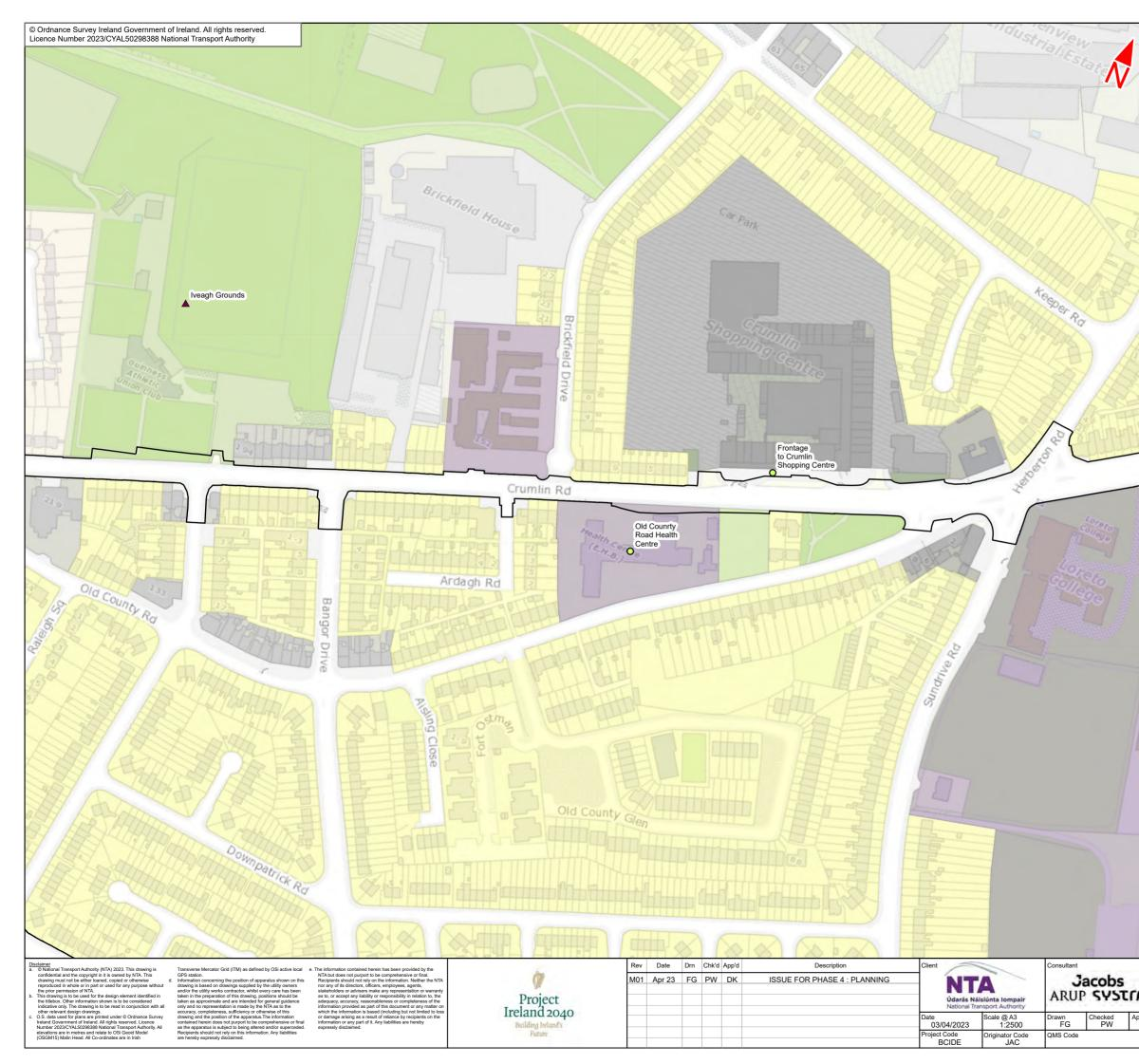
ect Code BCIDE



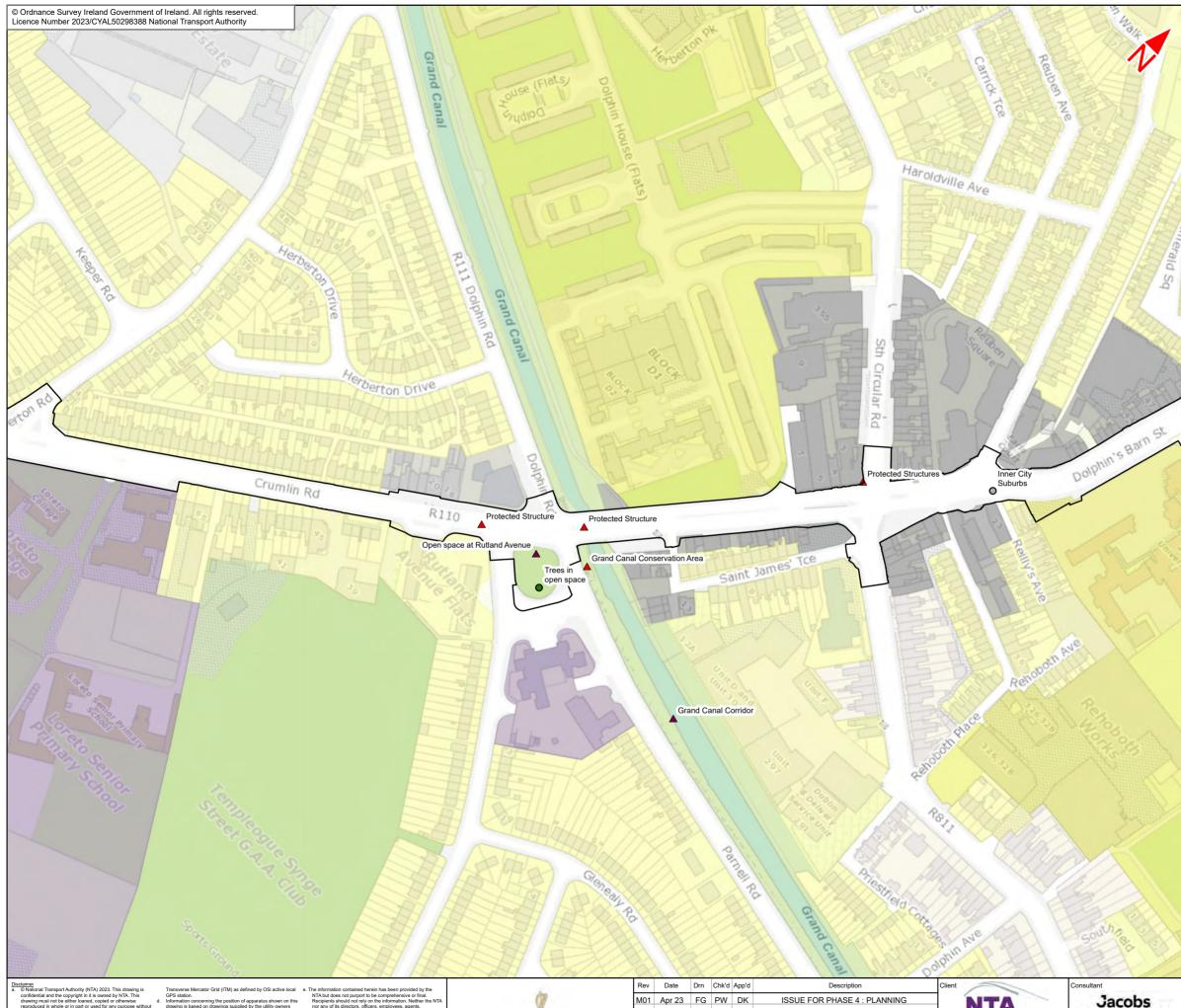
| and the second se | Chapelizod Dub Ballyfermot Kilmainham Inchicore Dominicuit n Inchicore Dominicuit n Haloids dalkin N7 Febell Haloids dalkin Kilmannan Rathgar Kilnamann Kilmannan Kilmannan K Kilnamann Kilmannan Kilmannan K Kilnamann Kilmannan Kilmannan Kilnamannan Kilmannan Kilmanna | |
|---|---|---|
| 20 | Legend : | |
| 5 | Tallaght / Clondalkin to City Centre Core Bus Corridor Scheme | |
| ospital | Landscape Features | |
| | Туре | |
| 13 | Named Place | |
| | | |
| 7/1 | Named Planting | |
| FG | Landscape Designations FT_TYPE | |
| | | |
| | Named Structures (Heritage, Protected) | |
| | Named Place/Use (Park, Key Open Space, Greenbelt, Amenity Areas etc.) | |
| 1 | Current Development Plans - Generalised Landuse Zones | |
| | G3 - Conservation, amenity or buffer space | |
| | G5 - Mixed/general 'green'/recreation/conservation | |
| D.d. | | |
| ndscape Cross | M3 - District, neighbourhood centre | |
| • | M5 - Other mix of uses | |
| / | R2 - Existing residential | |
| 0 | S5 - Mixed/general community services/facilities | |
| ET- | | |
| 12L | | |
| 1-3 | | |
| Tto | | |
| a | | |
| X | | |
| 100 | | |
| 27) | | |
| V | | |
| / | | |
| | | |
| | This drawing is not to be used in whole or in part other than for the intended purpose and project as defined on this drawing. Contains Irish Public Sector Data licensed | |
| | under a Creative Commons Attribution 4.0 International (CC BY 4.0) licence | |
| | 0 25 50 75 100 125 m | |
| | BAR SCALE | |
| | Programme Title | |
| | BUSCONNECTS DUBLIN CORE BUS CORRIDORS INFRASTRUCTURE WORKS | |
| A | Drawing Title Tallaght/Clondalkin to City Centre Core Bus Corridor Scheme | |
| Approved | Figure 17.1 Landscape (Townscape) & Visual | |
| DK | Drawing File Name Sheet Number Status Rev | - |
| | BCIDE-JAC-ENV_LA-0809_XX_00-DR-LL-0111 11 of 27 A M01 | |



| A | Chapelizod Dub Ballyfermot Kilmainham Inchicor e Dophin Mir n Fix Sheet Brebell Chromod Haolds Cross |
|---------------------|--|
| | dalkin Rathgar N7 Verkluk Vern Kilmannan Rathfarnham V Kilmannan Templeogue N81 Tailaght Ballyb oden Firhouse Knocklyon |
| | Legend : Tallaght / Clondalkin to City Centre Core Bus Corridor Scheme Landscape Features Type |
| | Named Place Named Planting Landscape Designations FT_TYPE Named Structures (Heritage, Protected) |
| A Sid Sid | Named Place/Use (Park, Key Open Space, Greenbelt, Amenity Areas etc.) Current Development Plans - Generalised Landuse Zones G5 - Mixed/general 'green'/recreation/conservation M3 - District, neighbourhood centre |
| ant - | O2 - General R2 - Existing residential S5 - Mixed/general community services/facilities |
| HII CO | |
| - Haller | |
| AN I | This drawing is not to be used in whole or in part other than for the intended purpose and project as defined on this drawing. Contains Irish Public Sector Data licensed under a Creative Commons Attribution 4.0 International (CC BY 4.0) licence |
| PP- | 0 25 50 75 100 125 m BAR SCALE |
| • | Programme Title BUSCONNECTS DUBLIN CORE BUS CORRIDORS INFRASTRUCTURE WORKS Drawing Title |
| A Approved DK | Tallaght/Clondalkin to City Centre Core Bus Corridor Scheme Figure 17.1 Landscape (Townscape) & Visual |
| DI | Drawing File Name Sheet Number Status Rev BCIDE-JAC-ENV_LA-0809_XX_00-DR-LL-0112 12 of 27 A M01 |



| | <complex-block> Image: Sector Secto</complex-block> |
|---------|--|
| | |
| | BAR SCALE |
| | Programme Title BLISCONNECTS DUBLIN |
| | BUSCONNECTS DUBLIN CORE BUS CORRIDORS INFRASTRUCTURE WORKS |
| A | Drawing Title Tallaght/Clondalkin to City Centre Core Bus Corridor Scheme |
| pproved | Figure 17.1 Landscape (Townscape) & Visual |
| DK | |
| | Drawing File Name Sheet Number Status Rev BCIDE-JAC-ENV_LA-0809_XX_00-DR-LL-0113 13 of 27 A M01 |



| © National Transport Authority (NTA) 2023. This drawing is | |
|--|--|
| confidential and the copyright in it is owned by NTA. This | |
| drawing must not be either loaned, copied or otherwise | |
| reproduced in whole or in part or used for any purpose without | |
| the prior permission of NTA. | |
| This drawing is to be used for the design element identified in | |
| the titlebox. Other information shown is to be considered | |
| indicative only. The drawing is to be read in conjunction with all | |
| other relevant design drawings. | |
| O.S. data used for plans are printed under © Ordnance Survey | |
| Ireland Government of Ireland. All rights reserved. Licence | |
| Number 2023/CYAL50298388 National Transport Authority. All | |
| elevations are in metres and relate to OSi Geoid Model | |
| (OSGM15) Malin Head. All Co-ordinates are in Irish | |
| | |

NTA but does not purport to be comp Recipients should not rely on the info nor any of its directors, officers, empl

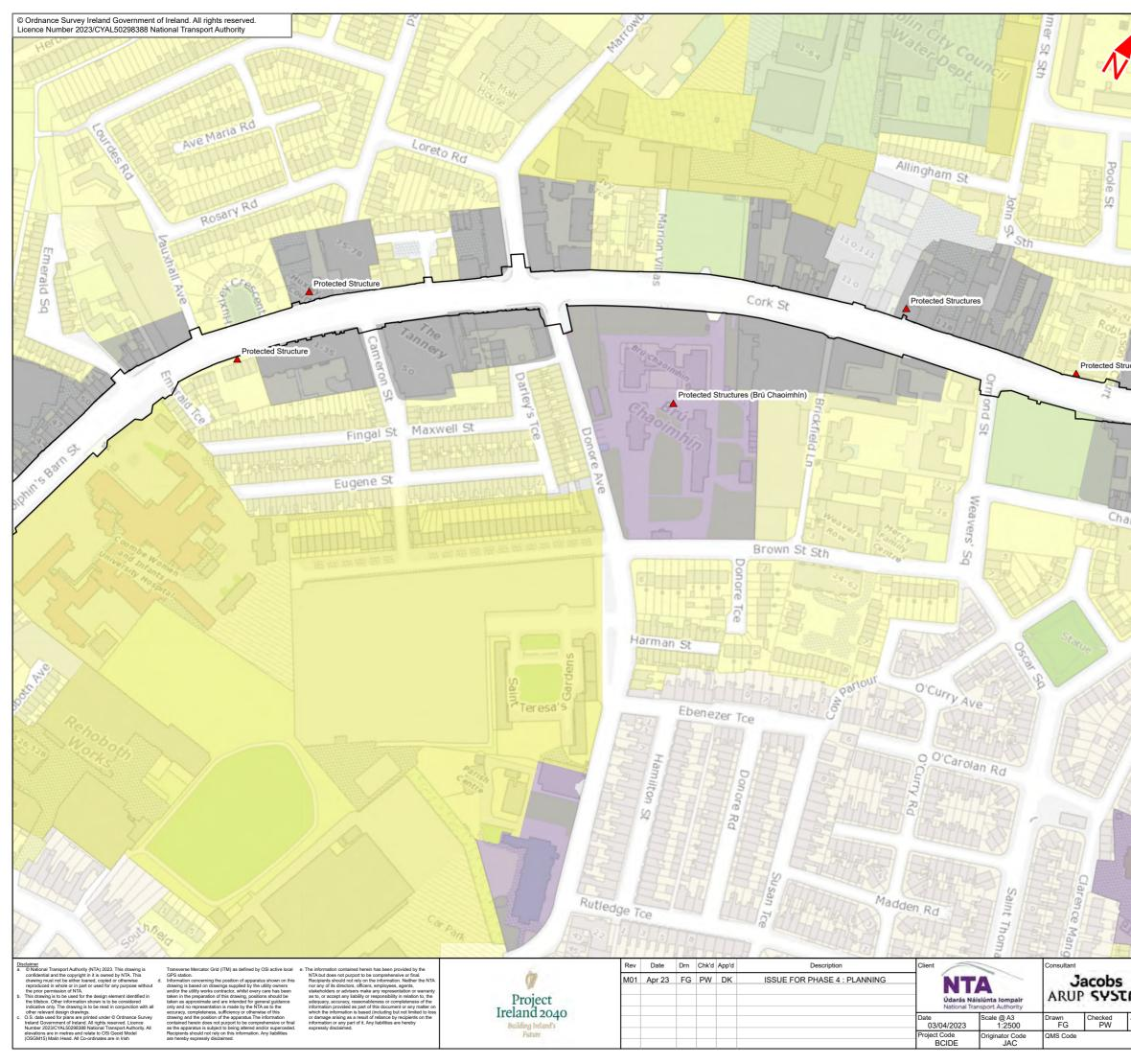
| ()P | M01 | Apr 23 | FG | PW | DK | ISSUE F |
|-------------------------|-----|--------|----|----|----|---------|
| An | | | | | | |
| Project | | | | | | |
| Project Ireland 2040 | | | | | | |
| Building Iteland's | | | | | | |
| Future | | | | | | |
| | | | | | | |

| Description | Client | | Consultant | | | |
|-----------------------|-----------------------|---|-------------|-----------------------|---------------|--|
| OR PHASE 4 : PLANNING | | NTA Údarás Nálslúnta Iompair National Transport Authority | | Jacobs ARUP SYSTIA | | |
| | Date 03/04/2023 | Scale @ A3 1:2500 | Drawn FG | Checked PW | Approve DK | |
| | Project Code BCIDE | Originator Code JAC | QMS Code | | | |

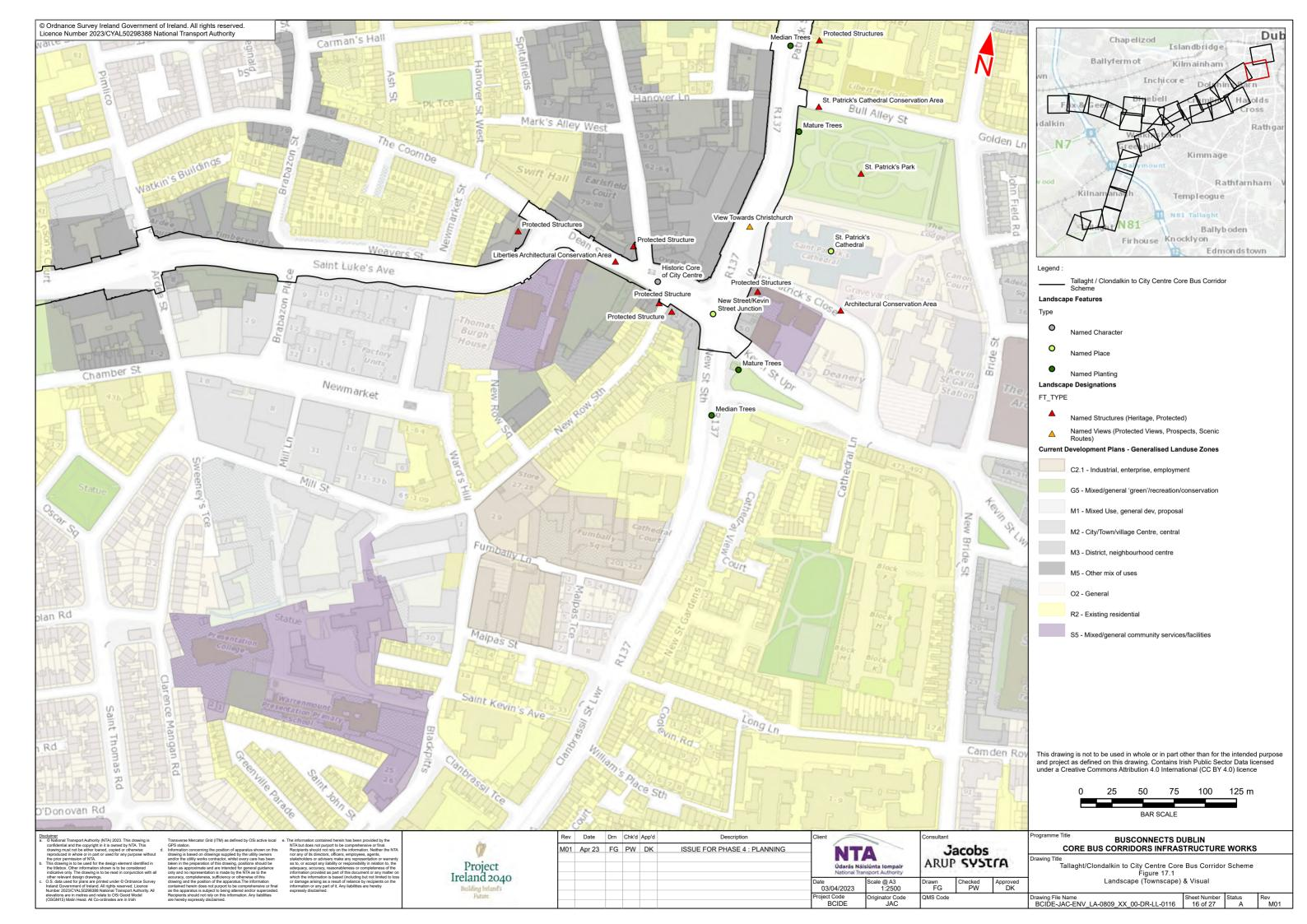
| 0 | Chapelizod Dub |
|------------|--|
| 1 | Islandbridge Ballyfermot Kilmainham |
| _ | wn Inchicore Doubling |
| | e bell Haolds |
| | |
| 1 | N 7 Rathgar |
| / | Kimmage |
| 4 | Rathfarnham V |
| 7 | Kilnamana h Templeogue |
| En | NB1 Tailaght |
| 4 | Firhouse Knocklyon |
| the second | Edmondstown |
| 1 | Legend : |
| | Tallaght / Clondalkin to City Centre Core Bus Corridor Scheme |
| | Landscape Features Type |
| 12th | Named Character |
| / | Named Planting |
| ~ | Landscape Designations |
| 1 | FT_TYPE |
| 2/0 | Named Structures (Heritage, Protected) Named Place/Use (Park, Key Open Space, |
| | Greenbelt, Amenity Areas etc.) Current Development Plans - Generalised Landuse Zones |
| R | G3 - Conservation, amenity or buffer space |
| 000 | G5 - Mixed/general 'green'/recreation/conservation |
| 19.95 | M1 - Mixed Use, general dev, proposal |
| S. T. | |
| | M3 - District, neighbourhood centre |
| | M5 - Other mix of uses |
| | O2 - General |
| | R2 - Existing residential |
| | R4 - Strategic Residential Reserve |
| - | S5 - Mixed/general community services/facilities |
| | |
| 1 | |
| \geq | |
| | |
| | |
| | |
| | This drawing is not to be used in whole or in part other than for the intended purpose and project as defined on this drawing. Contains Irish Public Sector Data licensed |
| | under a Creative Commons Attribution 4.0 International (CC BY 4.0) licence |
| 3 | 0 25 50 75 100 125 m |
| A | BAR SCALE |
| | Programme Title BUSCONNECTS DUBLIN |
| | CORE BUS CORRIDORS INFRASTRUCTURE WORKS Drawing Title Tallaght/Clandolkin to City Contro Core Bus Corridor Scheme |
| ed | Tallaght/Clondalkin to City Centre Core Bus Corridor Scheme Figure 17.1 Landscape (Townscape) & Visual |
| (| Drawing File Name Sheet Number Status Rev |

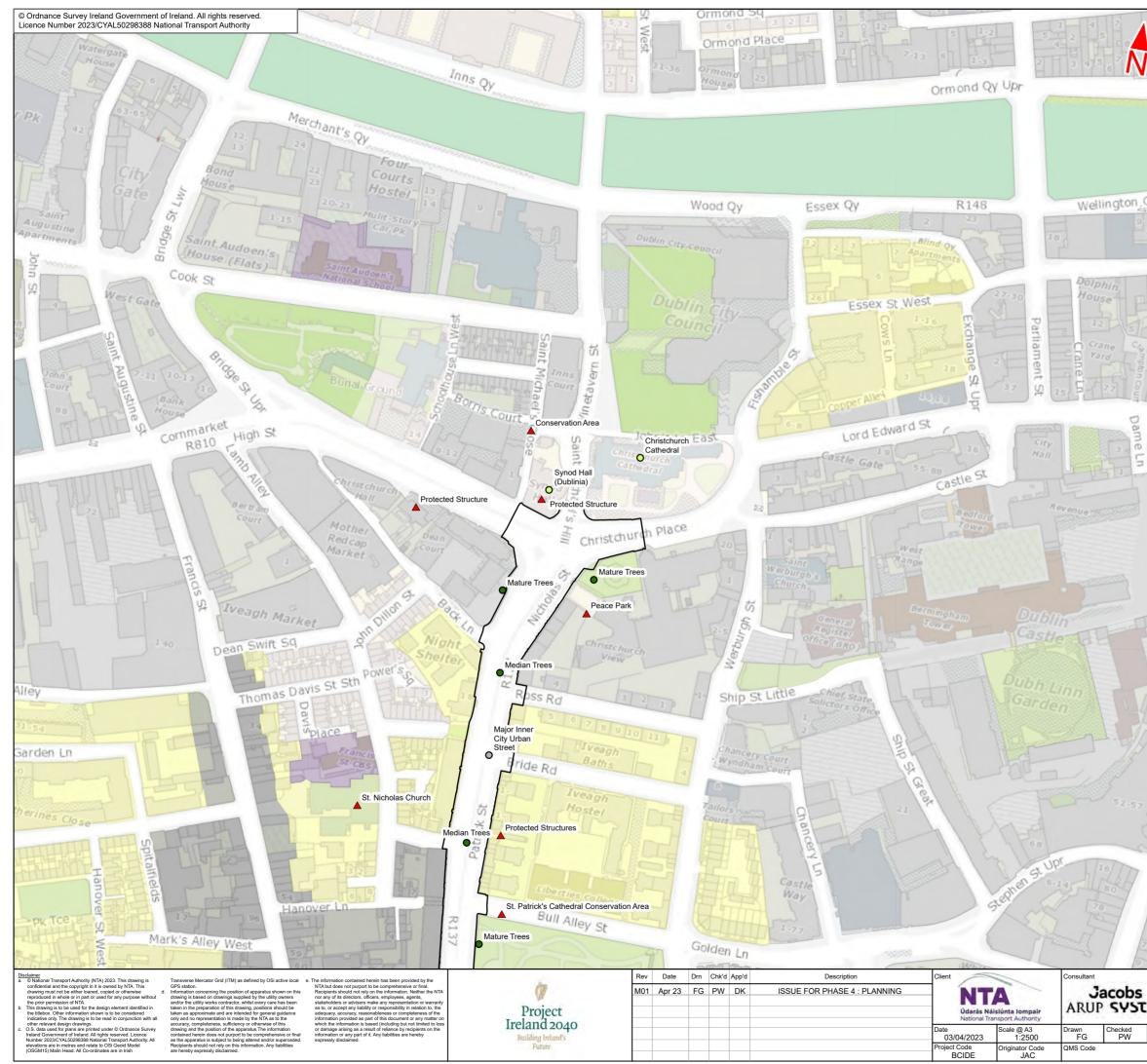
Sq

| BCIDE-JAC-ENV LA-0809 XX 00-DR-LL-0114 | 11 - 6 07 | ^ | M01 |
|--|-----------|---|-------|
| DCIDE-JAC-ENV_LA-0009_XX_00-DR-LL-0114 | 14 01 27 | A | IVIUT |



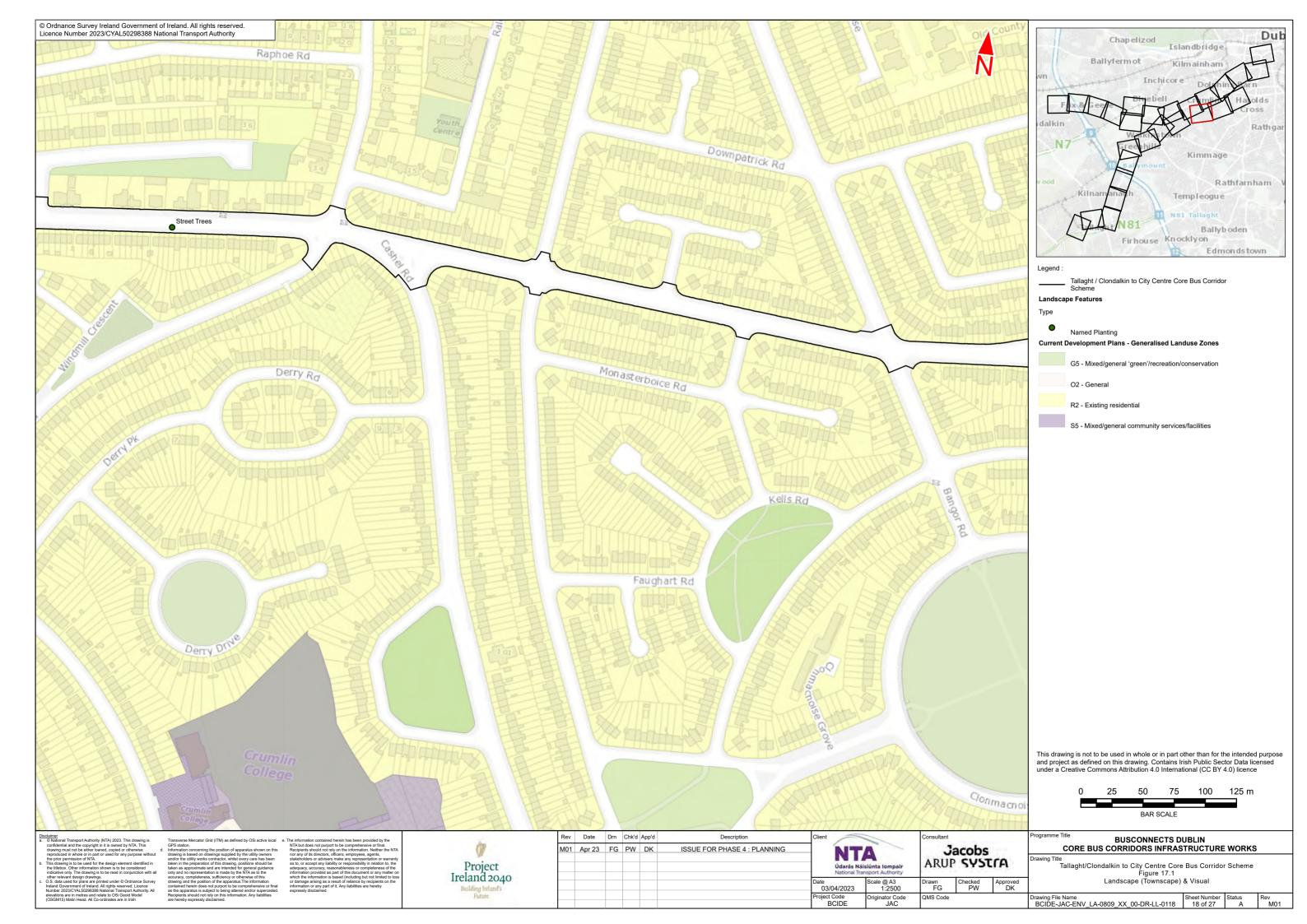
| | Chapelizod Islandbr Ballyfermot Inchicore Fxx | idg e | H | Dub ds |
|-------------------|--|--------------|---------------|----------------|
| Bra | N7 Reference Kim | | | athgar am V |
| | Firhouse Knocklyor | ght allyt | oden | VD VD |
| ucture | Legend : Tallaght / Clondalkin to City Centre Core Bus C Scheme Landscape Designations FT_TYPE | orrido | r | |
| | Named Structures (Heritage, Protected) Current Development Plans - Generalised Landuse Zo | ones | | |
| | G5 - Mixed/general 'green'/recreation/conserva | ation | | |
| | M1 - Mixed Use, general dev, proposal | | | |
| 0 | M5 - Other mix of uses | | | |
| and | O2 - General | | | |
| ाभाषा | R2 - Existing residential | | | |
| mber s | R4 - Strategic Residential Reserve | | | |
| 936 ht | S5 - Mixed/general community services/facilitie | es | | |
| H | | | | |
| ALC . | | | | |
| | | | | |
| | | | | |
| H | | | | |
| ET- | | | | |
| L | | | | |
| 22 | This drawing is not to be used in whole or in part other tha and project as defined on this drawing. Contains Irish Publ under a Creative Commons Attribution 4.0 International (C | lic Sec | tor Data lice | ensed |
| 1 | 0 25 50 75 10 | 00 | 125 m | |
| No. of California | BAR SCALE | | | |
| | Programme Title BUSCONNECTS DUBLIN CORE BUS CORRIDORS INFRASTRUC | | WORKS | |
| ra | Drawing Title Tallaght/Clondalkin to City Centre Core Bus Co Figure 17.1 | | | |
| Approved DK | Landscape (Ťownscape) & Visua | | | Du |
| | Drawing File Name Sheet Nu BCIDE-JAC-ENV_LA-0809_XX_00-DR-LL-0115 15 of | | Status A | Rev M01 |

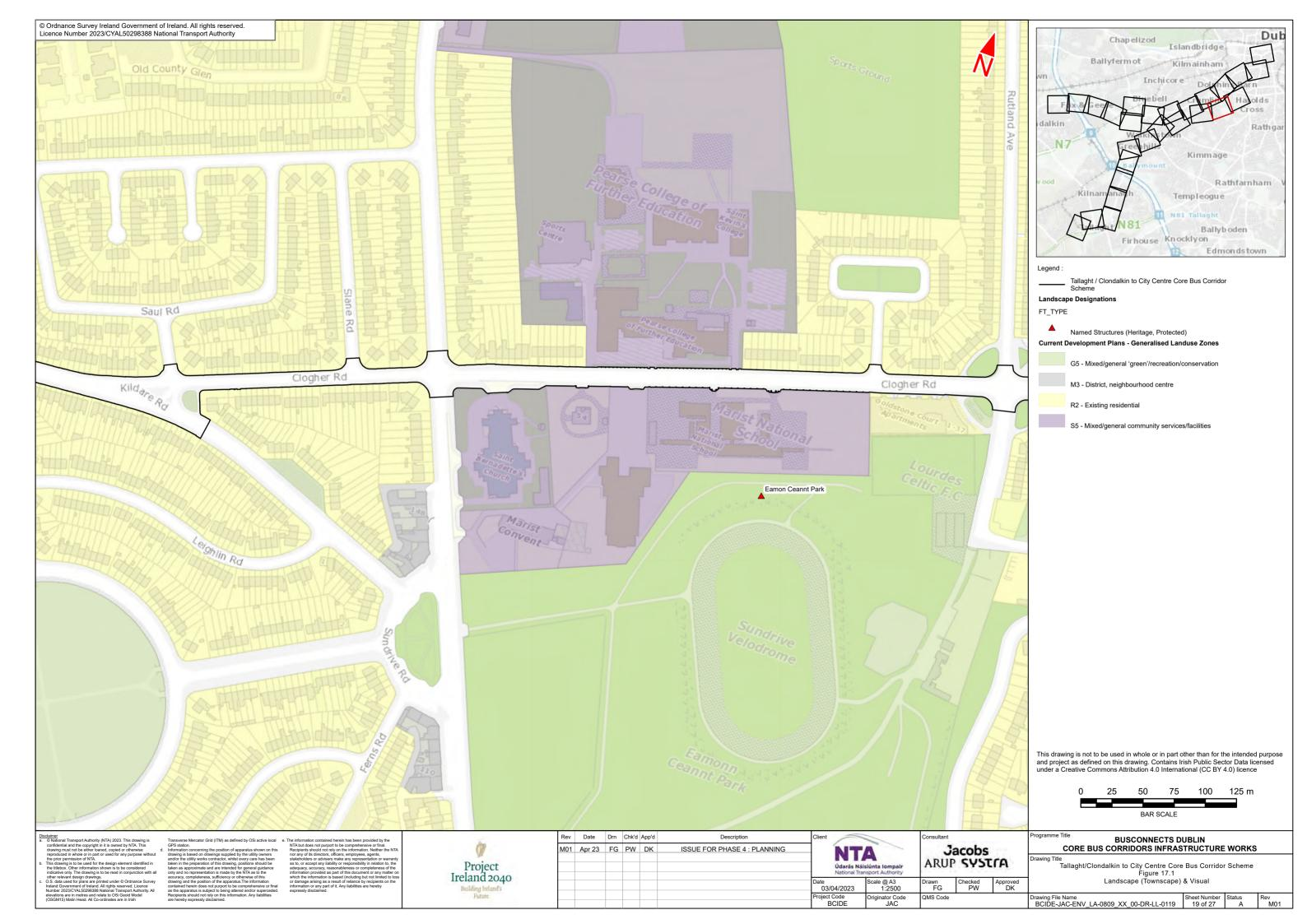


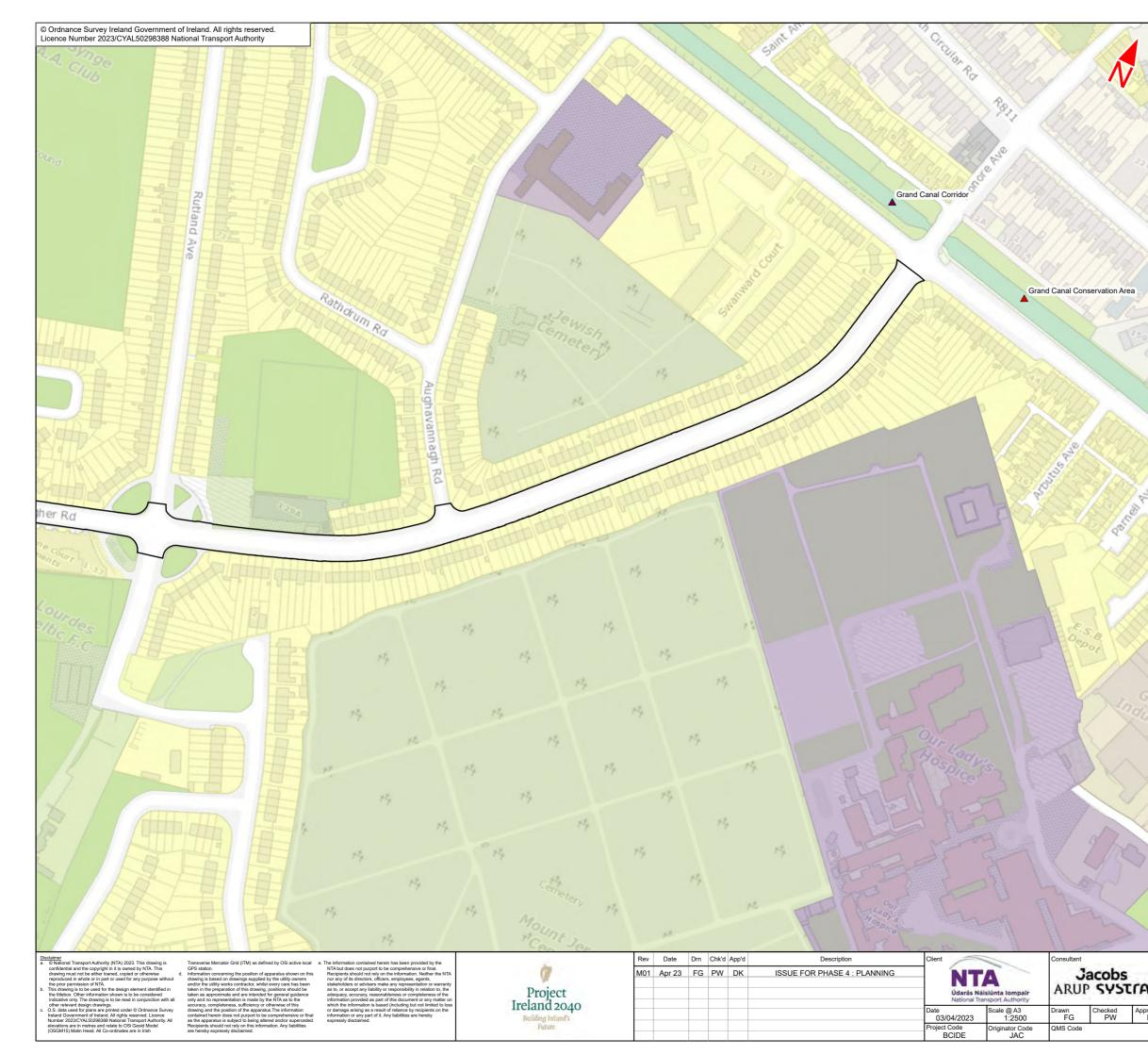


| QV 20 37-41 | Chapelized Islandbridge Ballyferm of Kilm ainh am Inchicor e Dominium n Halods Ballyferm of Kilm ainh am Inchicor e Dominium n Halods Ballyford Rathgar Rathfarnham Templeogue Ballyboden Firhouse Knocklyon Edmondstown | | | | | | |
|-------------------|--|--|--|--|--|--|--|
| Jolympis | Tallaght / Clondalkin to City Centre Core Bus Corridor Scheme | | | | | | |
| Theatre | Landscape Features | | | | | | |
| 72 0 | Туре | | | | | | |
| - 19 | 0 | | | | | | |
| I III | Named Character | | | | | | |
| a | O Named Place | | | | | | |
| 5 | Named Planting | | | | | | |
| | Landscape Designations | | | | | | |
| 7-1: | FT_TYPE | | | | | | |
| Tenin | Named Structures (Heritage, Protected) | | | | | | |
| 11 | Current Development Plans - Generalised Landuse Zones | | | | | | |
| 21 | | | | | | | |
| -// | G3 - Conservation, amenity or buffer space | | | | | | |
| 2// | G5 - Mixed/general 'green'/recreation/conservation | | | | | | |
| | M2 - City/Town/village Centre, central | | | | | | |
| L | M5 - Other mix of uses | | | | | | |
| PL- | O2 - General | | | | | | |
| | R2 - Existing residential | | | | | | |
| H | S5 - Mixed/general community services/facilities | | | | | | |
| 64,6 | | | | | | | |
| pro | | | | | | | |
| 13 | | | | | | | |
| | | | | | | | |
| sou | | | | | | | |
| SPS | | | | | | | |
| X | | | | | | | |
| Y. | | | | | | | |
| / | | | | | | | |
| | This drawing is not to be used in whole or in part other than for the intended purpose | | | | | | |
| 1 | and project as defined on this drawing. Contains Irish Public Sector Data licensed under a Creative Commons Attribution 4.0 International (CC BY 4.0) licence | | | | | | |
| 1-1 | | | | | | | |
| 5.6 8 | 0 25 50 75 100 125 m | | | | | | |
| - Fe | BAR SCALE | | | | | | |
| 80 5 | | | | | | | |
| | Programme Title BUSCONNECTS DUBLIN | | | | | | |
| - | CORE BUS CORRIDORS INFRASTRUCTURE WORKS Drawing Title | | | | | | |
| AA | Tallaght/Clondalkin to City Centre Core Bus Corridor Scheme Figure 17.1 | | | | | | |
| Approved DK | Landscape (Townscape) & Visual | | | | | | |
| | Drawing File Name Sheet Number Status Rev | | | | | | |

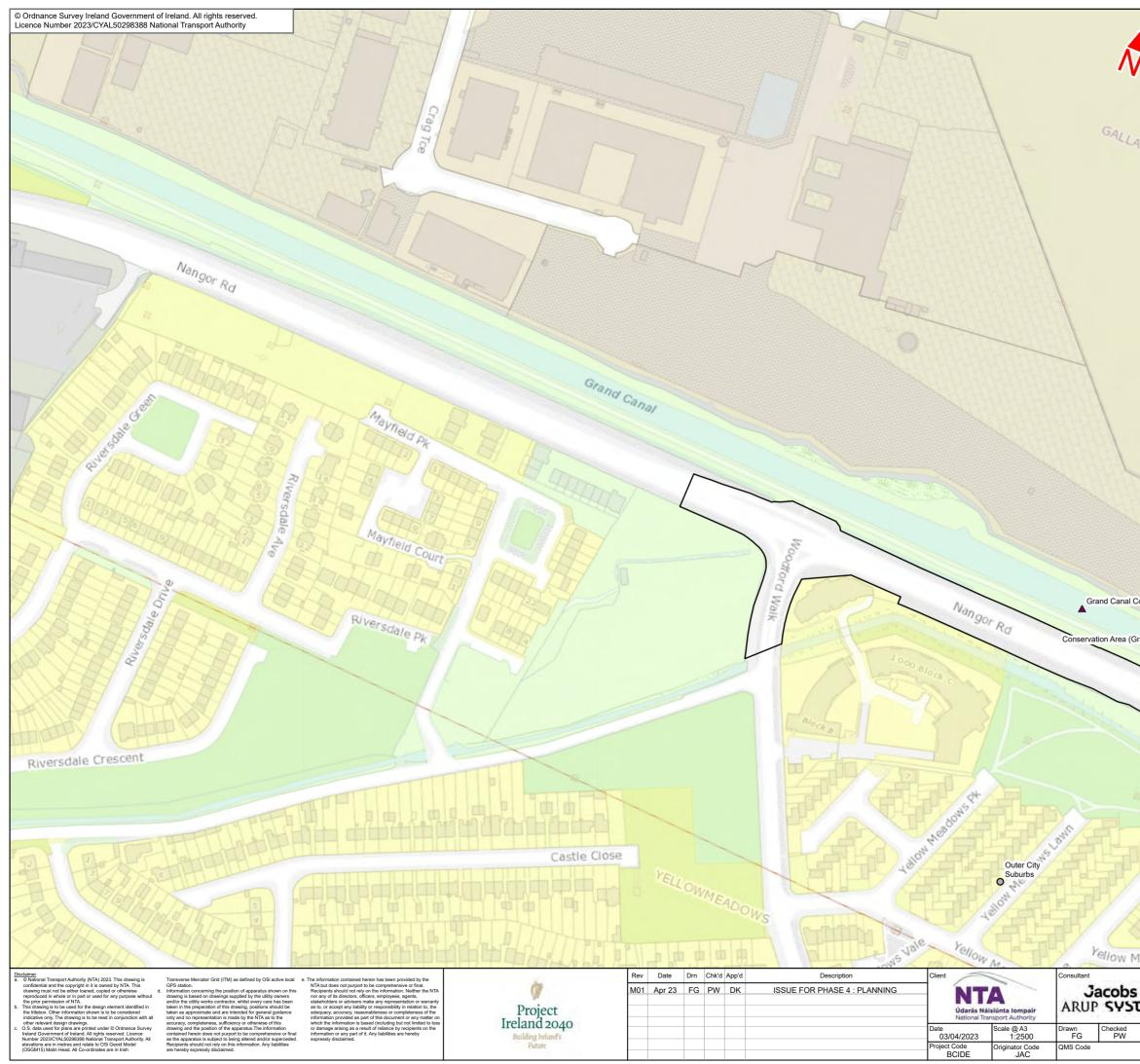
| | Sheet Number | Status | Rev |
|--|--------------|--------|-----|
| BCIDE-JAC-ENV_LA-0809_XX_00-DR-LL-0117 | 17 of 27 | A | M01 |
| | | | |



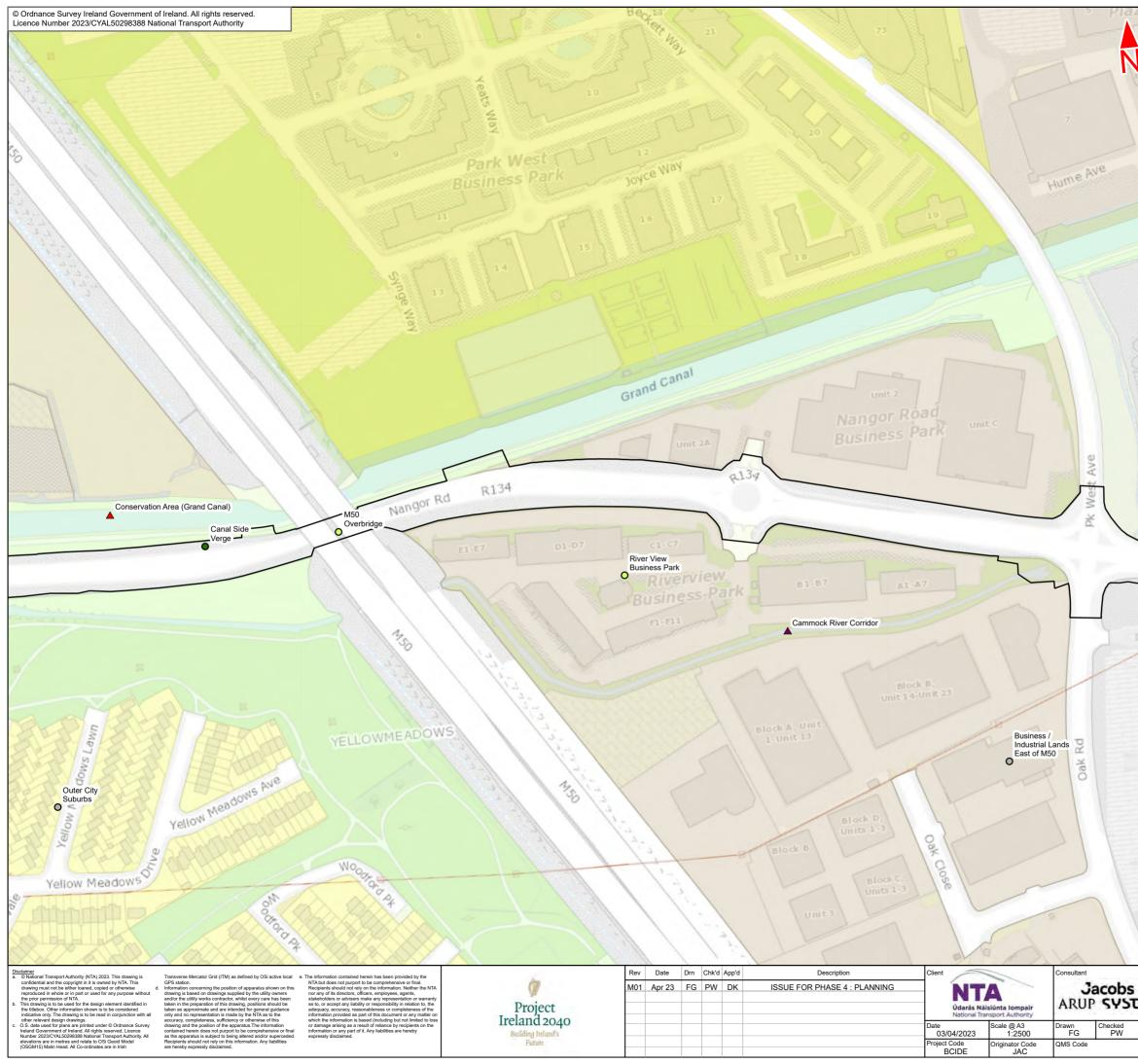




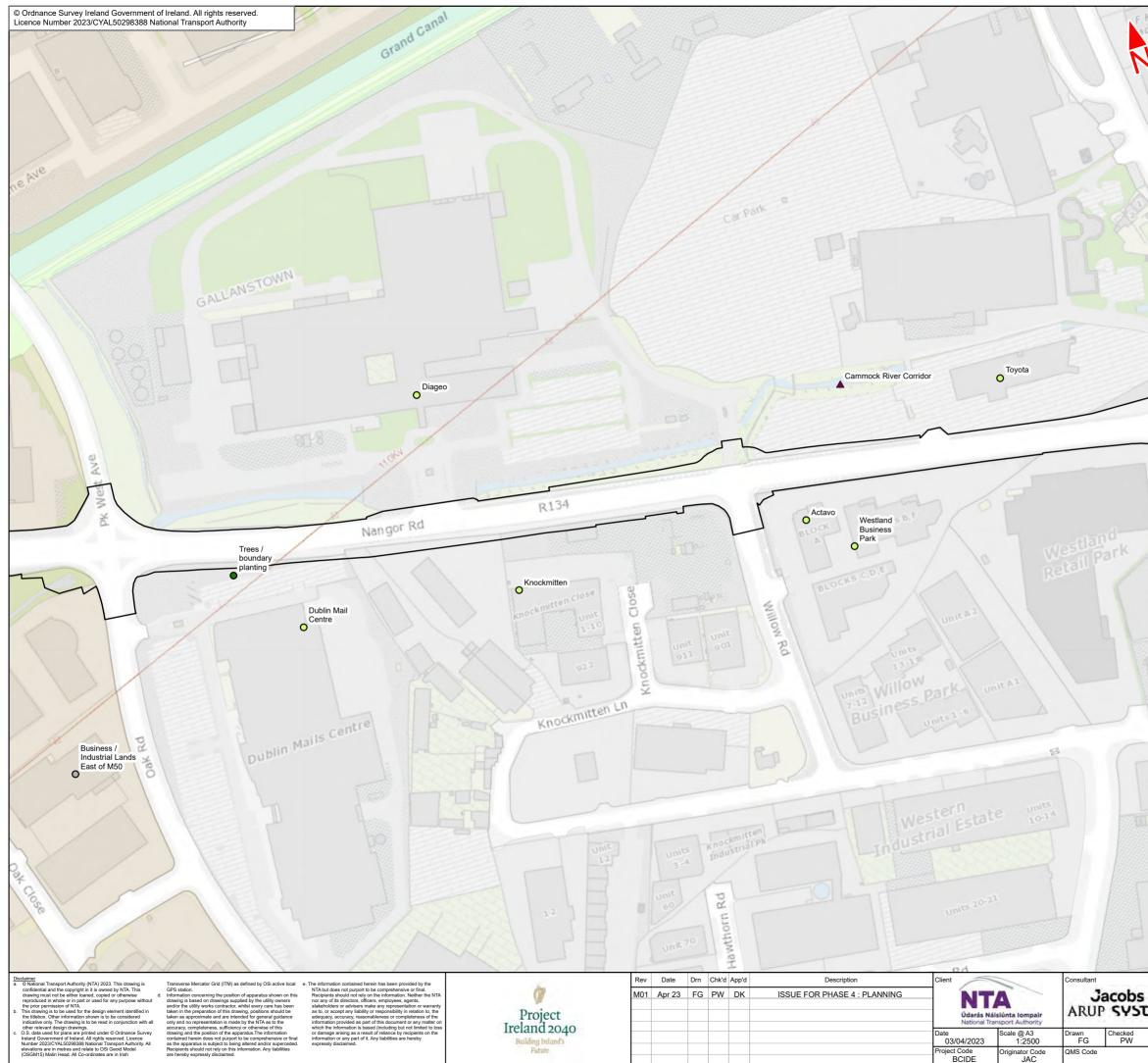
| 1 1 1 1 1 1 1 1 1 1 1 1 1 1 1 1 1 1 1 | Chapelizod Dub Islandbridge Ballyfermot Kilmainham Inchicor e Dominicurrin Free Bell Crown Haolds ross dalkin new Haolds ross Rathgar Rathfarnham K Templeogue Kilnamanah Fir house Knocklyon D Edmondstown |
|---------------------------------------|--|
| 10 | Legend : |
| | Tallaght / Clondalkin to City Centre Core Bus Corridor |
| | Scheme |
| 204 | Landscape Designations |
| X | FT_TYPE |
| (HE) | Named Structures (Heritage, Protected) |
| X | Named Place/Use (Park, Key Open Space, |
| | Greenbelt, Amenity Areas etc.) Current Development Plans - Generalised Landuse Zones |
| | |
| 2 | C2.1 - Industrial, enterprise, employment |
| 2/ | G3 - Conservation, amenity or buffer space |
| 01 | OF Nived/append/appendian/appendian |
| 2 | G5 - Mixed/general 'green'/recreation/conservation |
| Par | M1 - Mixed Use, general dev, proposal |
| R | M3 - District, neighbourhood centre |
| 22 | O2 - General |
| 13/ | R2 - Existing residential |
| $\langle \rangle \rangle$ | S5 - Mixed/general community services/facilities |
| \otimes | |
| X | |
| 1 | |
| 1 | |
| X | |
| 00 | |
| SEP | |
| </th <th></th> | |
| E | |
| 1 | |
| 1 | |
| The | |
| 2X | |
| N/a | |
| | This drawing is not to be used in whole or in part other than for the intended purpose |
| | and project as defined on this drawing. Contains Irish Public Sector Data licensed under a Creative Commons Attribution 4.0 International (CC BY 4.0) licence |
| | |
| | 0 25 50 75 100 125 m |
| | BAR SCALE |
| | DANCOAL |
| | Programme Title BUSCONNECTS DUBLIN |
| I | CORE BUS CORRIDORS INFRASTRUCTURE WORKS Drawing Title |
| 1 | Tallaght/Clondalkin to City Centre Core Bus Corridor Scheme Figure 17.1 |
| proved DK | Landscape (Townscape) & Visual |
| | Drawing File Name Sheet Number Status Rev BCIDE-JAC-ENV LA-0809 XX 00-DR-LL-0120 20 of 27 A M01 |



| ANSTON | Chapelized Dub Ballyferm ot Kilm ainh am Inchicor e Dubinin urin dalkin urin tebeli uring Hadids dalkin urin Hadids dalkin uring tebeli uring Hadids room Kilman and templeogue Kilman and the Templeogue Not Tallaght Ballyb oden Firhouse Knocklyon Edmonds town |
|--------------|---|
| | Tallaght / Clondalkin to City Centre Core Bus Corridor |
| | Scheme |
| | Landscape Features |
| | Туре |
| | |
| | Named Character Landscape Designations |
| | FT_TYPE |
| | |
| | Named Structures (Heritage, Protected) |
| | Named Place/Use (Park, Key Open Space, Greenbelt, Amenity Areas etc.) |
| | Current Development Plans - Generalised Landuse Zones |
| | |
| 1H | C2.1 - Industrial, enterprise, employment |
| 111 | G1 - Open space, park |
| AHT | Gi - open space, park |
| | M2 - City/Town/village Centre, central |
| | R2 - Existing residential |
| 11 | |
| | |
| Corridor | |
| A | |
| Grand Canal) | |
| | |
| | |
| | |
| Sec. | |
| | |
| | |
| | |
| | |
| | |
| 9 | |
| | |
| | |
| | |
| | |
| | This drawing is not to be used in whole or in part other than for the intended purpose |
| 1AD | and project as defined on this drawing. Contains Irish Public Sector Data licensed under a Creative Commons Attribution 4.0 International (CC BY 4.0) licence |
| \sim | |
| XX | 0 25 50 75 100 125 m |
| N/- | BAR SCALE |
| Meadows | |
| | Programme Title BUSCONNECTS DUBLIN |
| | CORE BUS CORRIDORS INFRASTRUCTURE WORKS |
| TrA | Drawing Title Tallaght/Clondalkin to City Centre Core Bus Corridor Scheme |
| Approved | Figure 17.1 Landscape (Townscape) & Visual |
| DK | |
| | Drawing File Name Sheet Number Status Rev BCIDE-JAC-ENV LA-0809 XX 00-DR-LL-0121 21 of 27 A M01 |



| | Chapelizod Islandbridge Ballyfermot Kilm ainh am Inchicor e Dominicati n Fixebell Chapebell Chapebell Idalkin Rathgar No Chapebell Chapebell Chapebell Inchicor e Dominicati n Haloids Cross Rathgar Rathgar Kilmamana h Templeogue Kilnamana h Firhouse Knocklyon Edmondstown |
|--|---|
| | Legend : |
| | Tallaght / Clondalkin to City Centre Core Bus Corridor |
| 1 | Scheme Landscape Features |
| 0 | Туре |
| 20 | Q |
| OH | Named Character |
| NAL L | O Named Place |
| 12210 | Named Planting |
| | Landscape Designations |
| | FT_TYPE |
| | Named Structures (Heritage, Protected) |
| A DESCRIPTION OF THE OWNER OWNER OF THE OWNER OWNER OF THE OWNER OWNE | Named Place/Use (Park, Key Open Space, |
| N | Greenbelt, Amenity Areas etc.) |
| Uner | Current Development Plans - Generalised Landuse Zones |
| | C2.1 - Industrial, enterprise, employment |
| | G1 - Open space, park |
| | |
| | G5 - Mixed/general 'green'/recreation/conservation |
| 1 | M1 - Mixed Use, general dev, proposal |
| | R2 - Existing residential |
| < | R4 - Strategic Residential Reserve |
| = | J |
| | |
| | |
| | |
| | |
| C | |
| | |
| = | |
| | |
| - | |
| | |
| | |
| | This drawing is not to be used in whole or in part other than for the intended purpose and project as defined on this drawing. Contains Irish Public Sector Data licensed |
| | under a Creative Commons Attribution 4.0 International (CC BY 4.0) licence |
| | 0 25 50 75 100 125 m |
| E | |
| E | BAR SCALE |
| | Programme Title BUSCONNECTS DUBLIN |
| 6 | CORE BUS CORRIDORS INFRASTRUCTURE WORKS |
| ITA | Drawing Title Tallaght/Clondalkin to City Centre Core Bus Corridor Scheme |
| Approved | Figure 17.1 Landscape (Townscape) & Visual |
| ¹¹ DK | Drawing File Name Sheet Number Status Rev |
| | BCIDE-JAC-ENV_LA-0809_XX_00-DR-LL-0122 22 of 27 A M01 |



| | Programme Title BUSCONNECTS DUBLIN |
|----------------|---|
| | CORE BUS CORRIDORS INFRASTRUCTURE WORKS Drawing Title |
| Approved DK | Tallaght/Clondalkin to City Centre Core Bus Corridor Scheme Figure 17.1 Landscape (Townscape) & Visual |
| 1 2.1 | Drawing File Name Sheet Number Status Rev BCIDE-JAC-ENV LA-0809 XX 00-DR-LL-0123 23 of 27 A M01 |
| | |

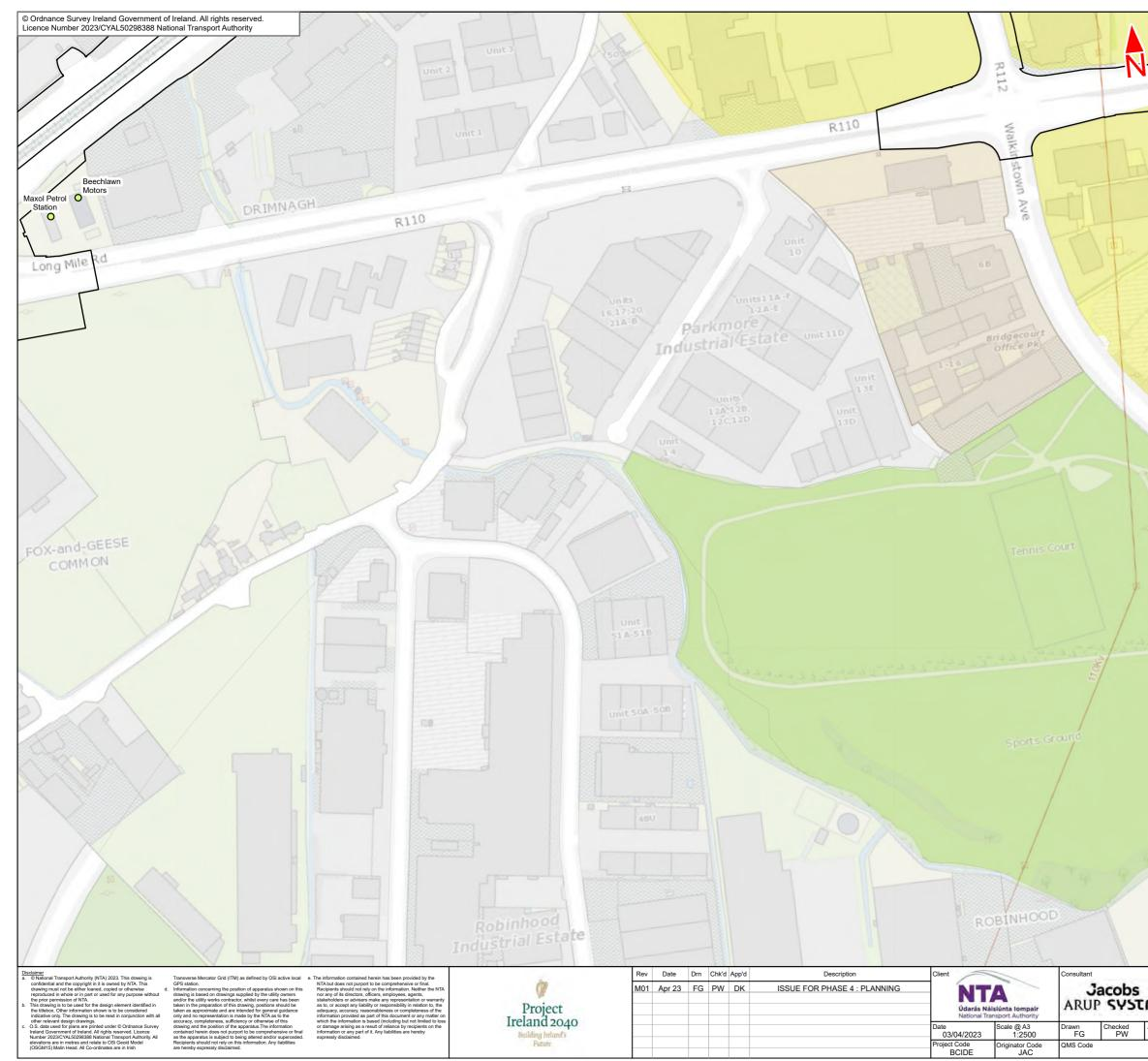


Dub Chapelizod Islandbridge Ballyfermot Kilmainhan Inchicore lalkin Rathga N7 Kimmage Rathfarnham Templeogue 81 Ballyboden Firhouse Knocklyon m Edmondstown Legend Tallaght / Clondalkin to City Centre Core Bus Corridor Scheme Landscape Features Туре 0 Named Place **Current Development Plans - Generalised Landuse Zones** M1 - Mixed Use, general dev, proposal E6X-an COMI This drawing is not to be used in whole or in part other than for the intended purpose and project as defined on this drawing. Contains Irish Public Sector Data licensed under a Creative Commons Attribution 4.0 International (CC BY 4.0) licence 50 75 100 125 m 25 BAR SCALE Programme Title Title BUSCONNECTS DUBLIN CORE BUS CORRIDORS INFRASTRUCTURE WORKS Drawing Title Tallaght/Clondalkin to City Centre Core Bus Corridor Scheme Figure 17.1 Landscape (Townscape) & Visual Approved DK Drawing File Name BCIDE-JAC-ENV_LA-0809_XX_00-DR-LL-0124 Sheet Number 24 of 27 tatus A Rev M01

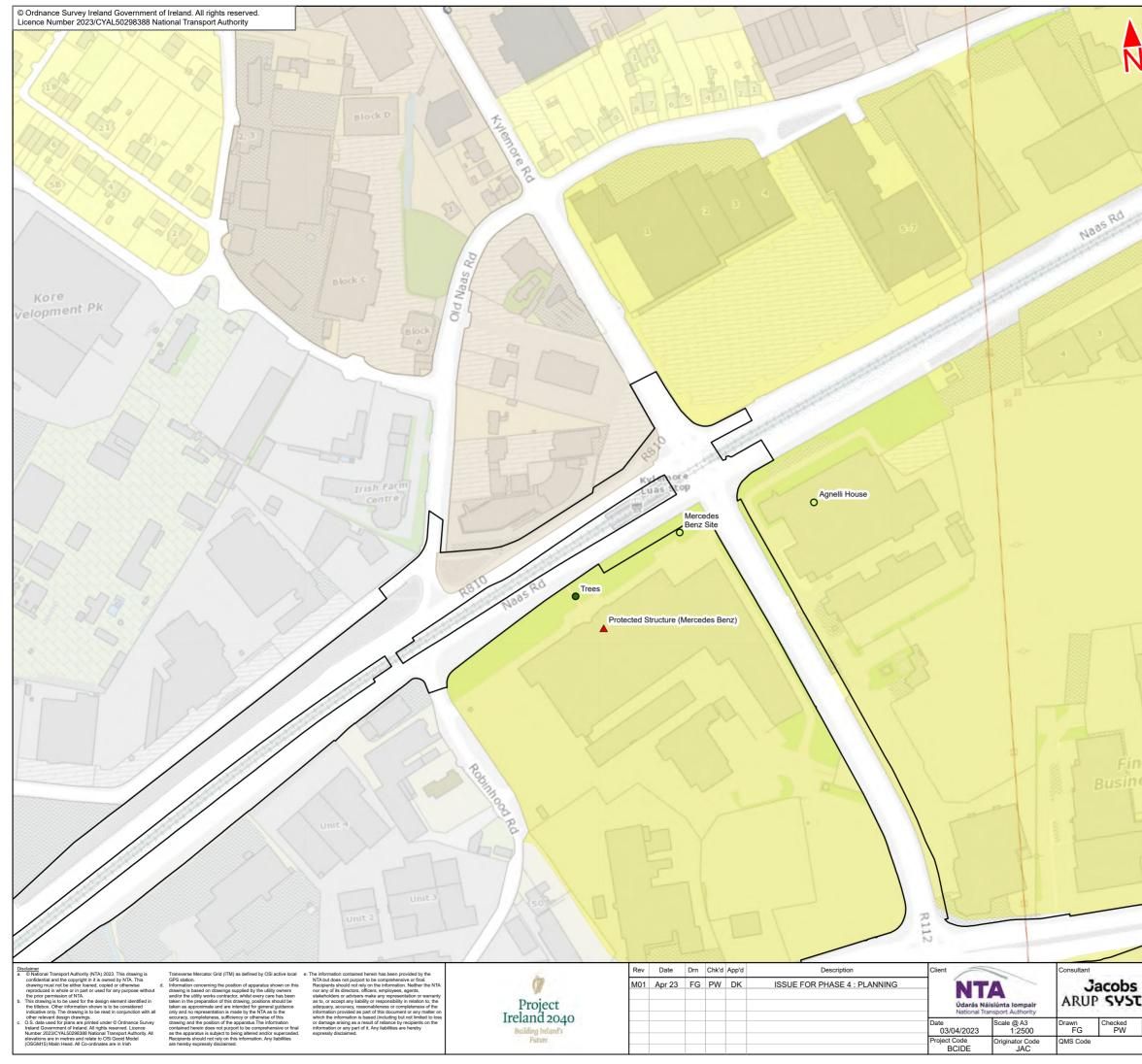
QMS Code

Driginator Code JAC

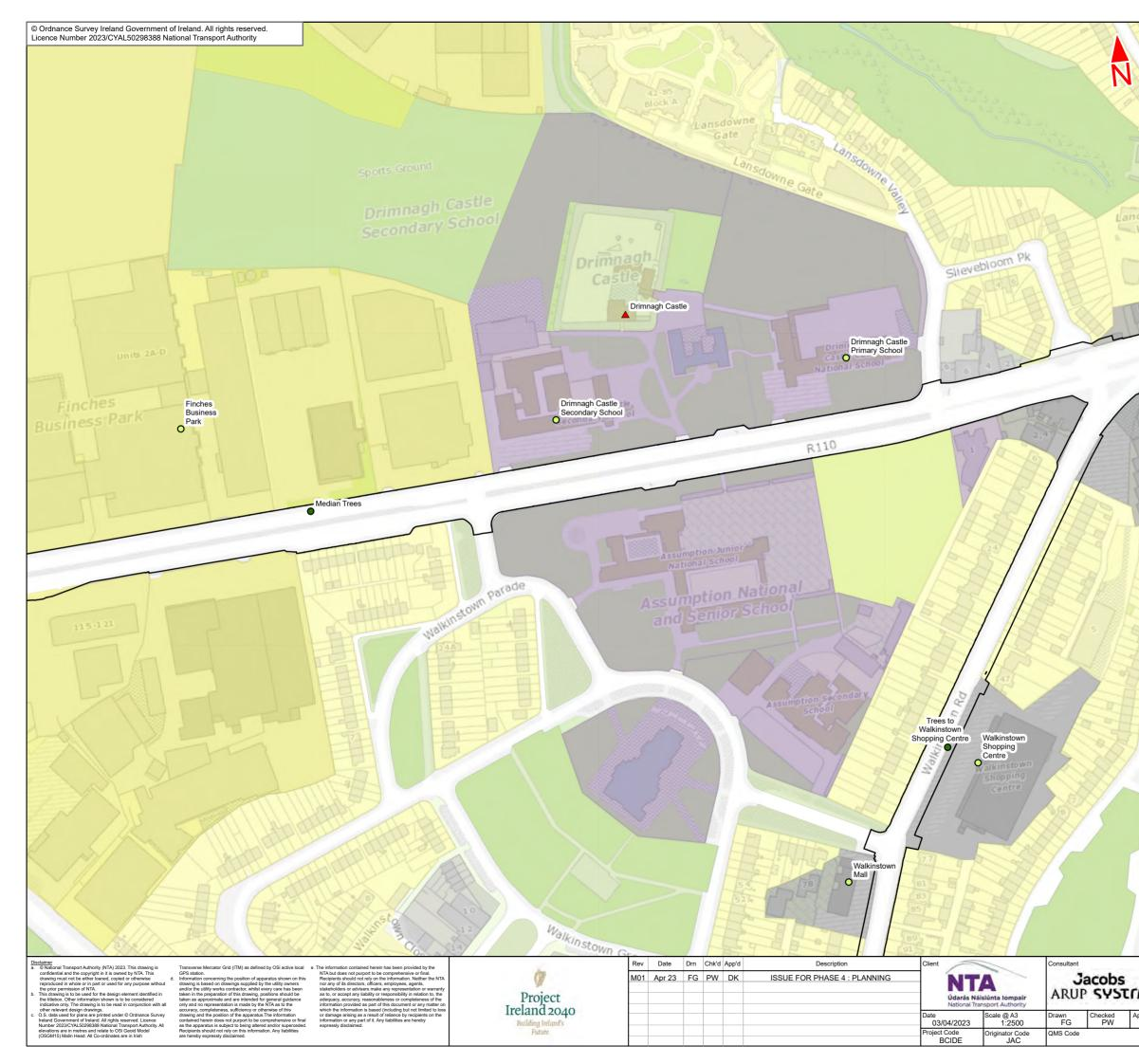
ect Code BCIDE



| | Chapelizod Islandbridge Ballyferm ot Kilm ainh am Inchicor e Domin Wirn Inchicor e Domin Wirn Haolds Cross dalkin Winn Virn Rathgar N7 Feelbar Kimm age Kilmarnann Kimmage Kilmarnann Templeogue N81 Tallaght Hast N81 Ballyb oden Fir house Knocklyon |
|----------------|---|
| E. | Legend : |
| 1 | Tallaght / Clondalkin to City Centre Core Bus Corridor Scheme |
| ES | Landscape Features Type |
| K | |
| | Named Place Current Development Plans - Generalised Landuse Zones |
| | C2.1 - Industrial, enterprise, employment |
| | G5 - Mixed/general 'green'/recreation/conservation |
| | M1 - Mixed Use, general dev, proposal |
| 7 | R2 - Existing residential |
| Y | R4 - Strategic Residential Reserve |
| E A | |
| | |
| | |
| | |
| | |
| | |
| | |
| | |
| | |
| _ | |
| 9 | |
| | This drawing is not to be used in whole or in part other than for the intended purpose and project as defined on this drawing. Contains Irish Public Sector Data licensed under a Creative Commons Attribution 4.0 International (CC BY 4.0) licence |
| | 0 25 50 75 100 125 m |
| | |
| | BAR SCALE |
| | Programme Title BUSCONNECTS DUBLIN CORE BUS CORRIDORS INFRASTRUCTURE WORKS |
| ſA | Drawing Title Tallaght/Clondalkin to City Centre Core Bus Corridor Scheme Figure 17.1 |
| Approved DK | Landscape (Townscape) & Visual |
| | Drawing File Name Sheet Number Status Rev BCIDE-JAC-ENV LA-0809 XX 00-DR-LL-0125 25 of 27 A M01 |



| R810 | Image: Constraint of the stand of tidge of |
|------------------|--|
| inches ess:Pa | This drawing is not to be used in whole or in part other than for the intended purpose and project as defined on this drawing. Contains Irish Public Sector Data licensed under a Creative Commons Attribution 4.0 International (CC BY 4.0) licence 0 25 50 75 100 125 m BAR SCALE Programme Title BUSCONNECTS DUBLIN CORE BUS CORRIDORS INFRASTRUCTURE WORKS Drawing Title |
| Approved DK | Tallaght/Clondalkin to City Centre Core Bus Corridor Scheme Figure 17.1 Landscape (Townscape) & Visual |
| | Drawing File Name Sheet Number Status Rev BCIDE-IAC-ENV A-0809 XX 00-DR-I -0126 26 of 27 A M01 |



| Block | Chapelizod Dub Ballyfermot Kilmainham Inchicor e Dathin Hidolds dalkin Teebell Hidolds Cross dalkin Version Rathfarnham V Templeogue Kilnamann Ballyboden Firhouse Knocklyon Dalbyboden |
|----------------|--|
| Block | Legend : |
| | Tallaght / Clondalkin to City Centre Core Bus Corridor Scheme |
| | Landscape Features |
| - | Туре |
| 1 | Named Place |
| 1 | |
| ß | Named Planting |
| 1000 | Landscape Designations |
| T | FT_TYPE |
| IF | Named Structures (Heritage, Protected) |
| - | Current Development Plans - Generalised Landuse Zones |
| 1 | G3 - Conservation, amenity or buffer space |
| t | |
| 1 | G5 - Mixed/general 'green'/recreation/conservation |
| 0 | M3 - District, neighbourhood centre |
| 1 | M5 - Other mix of uses |
| 3 | |
| - the | R2 - Existing residential |
| 57 | R4 - Strategic Residential Reserve |
| H | S5 - Mixed/general community services/facilities |
| H | |
| HI | |
| HA | |
| 7 1 | |
| TH | |
| 1 4 | |
| F | |
| H | |
| | |
| | |
| | |
| 1 | |
| F | |
| H | This drawing is not to be used in whole or in part other than for the intended purpose and project as defined on this drawing. Contains Irish Public Sector Data licensed |
| F | under a Creative Commons Attribution 4.0 International (CC BY 4.0) licence |
| F | |
| | 0 25 50 75 100 125 m |
| 27.5 | BAR SCALE |
| K | |
| | Programme Title BUSCONNECTS DUBLIN |
| | CORE BUS CORRIDORS INFRASTRUCTURE WORKS Drawing Title |
| A | Tallaght/Clondalkin to City Centre Core Bus Corridor Scheme Figure 17.1 |
| Approved DK | Landscape (Townscape) & Visual |
| 50 | Drawing File Name Sheet Number Status Rev BCIDE-JAC-ENV LA-0809 XX 00-DR-LL-0127 27 of 27 A M01 |
| | BCIDE-JAC-ENV_LA-0809_XX_00-DR-LL-0127 27 of 27 A M01 |