

Chapter 21 Cumulative Impacts

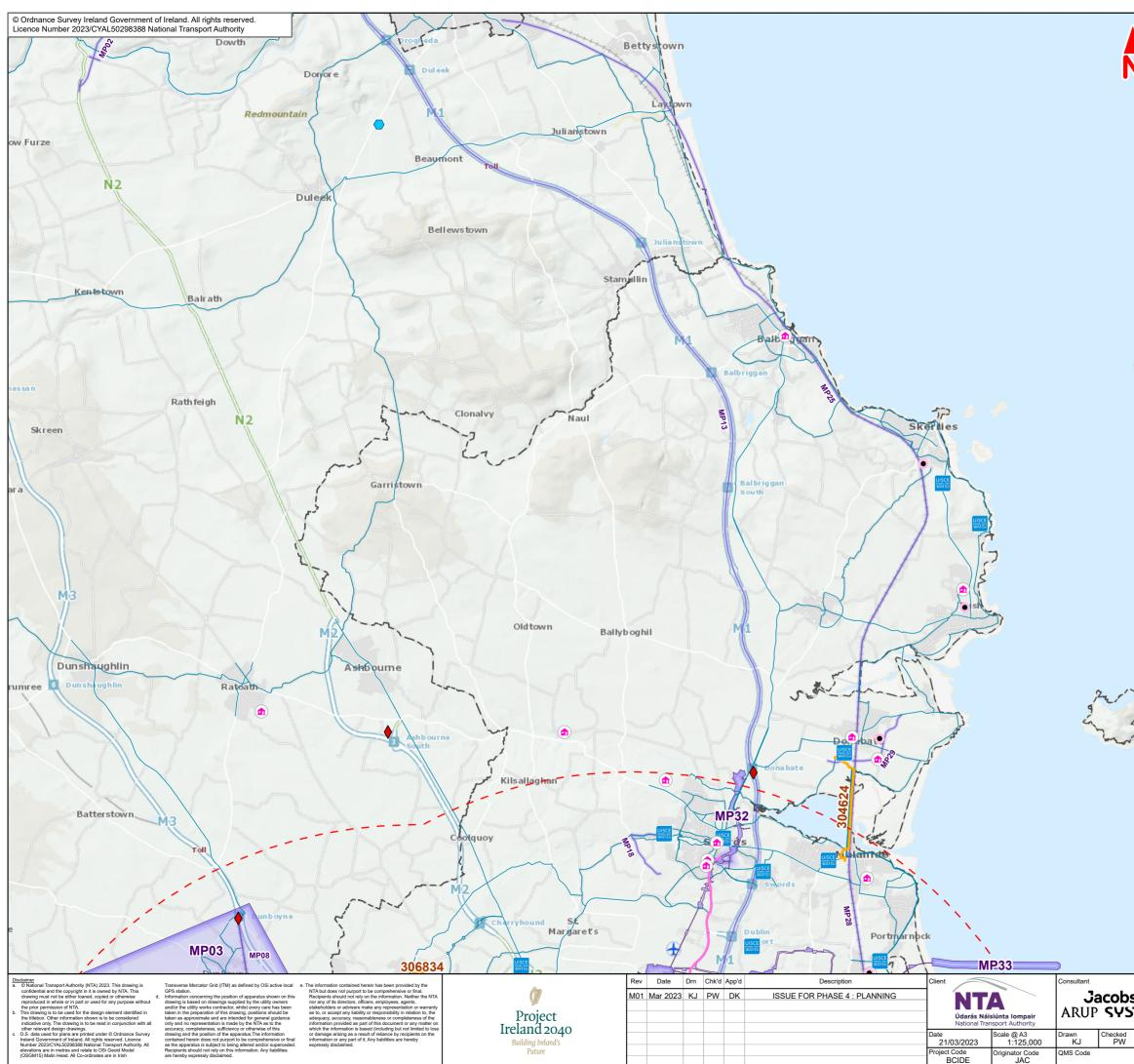




21.1 Cumulative Effects: Shortlisted Strategic Development and Major Projects







١			
l		ľ	
l			
	1		



Large Scale Residential Development (LRD) Artane Lead Service Replacement Works Greater Dublin Area (GDA) Cycle Network Plan Strategic Infrastructure Development (SID) - Linear Strategic Infrastructure Development (SID) Other major project (linear)

Other major project

Local authority boundary

This drawing is not to be used in whole or in part other than for the intended purpose
and project as defined on this drawing. Contains Irish Public Sector Data licensed
under a Creative Commons Attribution 4.0 International (CC BY 4.0) license.

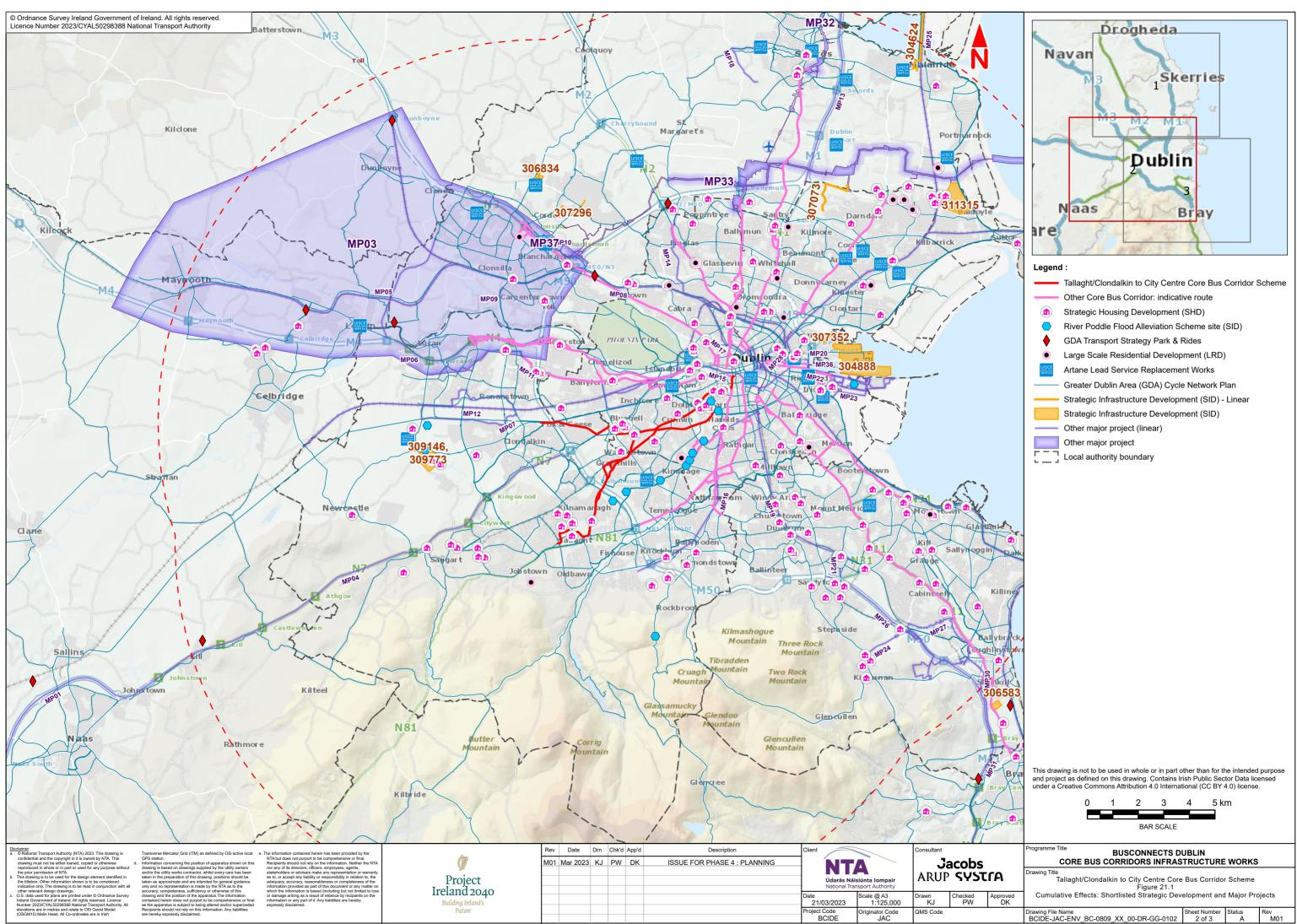


BAR SCALE

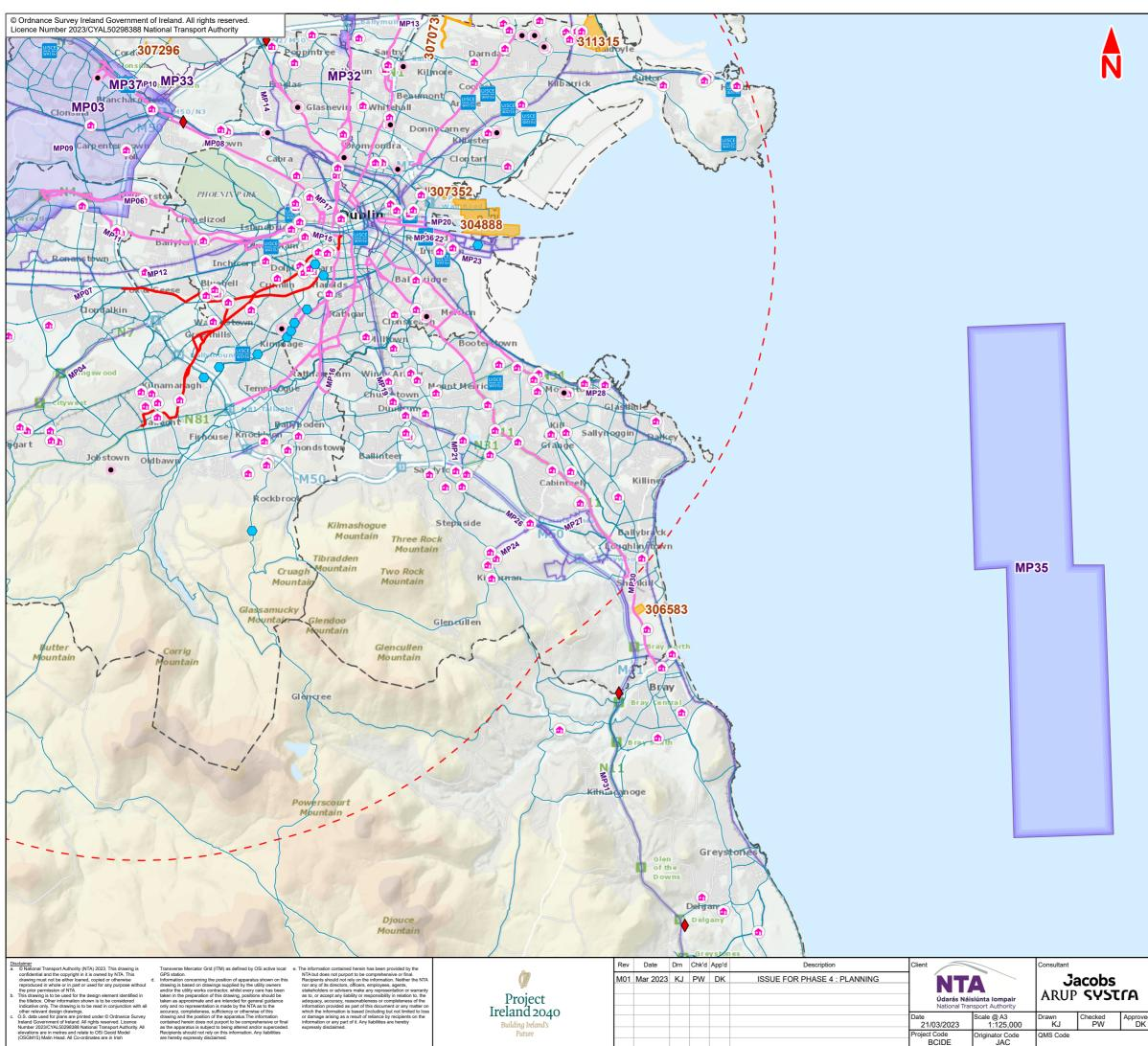
Programme Title BUSCONNECTS DUBLIN RE WORKS

S		CORE BUS CORRIDORS INFRAS	TRUCTURE	WORKS	
AIT		Drawing Title Tallaght/Clondalkin to City Centre Core Figure 21.1			
	Approved DK	Cumulative Effects: Shortlisted Strategic Dev	elopment and	Major Pro	jects
		Drawing File Name BCIDE-JAC-ENV_BC-0809_XX_00-DR-GG-0101	Sheet Number 1 of 3	Status A	Rev M0

Rev M01




Drawing File Name	Sheet Number	Status	Rev
BCIDE-JAC-ENV_BC-0809_XX_00-DR-GG-0102	2 of 3	A	M



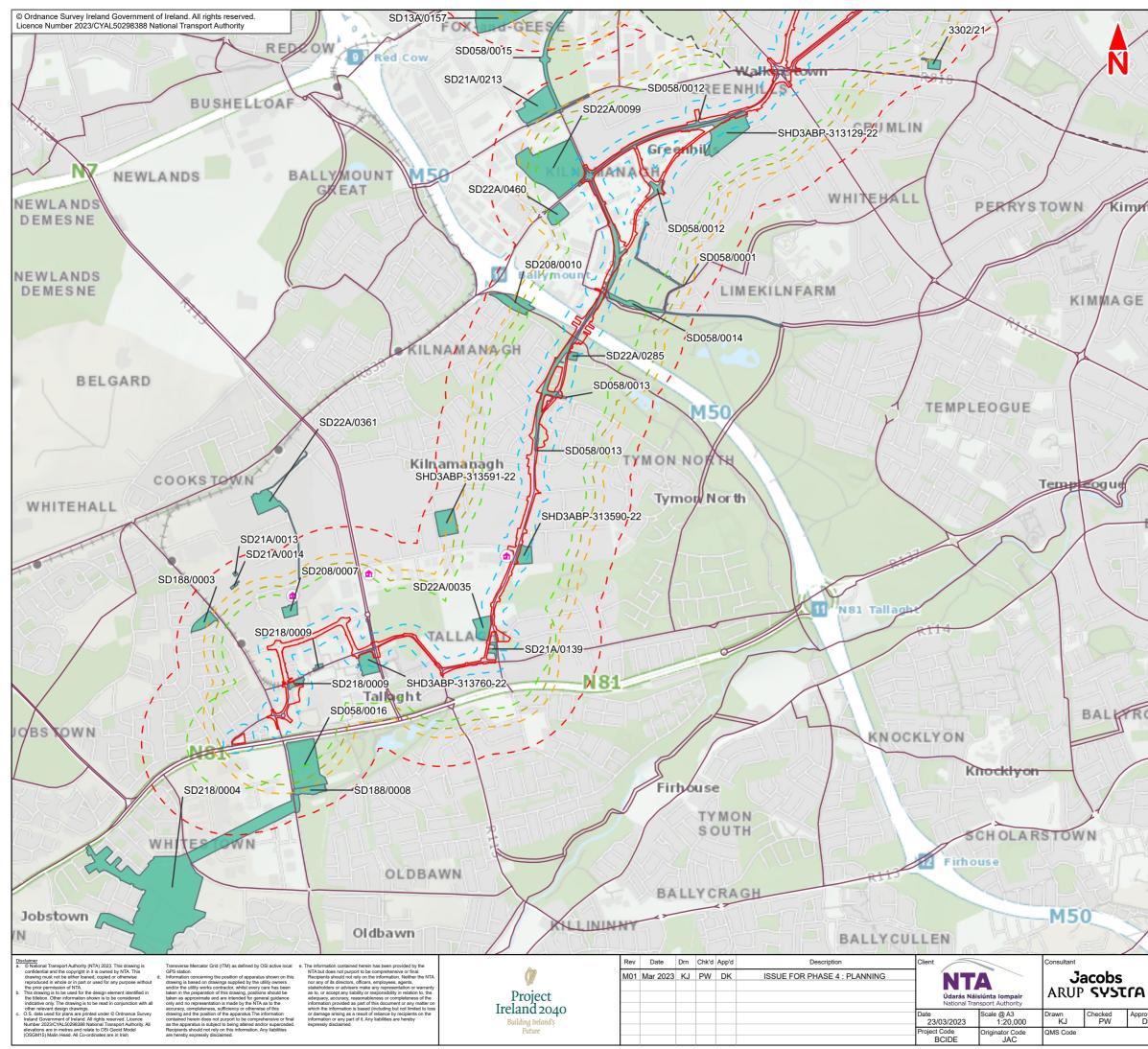
l			
	١		
1	ľ	ì	
l			
1		2	

	Navan Skerrie Skerrie Skerrie Image: Skerrie Skerrie Dublin Bay Dublin Bay Discourse Bay Stategic Housing Development (SHD) Strategic Housing Development (SHD) Never Poddle Flood Alleviation Scheme site (SID) GDA Transport Strategy Park & Rides Large Scale Residential Development (LRD) Artane Lead Service Replacement Works Greater Dublin Area (GDA) Cycle Network Plan Strategic Housing Area (GDA) Cycle Network Plan
	Strategic Infrastructure Development (SID) - Linear
	Strategic Infrastructure Development (SID) Other major project (linear)
	Other major project
	Local authority boundary
	This drawing is not to be used in whole or in part other than for the intended purpose and project as defined on this drawing. Contains Irish Public Sector Data licensed under a Creative Commons Attribution 4.0 International (CC BY 4.0) license.
	0 1 2 3 4 5 km
	BAR SCALE
	CORE BUS CORRIDORS INFRASTRUCTURE WORKS Drawing Title Tallaght/Clondalkin to City Centre Core Bus Corridor Scheme
d	Figure 21.1 Cumulative Effects: Shortlisted Strategic Development and Major Projects
_	Drawing File Name Sheet Number Status Rev

21.2 Cumulative Effects: Shortlisted Planning Applications and other Projects within 500m



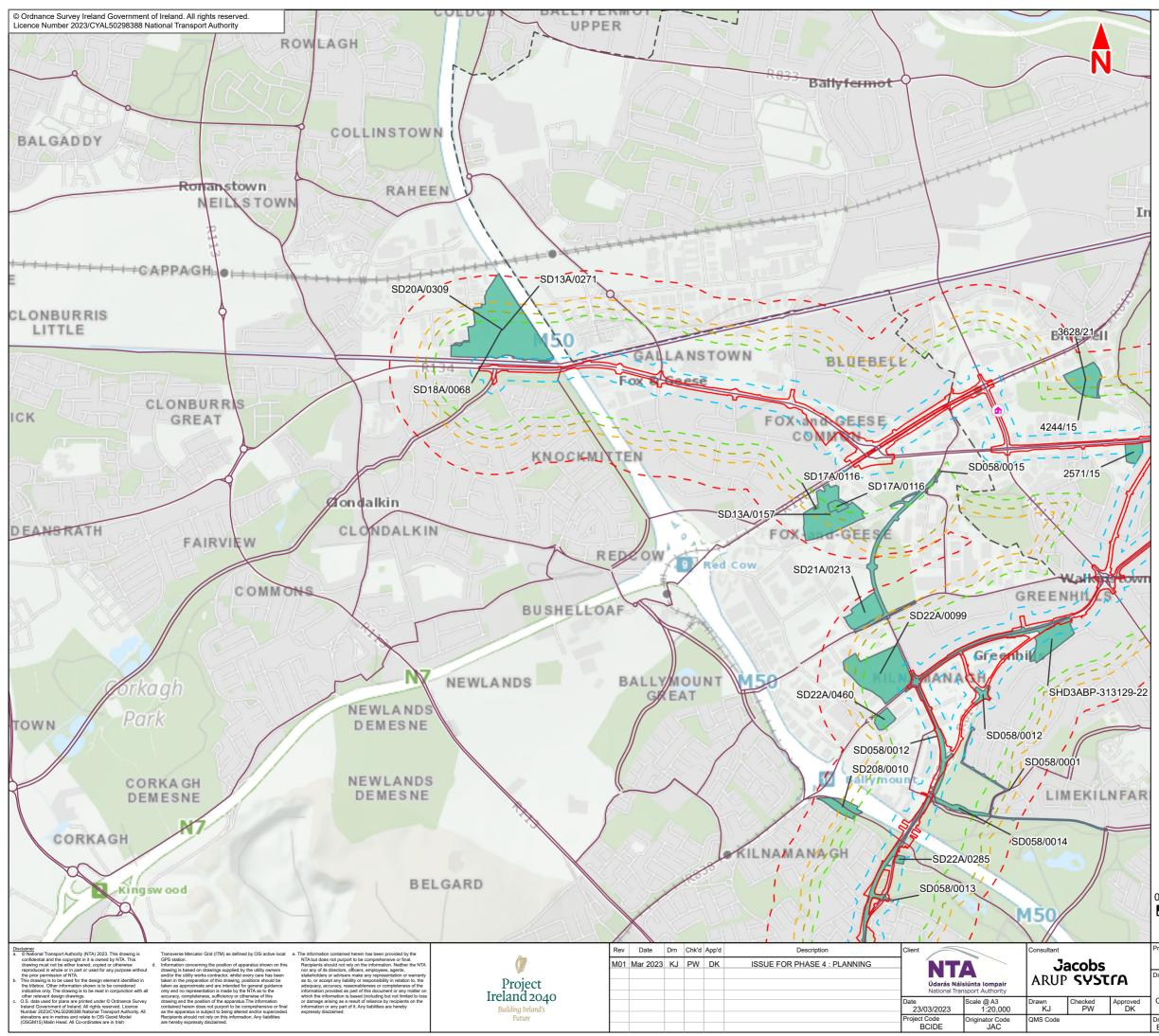




mmag	bth Leixlip Na Newcastle N
GE	Legend : Tallaght/Clondalkin to City Centre Core Bus Corridor Scheme 500m buffer 350m buffer 250m buffer 50m buffer Greater Dublin Area (GDA) Cycle Network Plan (MP 34) Strategic Housing Development (SHD) Local authority boundary Scheme A3 Screened Application
BU	
ROAI	
	This drawing is not to be used in whole or in part other than for the intended purpose and project as defined on this drawing. Contains Irish Public Sector Data licensed under a Creative Commons Attribution 4.0 International (CC BY 4.0) license. 0 0.25 0.5 1 1.5 km
X	BAR SCALE
	Programme Title BUSCONNECTS DUBLIN CORE BUS CORRIDORS INFRASTRUCTURE WORKS

	Drawing rule
	Tallaght/Clondalkin to City Centre Core Bus Corridor Scheme
	Figure 21.2
ved	Cumulative Effects: Shortlisted Planning Applications and other Projects within
ĸ	500m

	Sheet Number	Status	Rev
BCIDE-JAC-ENV_BC-0809_XX_00-DR-GG-0201	1 of 3	A	M01



NB	
th	Frank Att 1
Leixlip N4	Dublin
lbridge	Dublin 3
Newcastle	ATTA
S pe	M50 N31
SK	
CALLY.	Bra

Legend :

7 -

F 1

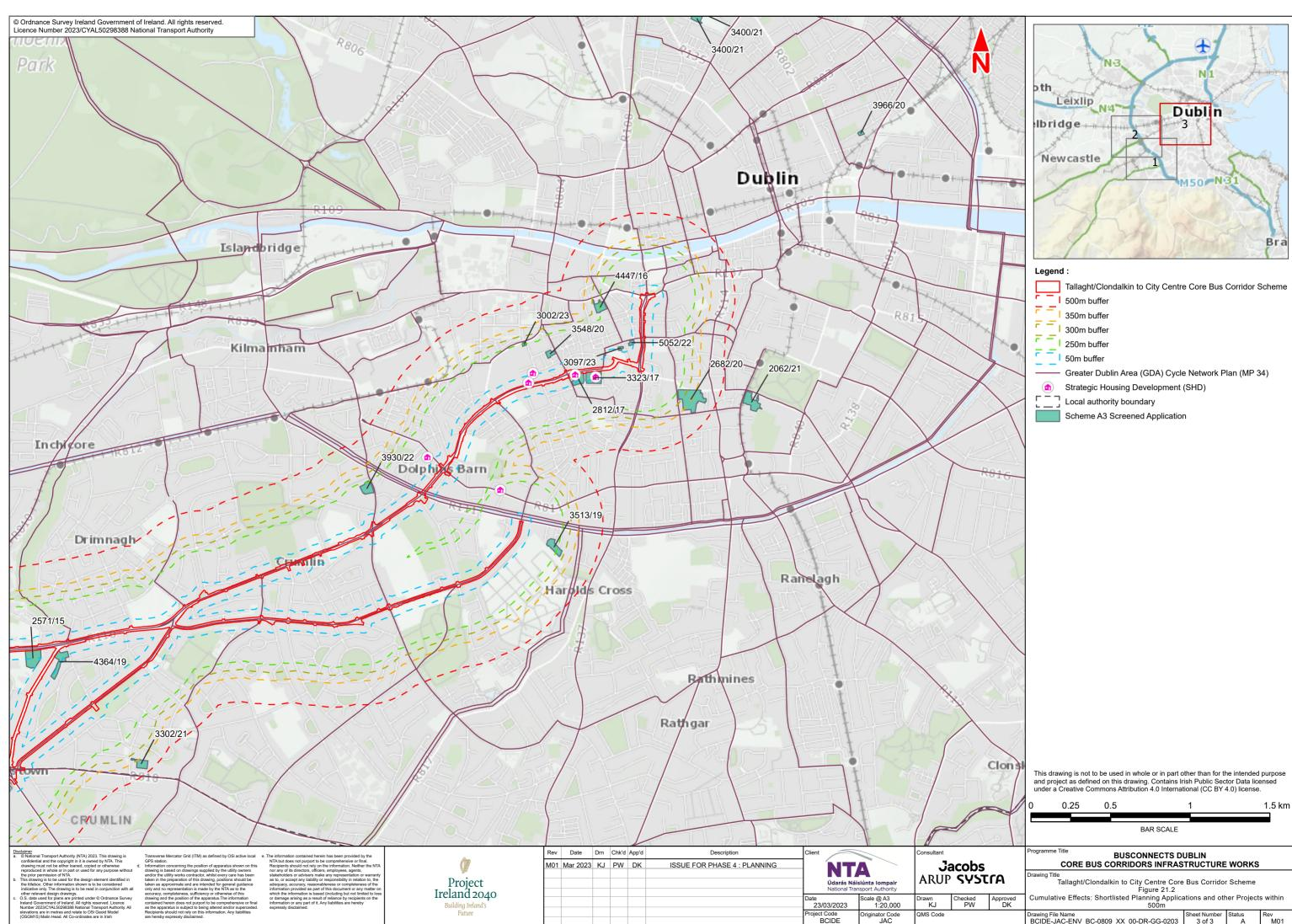
	Tallaght/Clondalkin to City Centre Core Bus Corridor Scheme
	500m buffer
2	350m buffer
2	300m buffer

- 250m buffer
- 50m buffer
- Greater Dublin Area (GDA) Cycle Network Plan (MP 34)
- **Strategic Housing Development (SHD)**
- Local authority boundary
- Scheme A3 Screened Application

and	project as defir	ned on this drawi	ole or in part other than for the ng. Contains Irish Public Secto on 4.0 International (CC BY 4.	or Data licensed
0	0.25	0.5	1	1.5 km

BAR SCALE			
Programme Title BUSCONNECTS DUBLIN			
CORE BUS CORRIDORS INFRASTRUCTURE WORKS			
Drawing Title			
Tallaght/Clondalkin to City Centre Core Bus Corridor Scheme			
Figure 21.2			
Cumulative Effects: Shortlisted Planning Applications and other Projects within			

Drawing File Name BCIDE-JAC-ENV BC-0809 XX 00-DR-GG-0202	Status A	Rev M01	



	Drawing Title
	Tallaght/Clondalkin to City Centre Core Bus Corridor Scher
	Figure 21.2
	Cumulative Effects: Shortlisted Planning Applications and other Pro
Ж	500m

Drawing File Name BCIDE-JAC-ENV_BC-0809_XX_00-DR-GG-0203	Sheet Number 3 of 3	Status A	Rev M01



Údarás Náisiúnta Iompair National Transport Authority

National Transport Authority Dún Scéine Harcourt Lane Dublin 2 D02 WT20





Project Ireland 2040 Building Ireland's Future