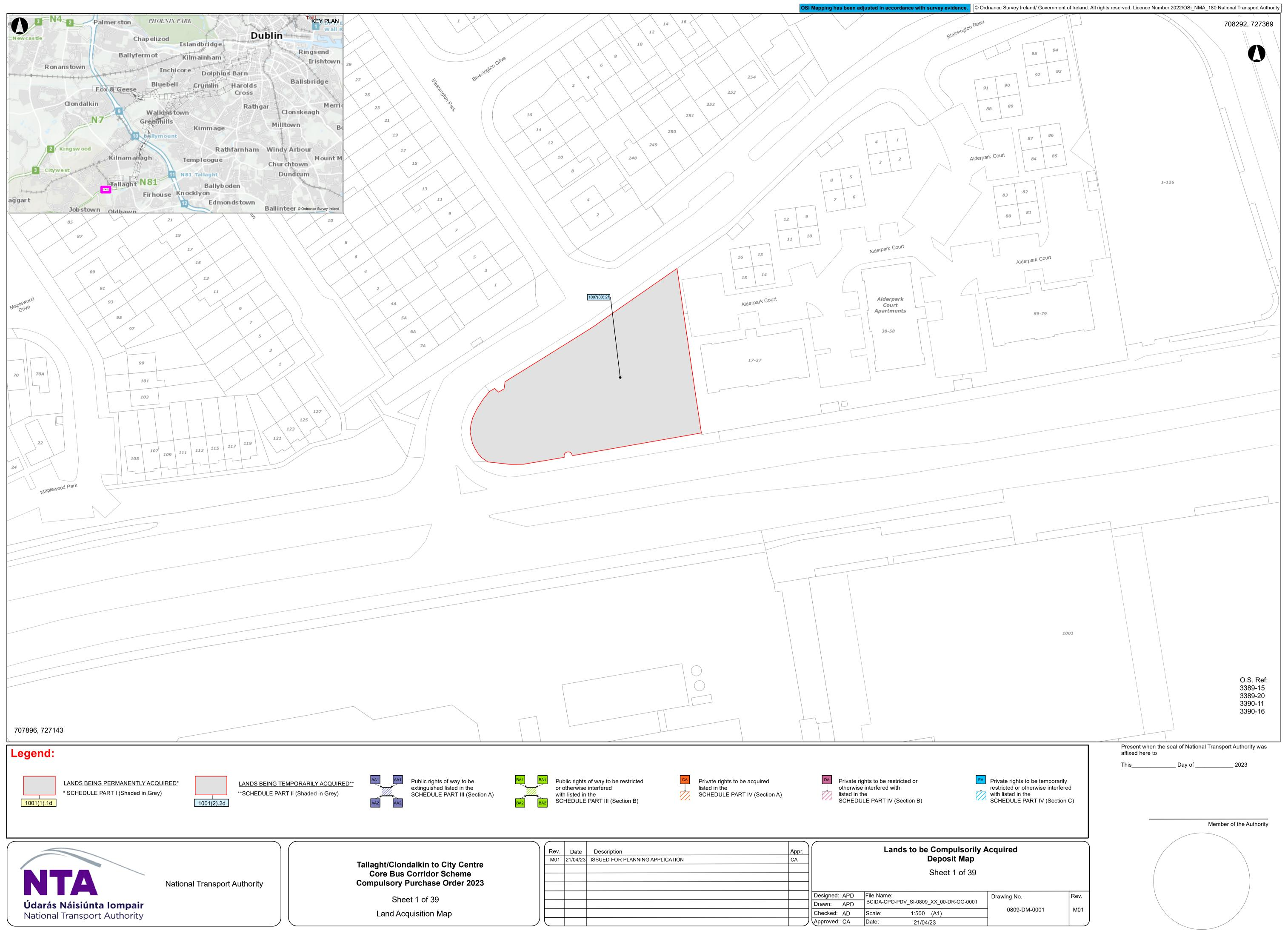
Tallaght / Clondalkin to City Centre Core Bus Corridor Scheme

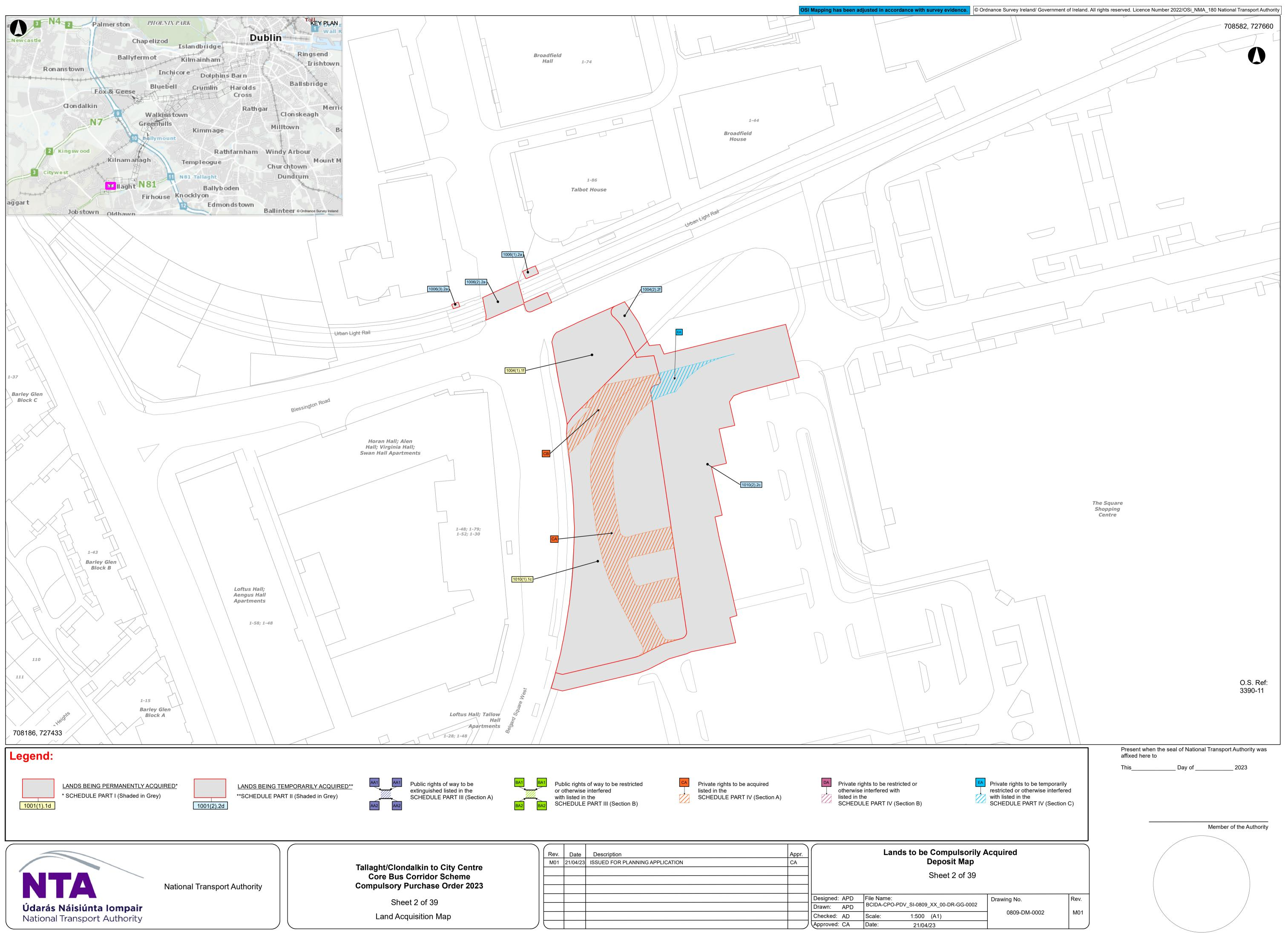
Compulsory Purchase Order

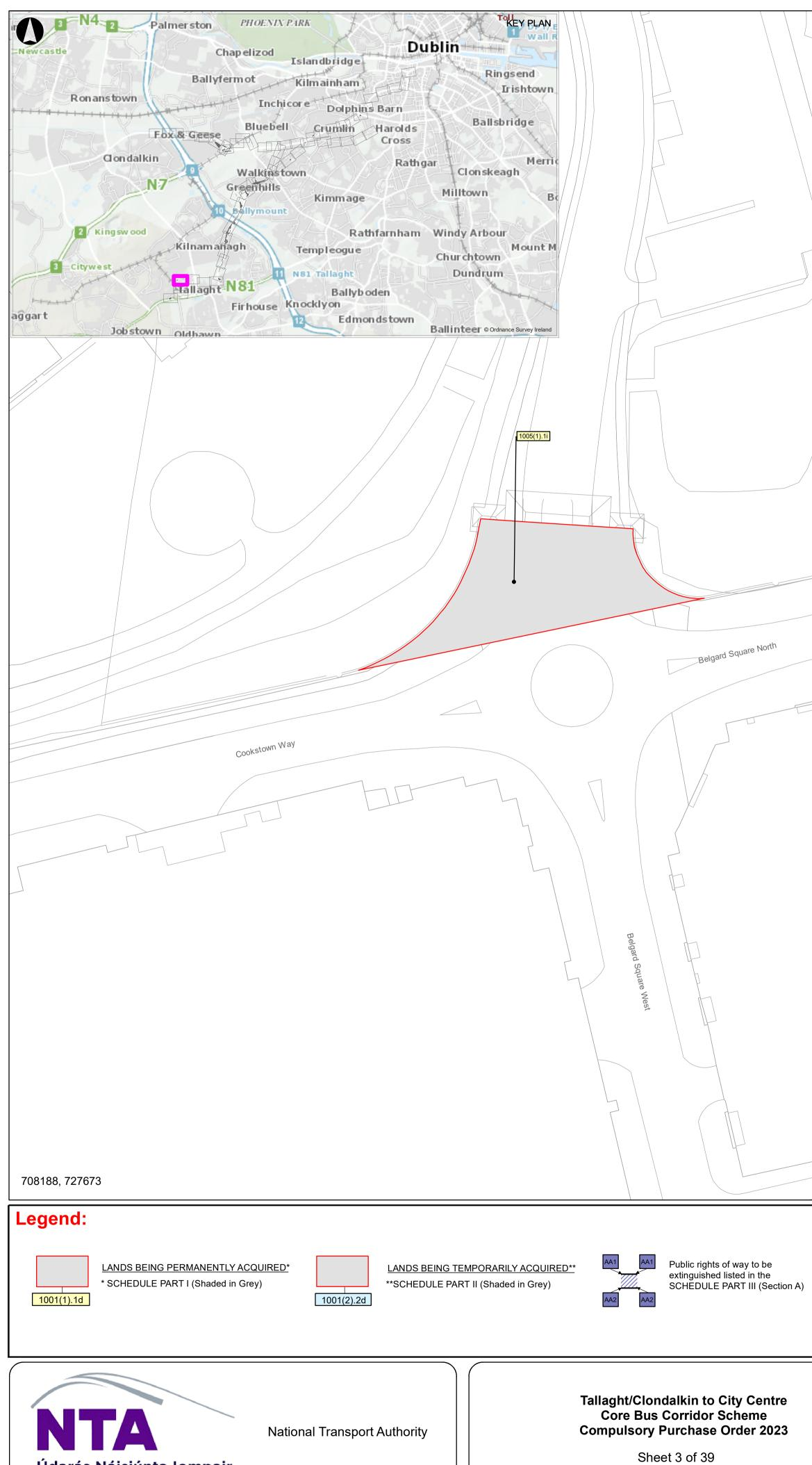
Deposit Maps







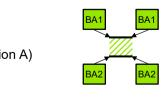




Údarás Náisiúnta lompair National Transport Authority

Land Acquisition Map

	OSIMon	ping has been adjusted in accordance w	
	Exchange Hall		
orth			
Alexander House 1-153		Chamber House	
Broadfield 1-74 Hall			



Public rights of way to be restricted or otherwise interfered with listed in the SCHEDULE PART III (Section B)



Private rights to be acquired listed in the SCHEDULE PART IV (Section A)

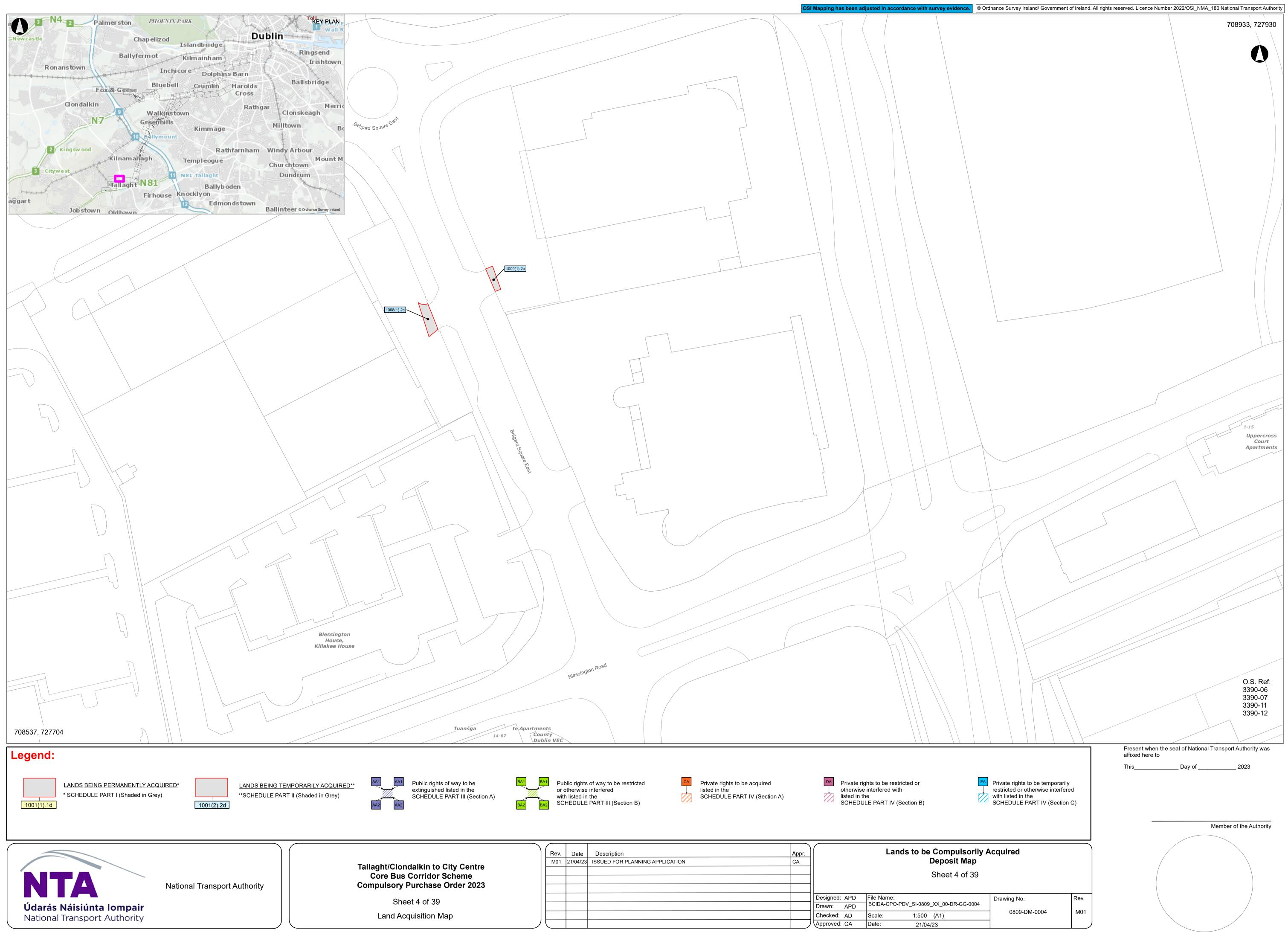


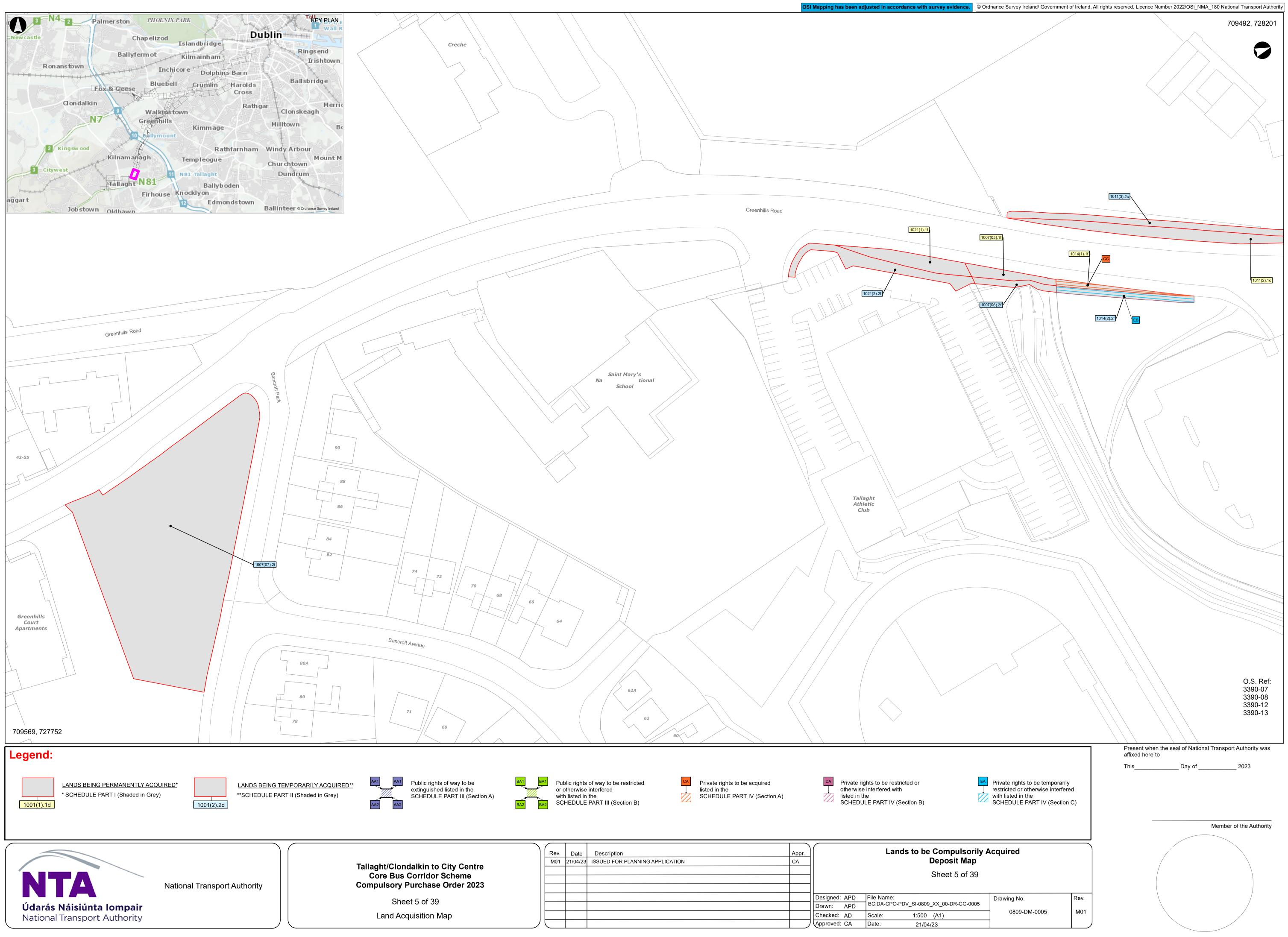
Private rights to be restricted or otherwise interfered with
listed in the
SCHEDULE PART IV (Section B)

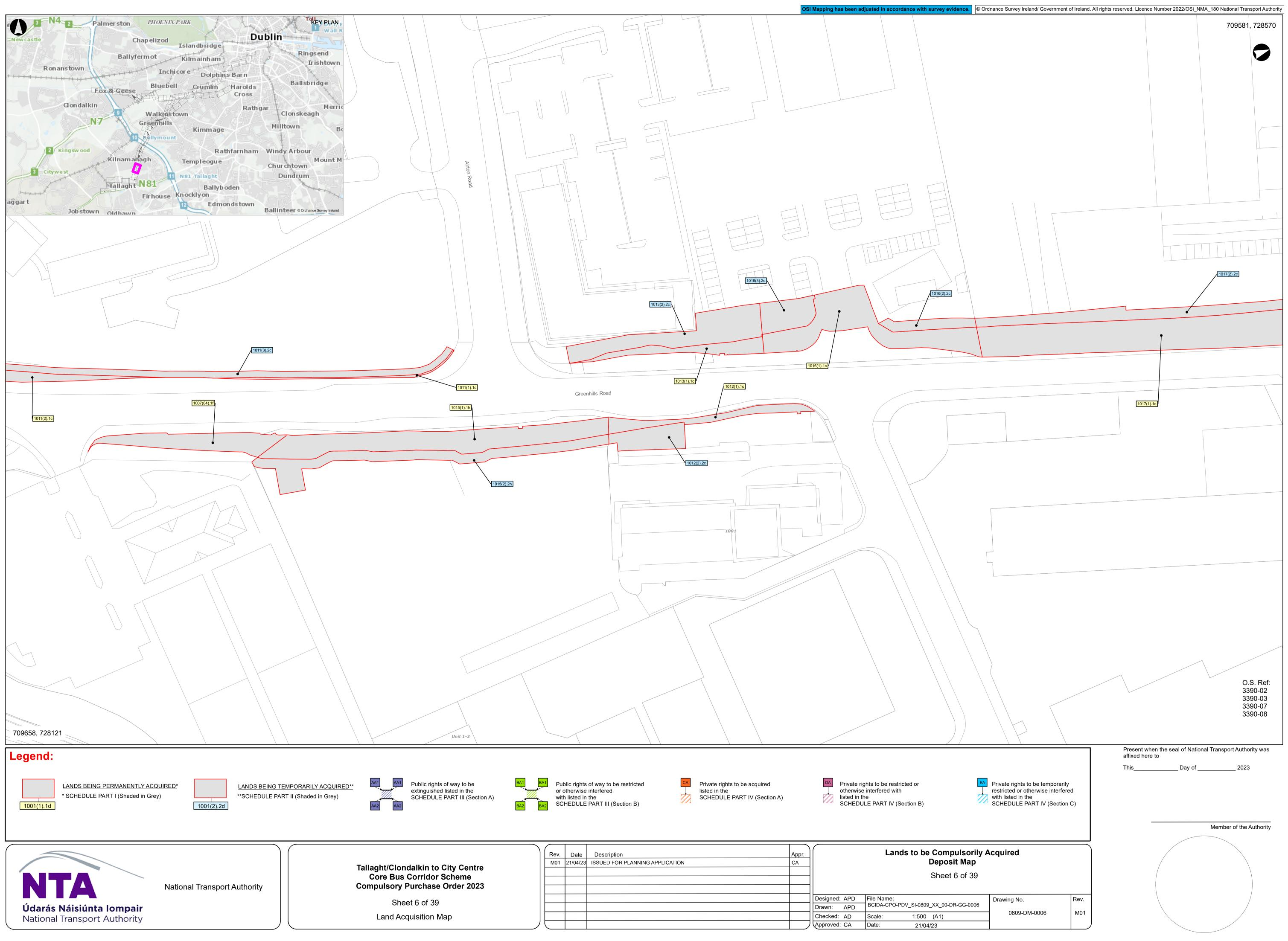


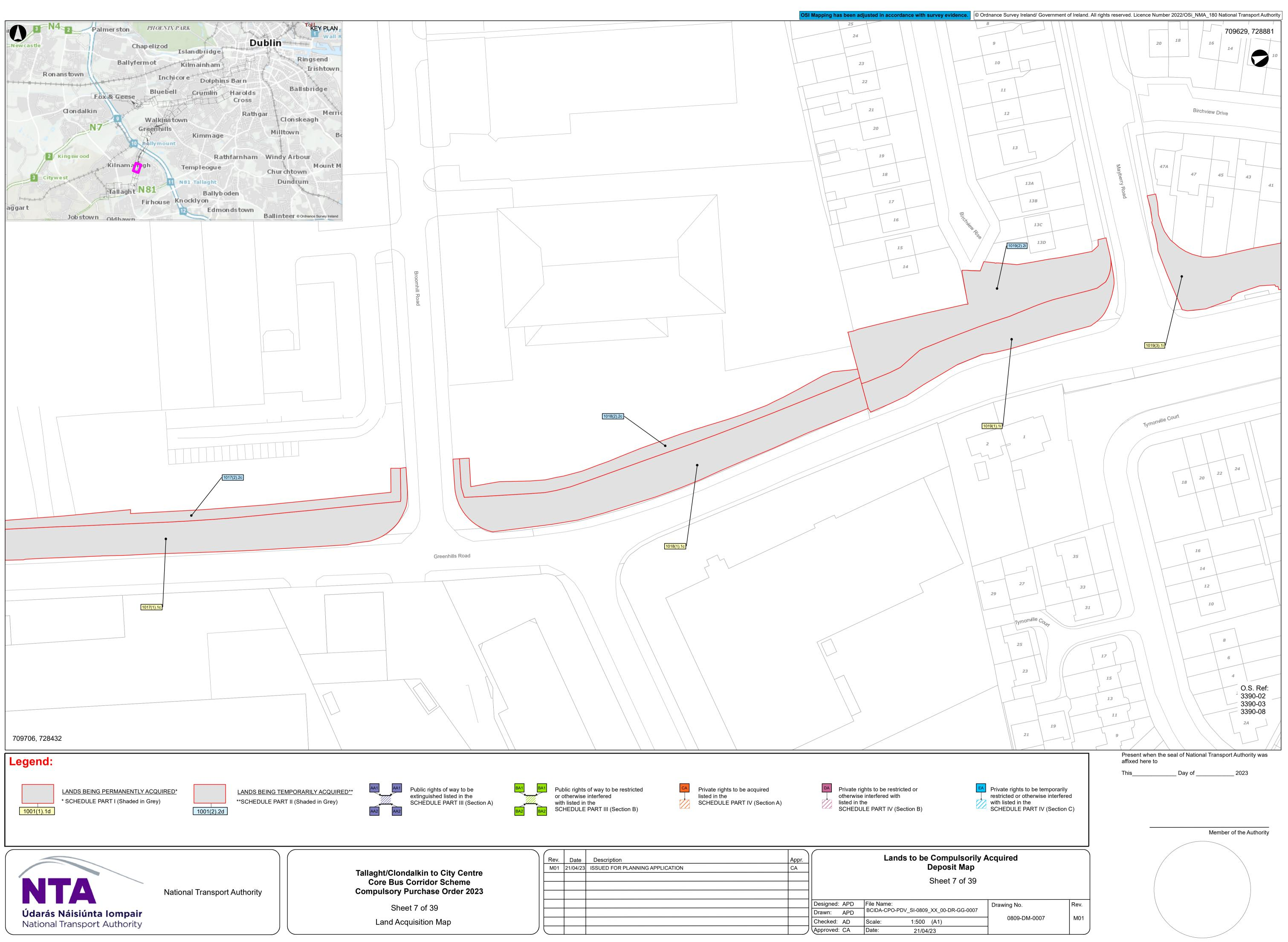
Lands to be Compulsorily Acquired Deposit Map
 Rev.
 Date
 Description

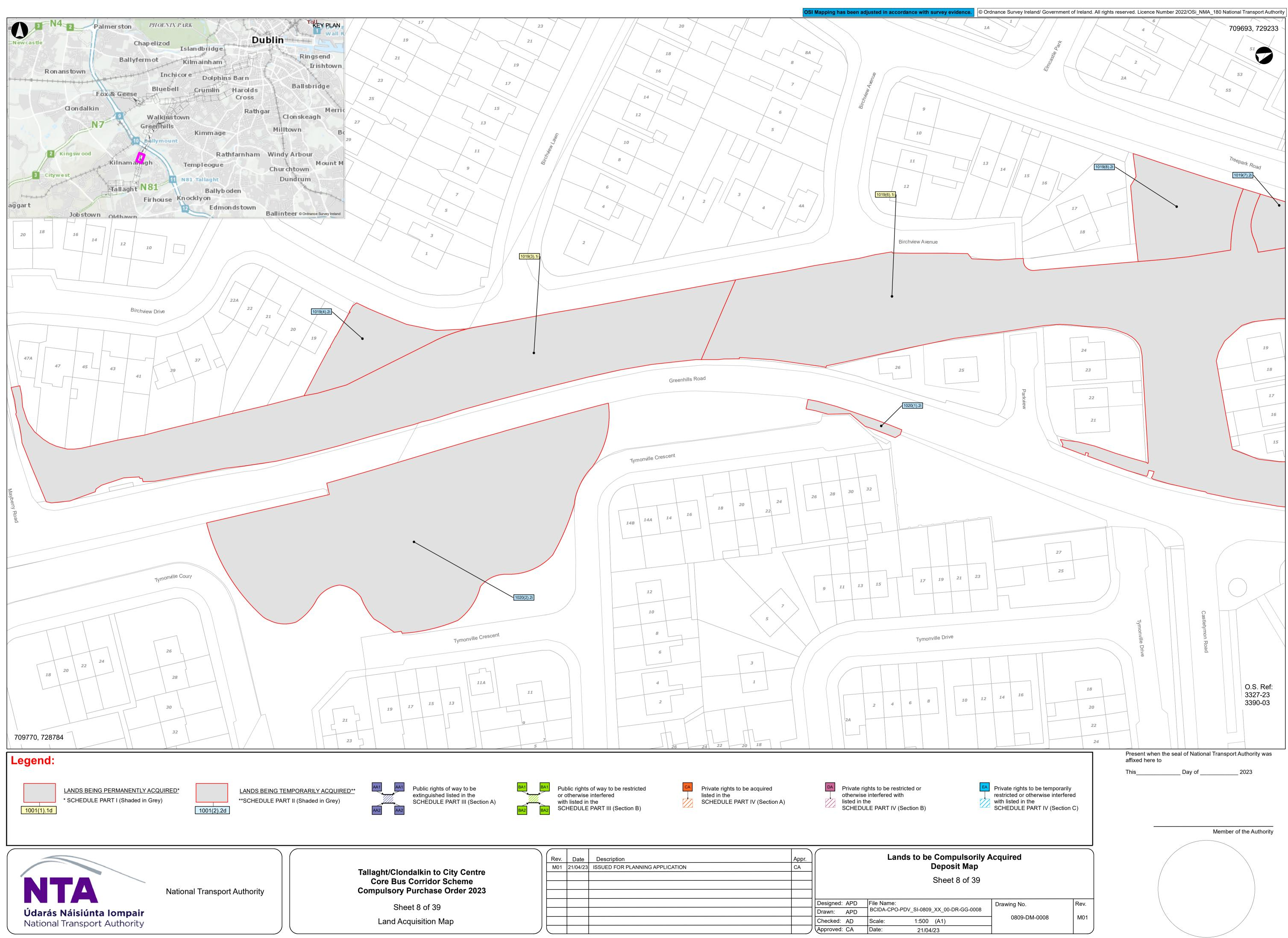
 M01
 21/04/23
 ISSUED FOR PLANNING APPLICATION
 Appr. CA Sheet 3 of 39 Designed: APD File Name: BCIDA-CPO-PDV_SI-0809_XX_00-DR-GG-0003 Drawn: APD 1:500 (A1) Checked: AD Scale: Approved: CA Date: 21/04/23

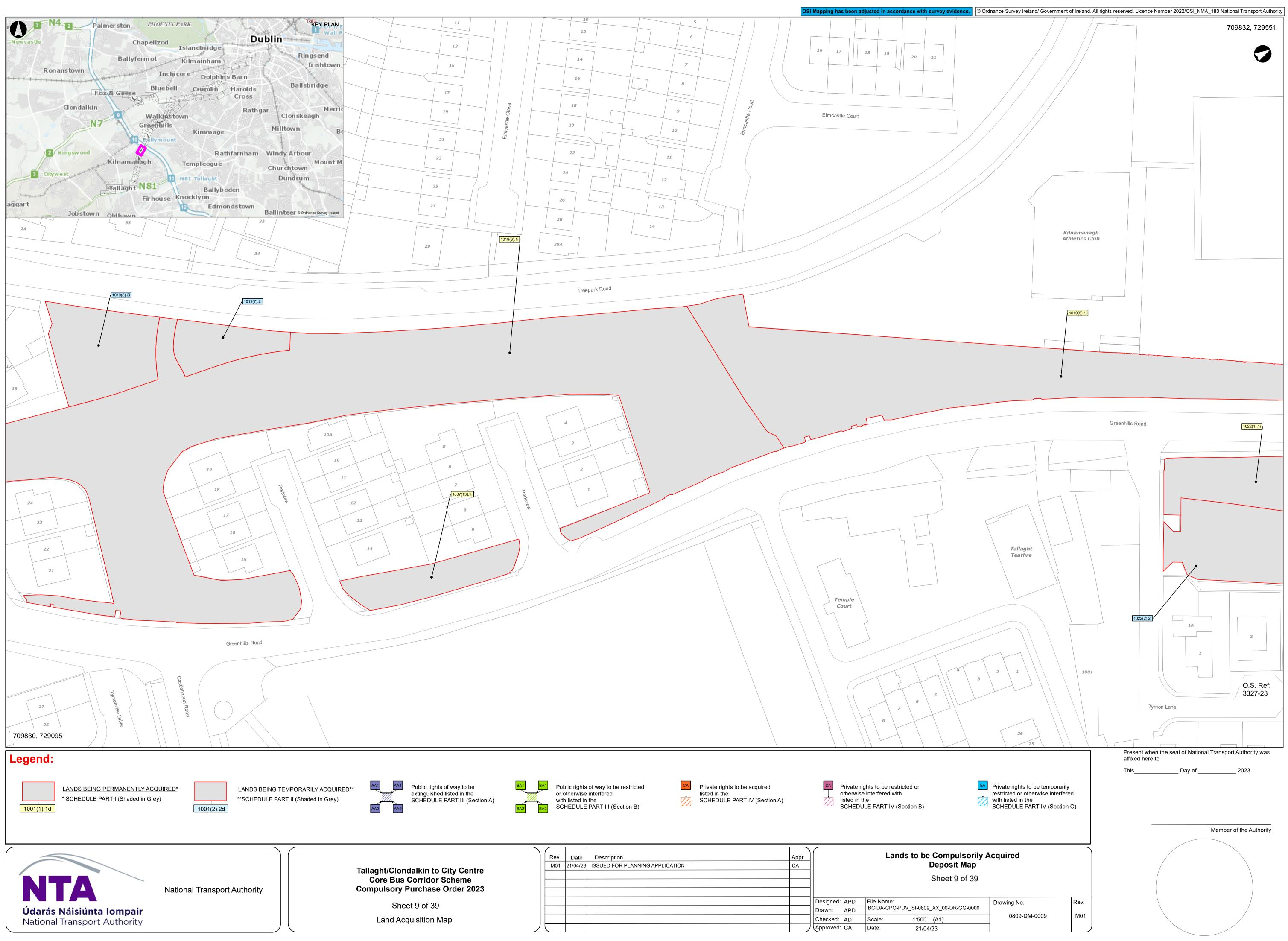


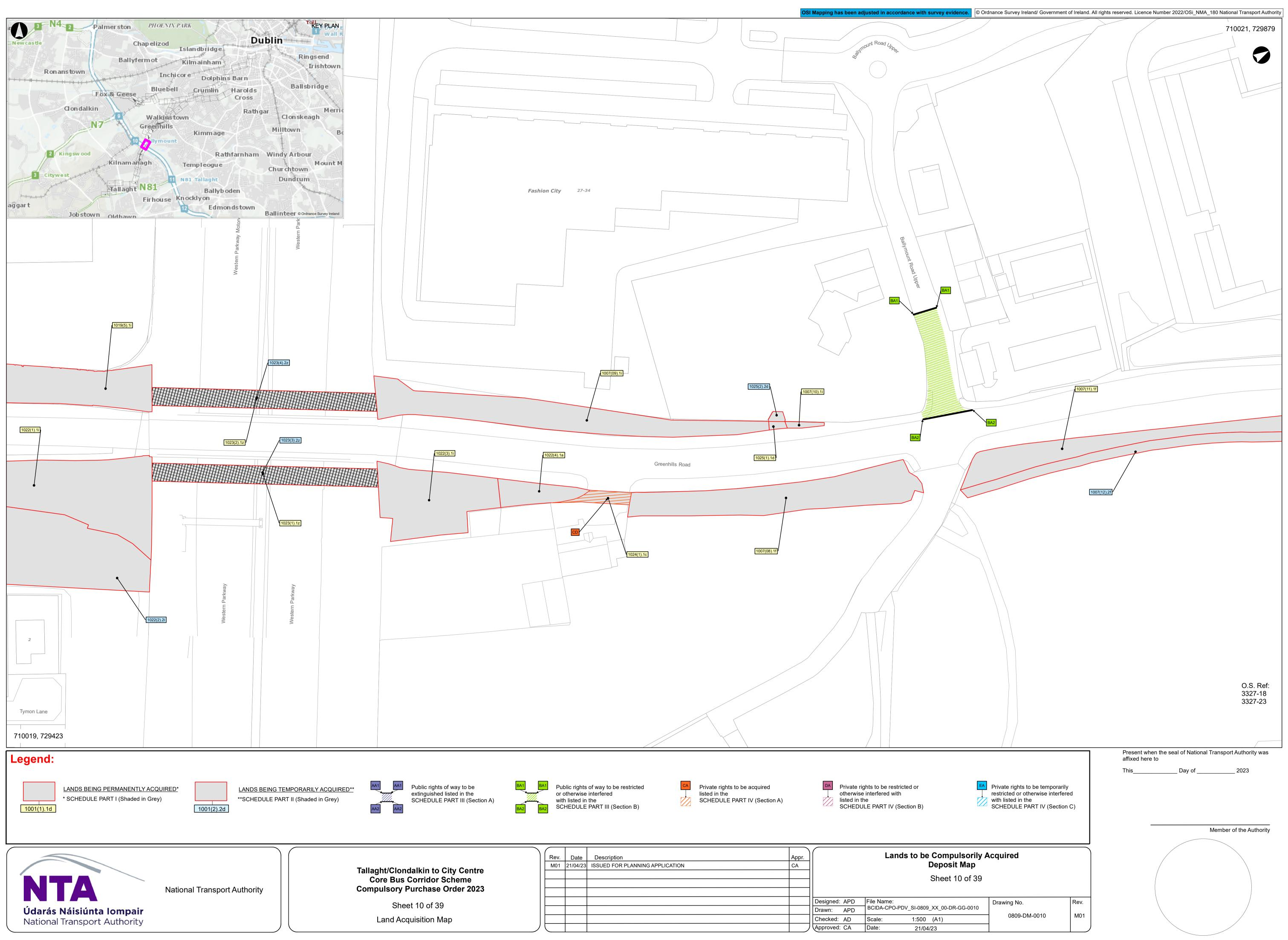


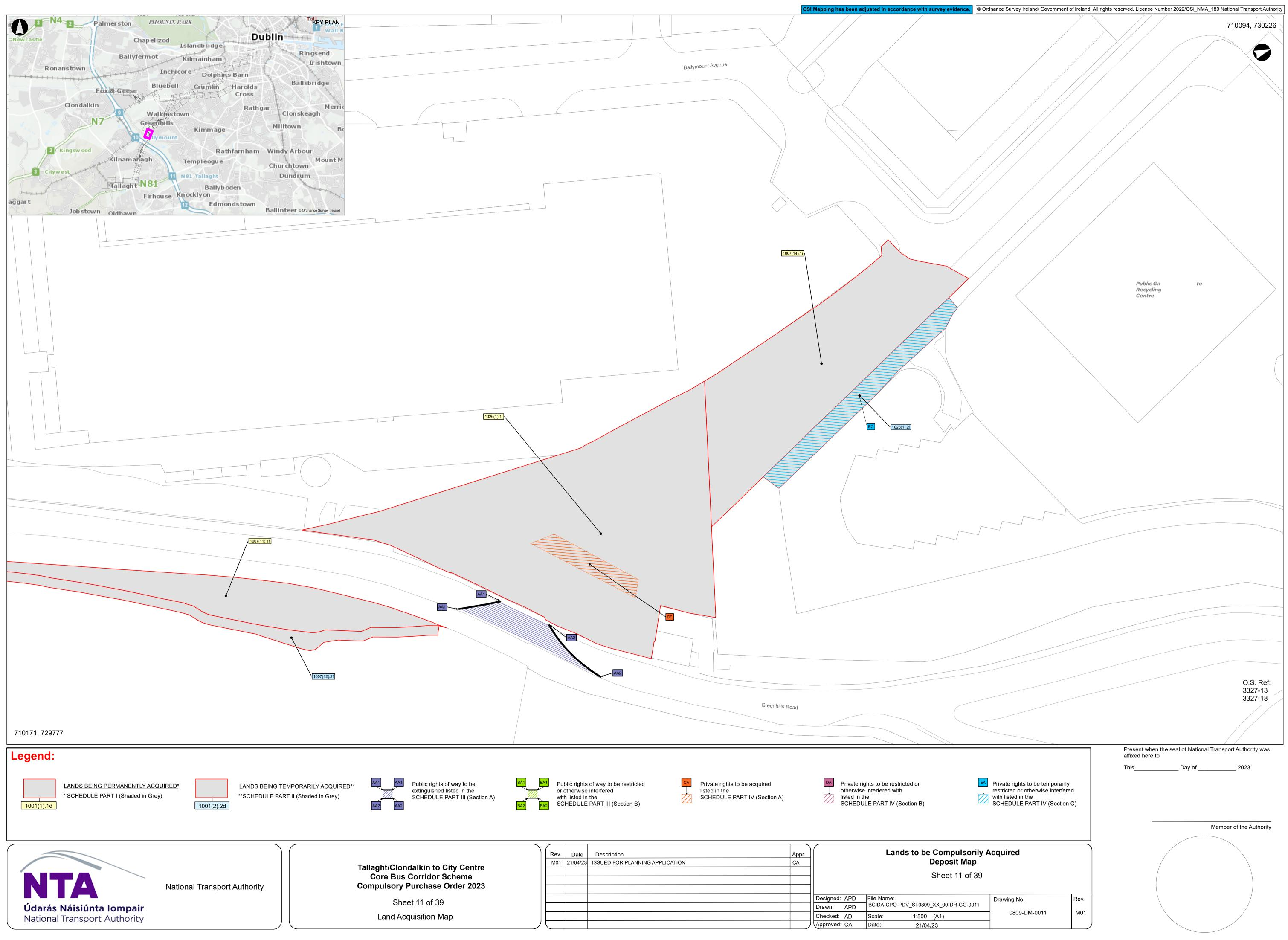


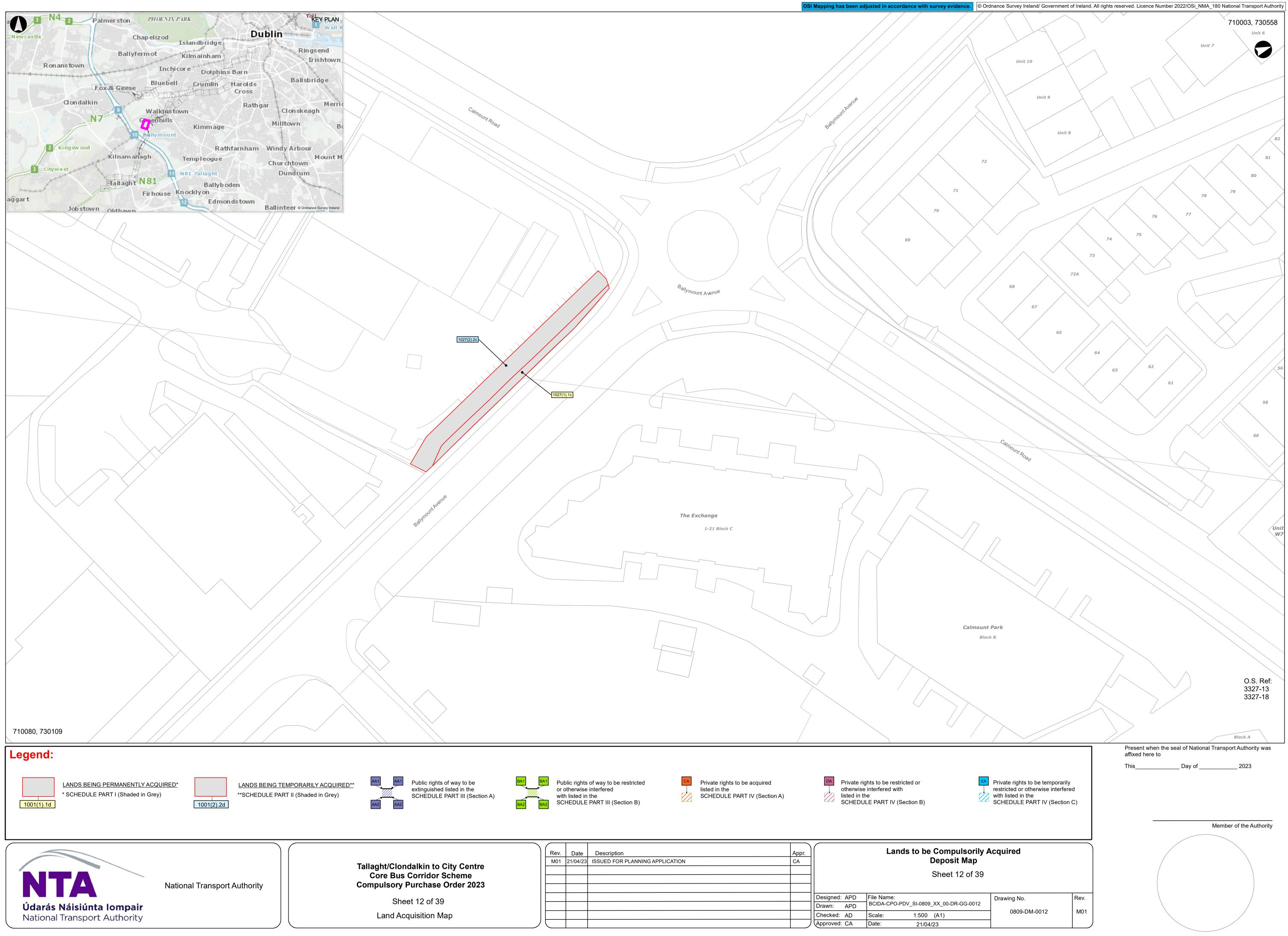


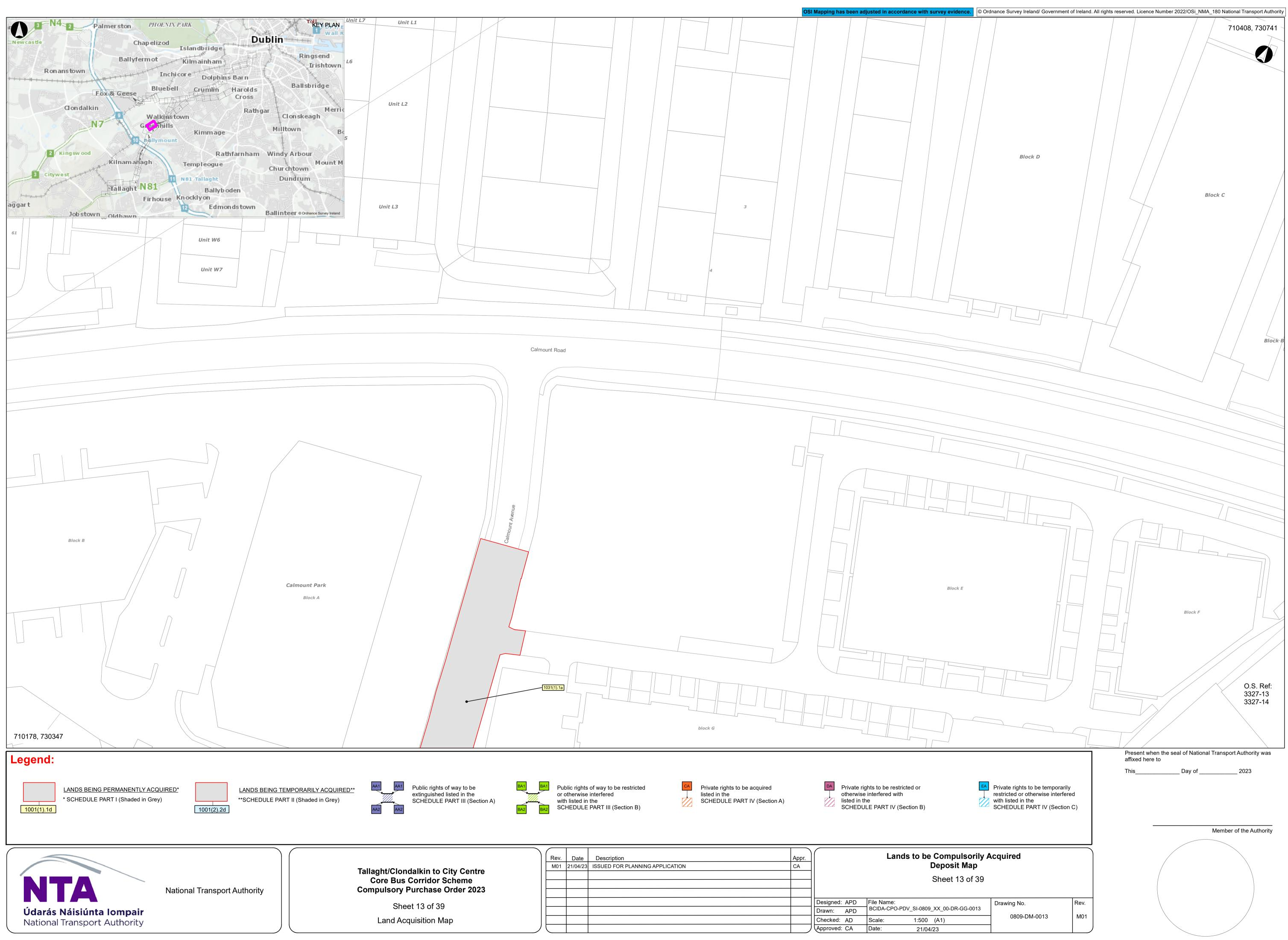


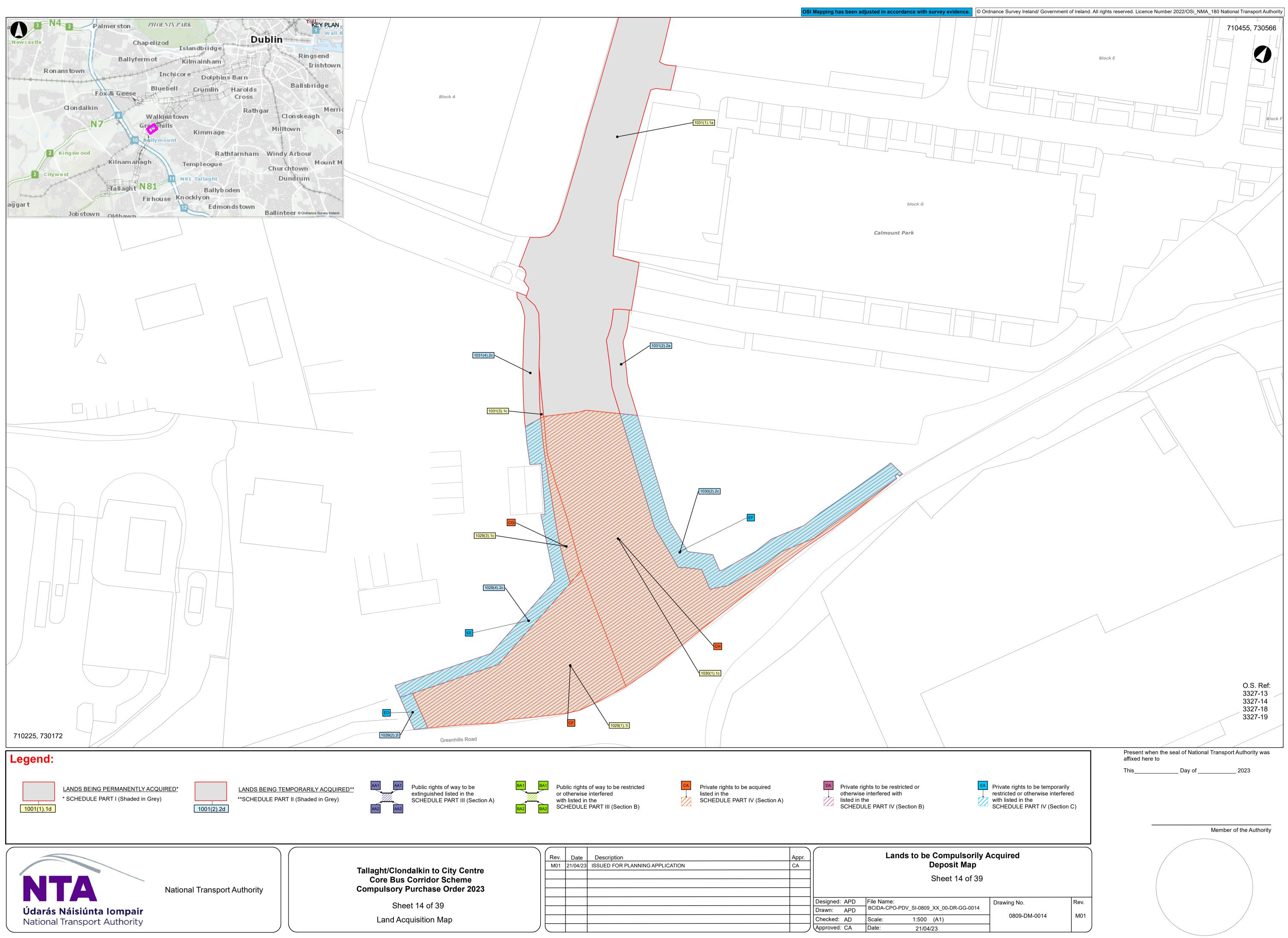


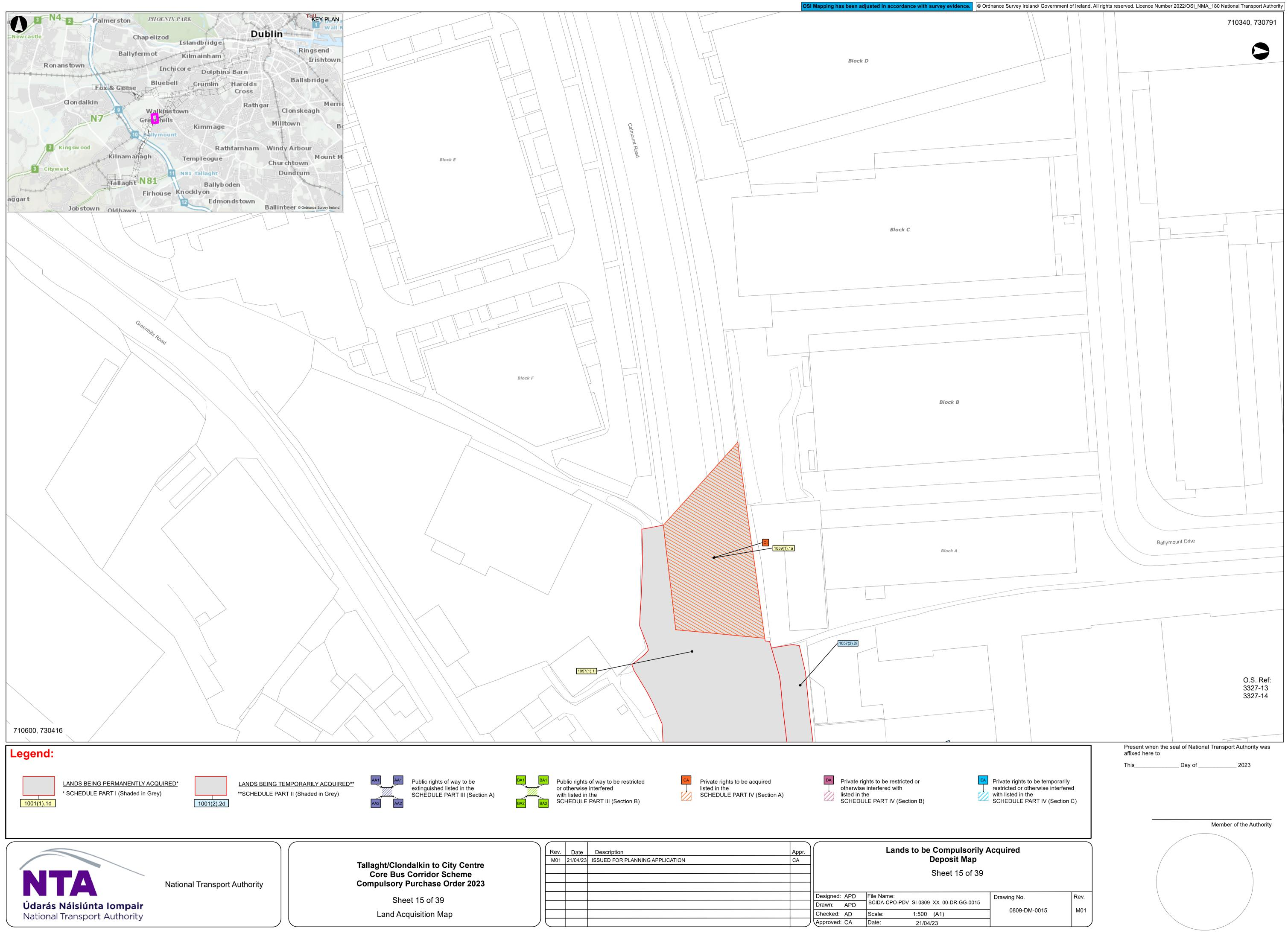


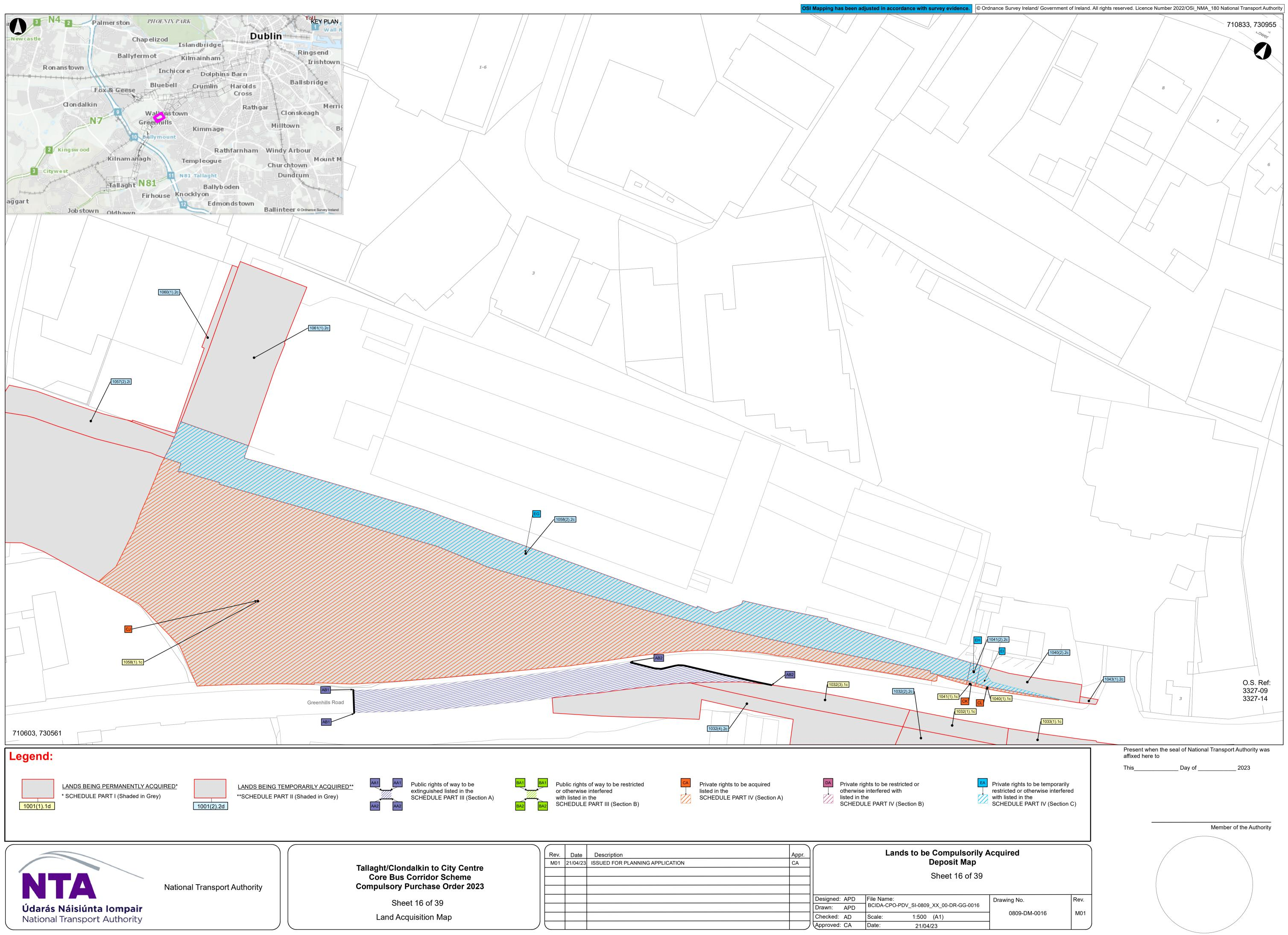


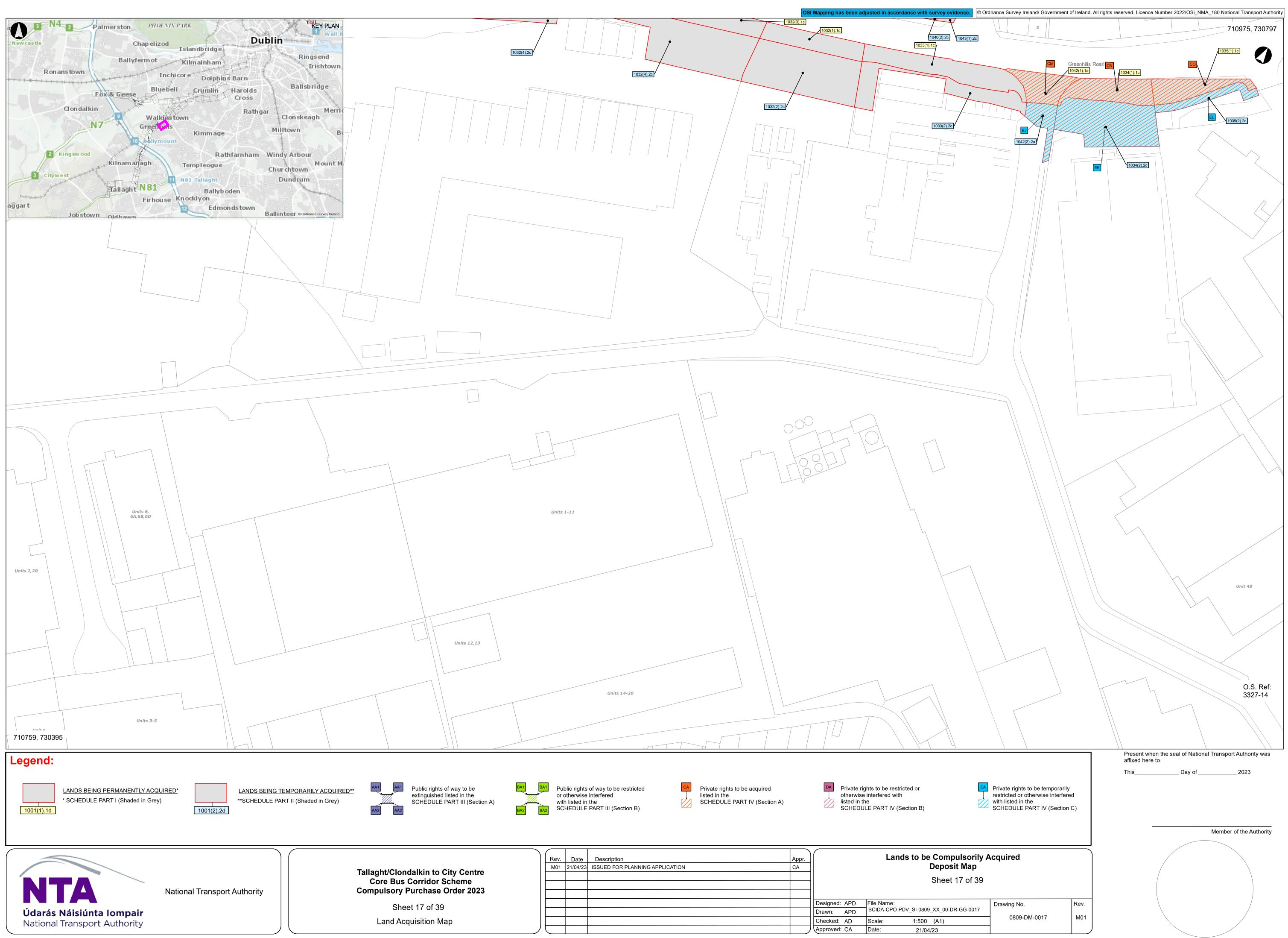


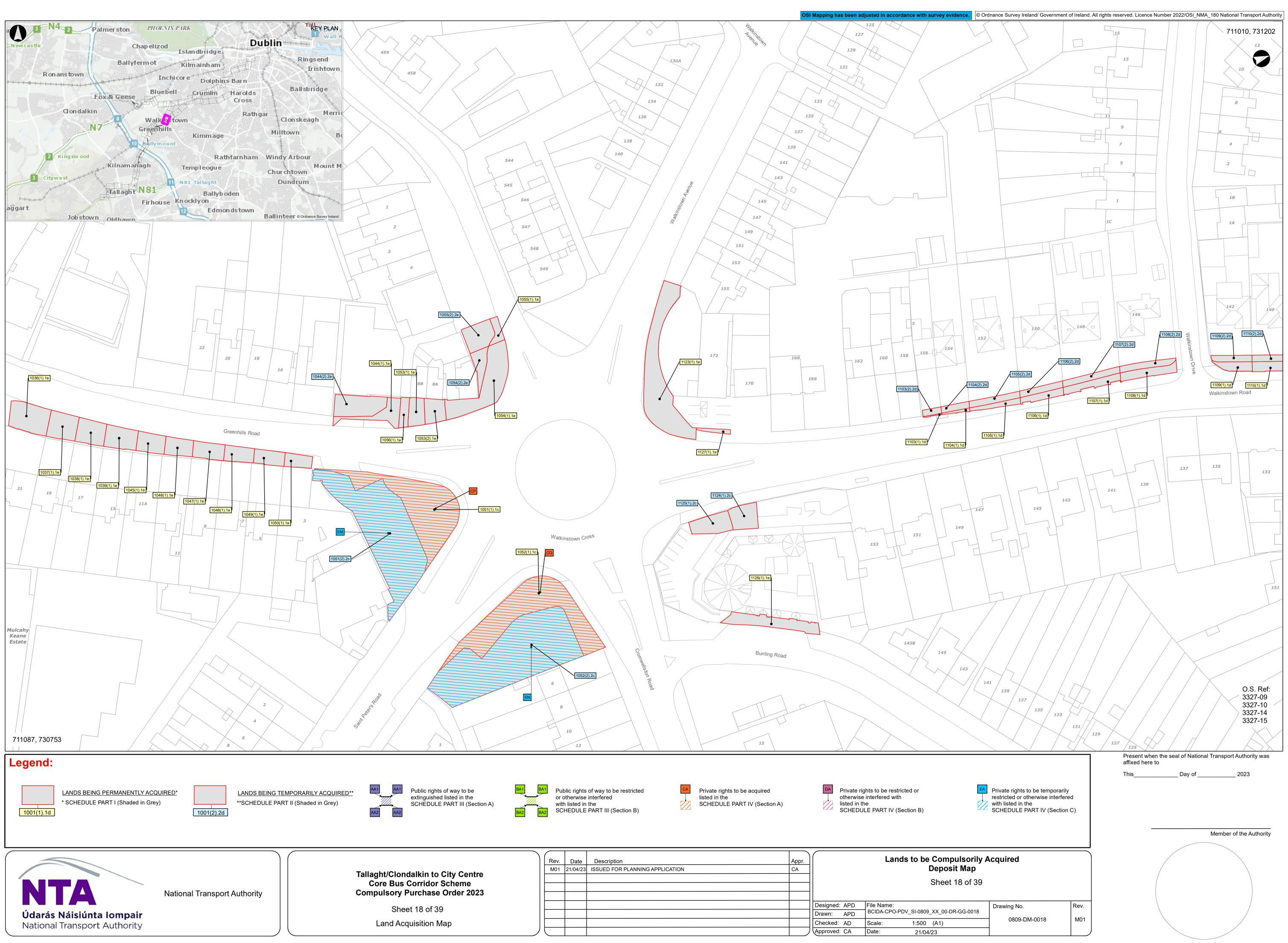


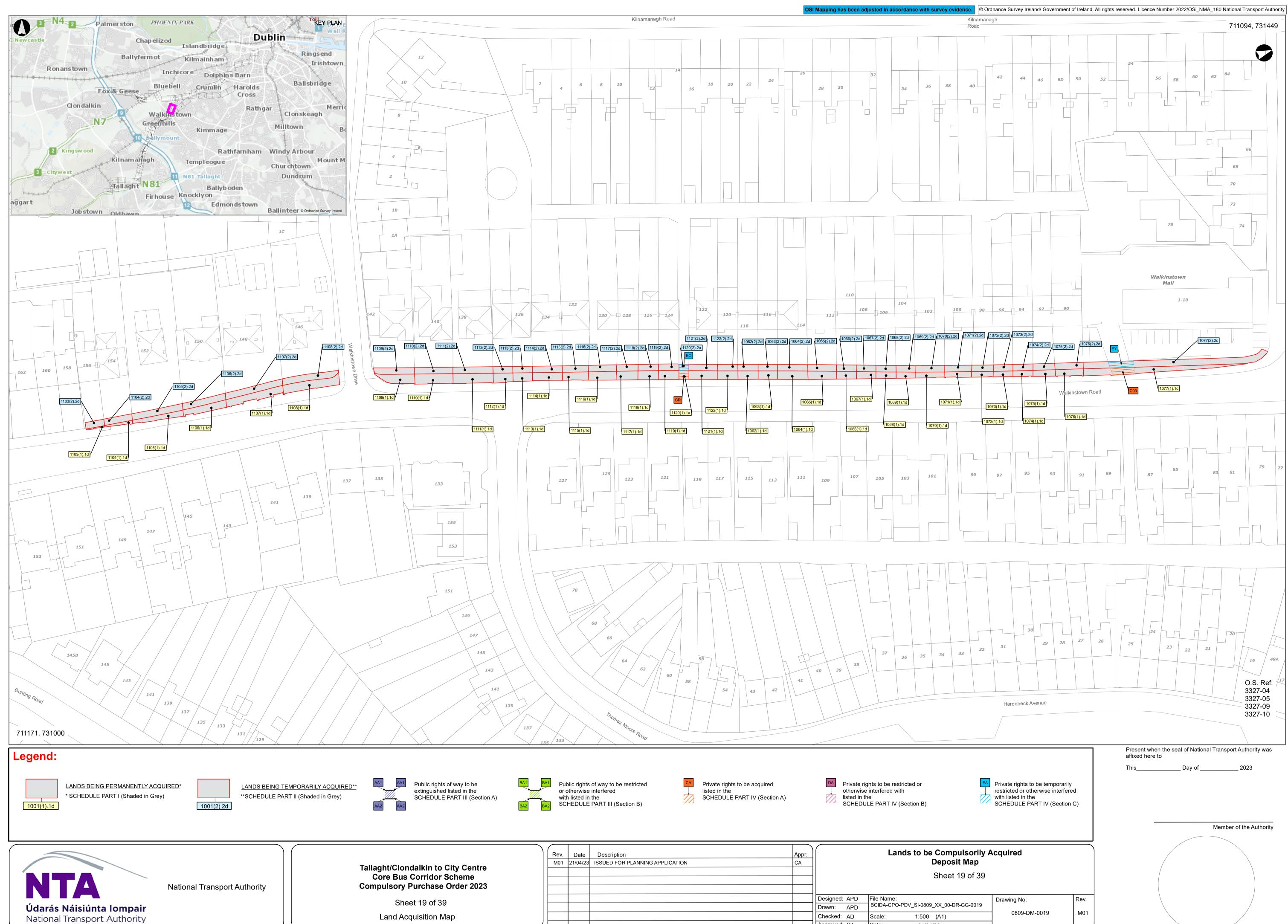




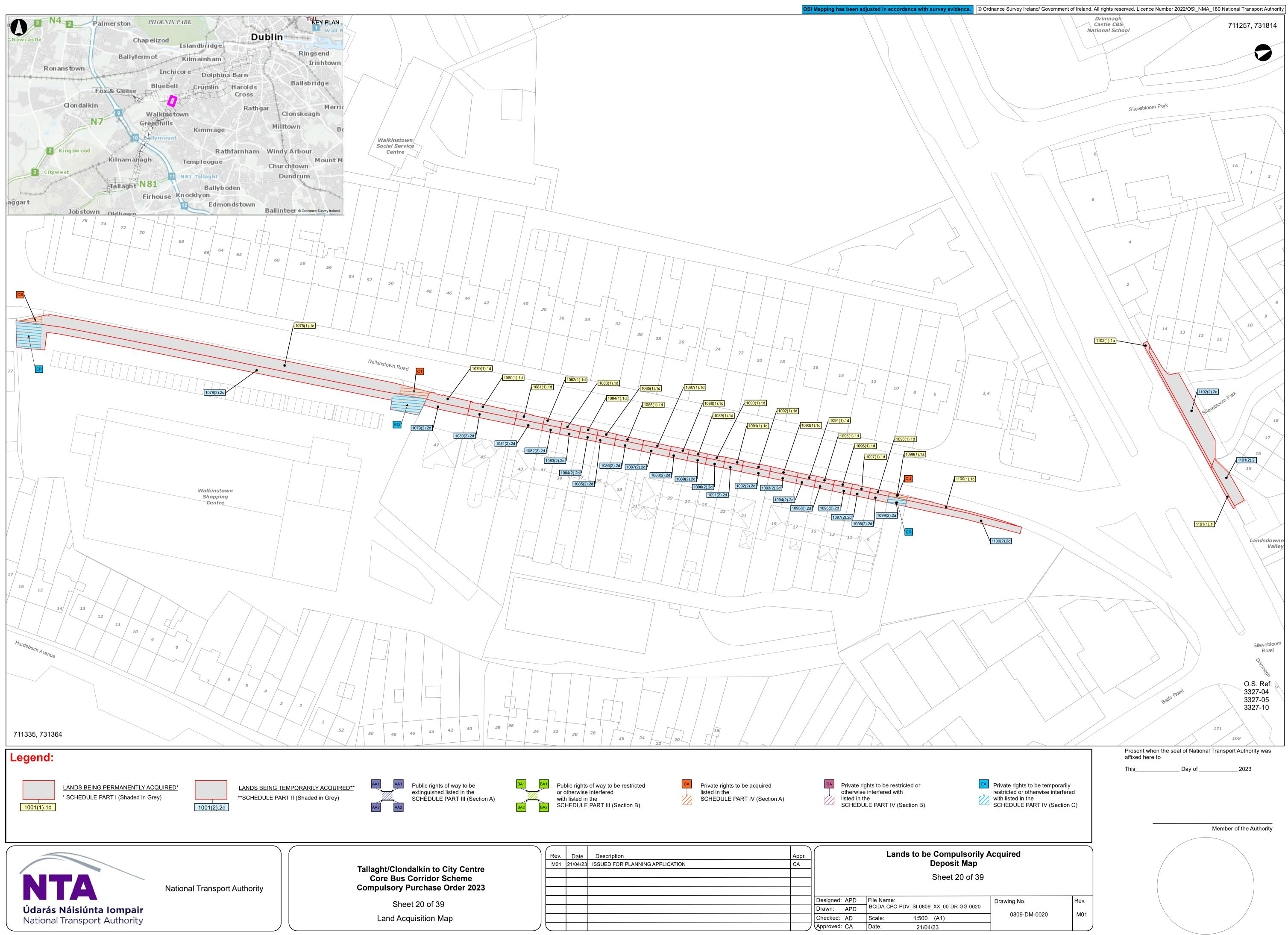


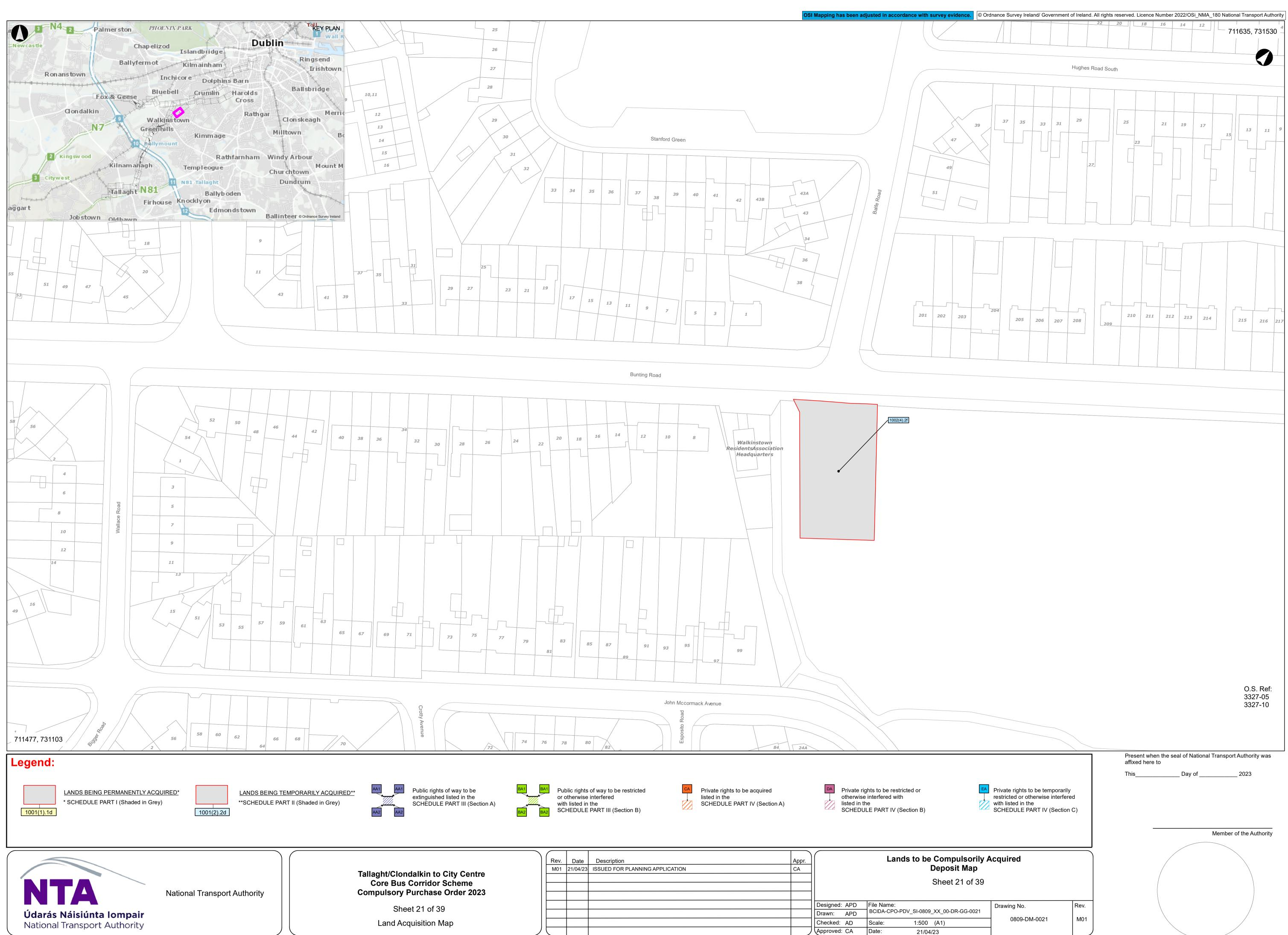




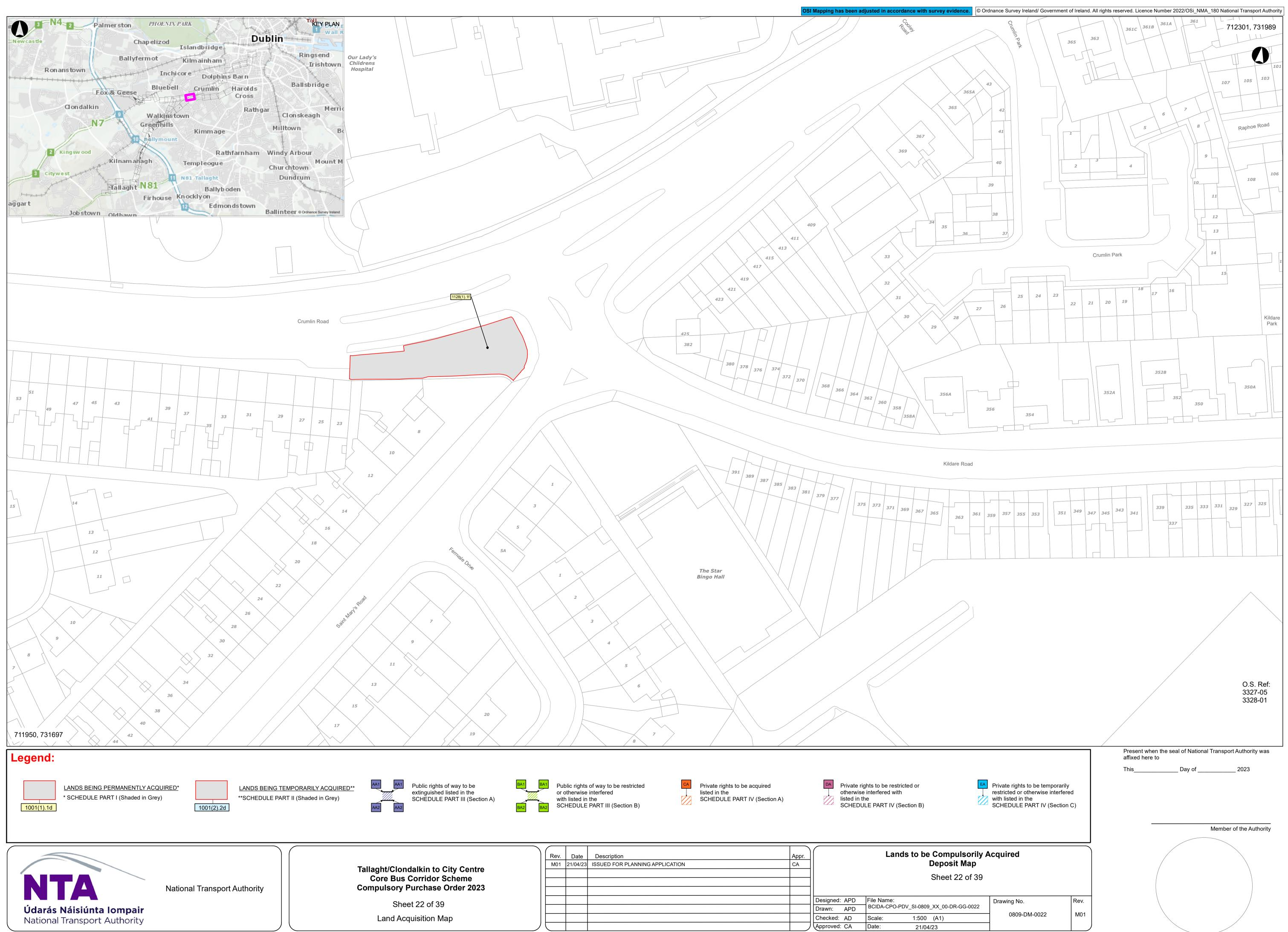


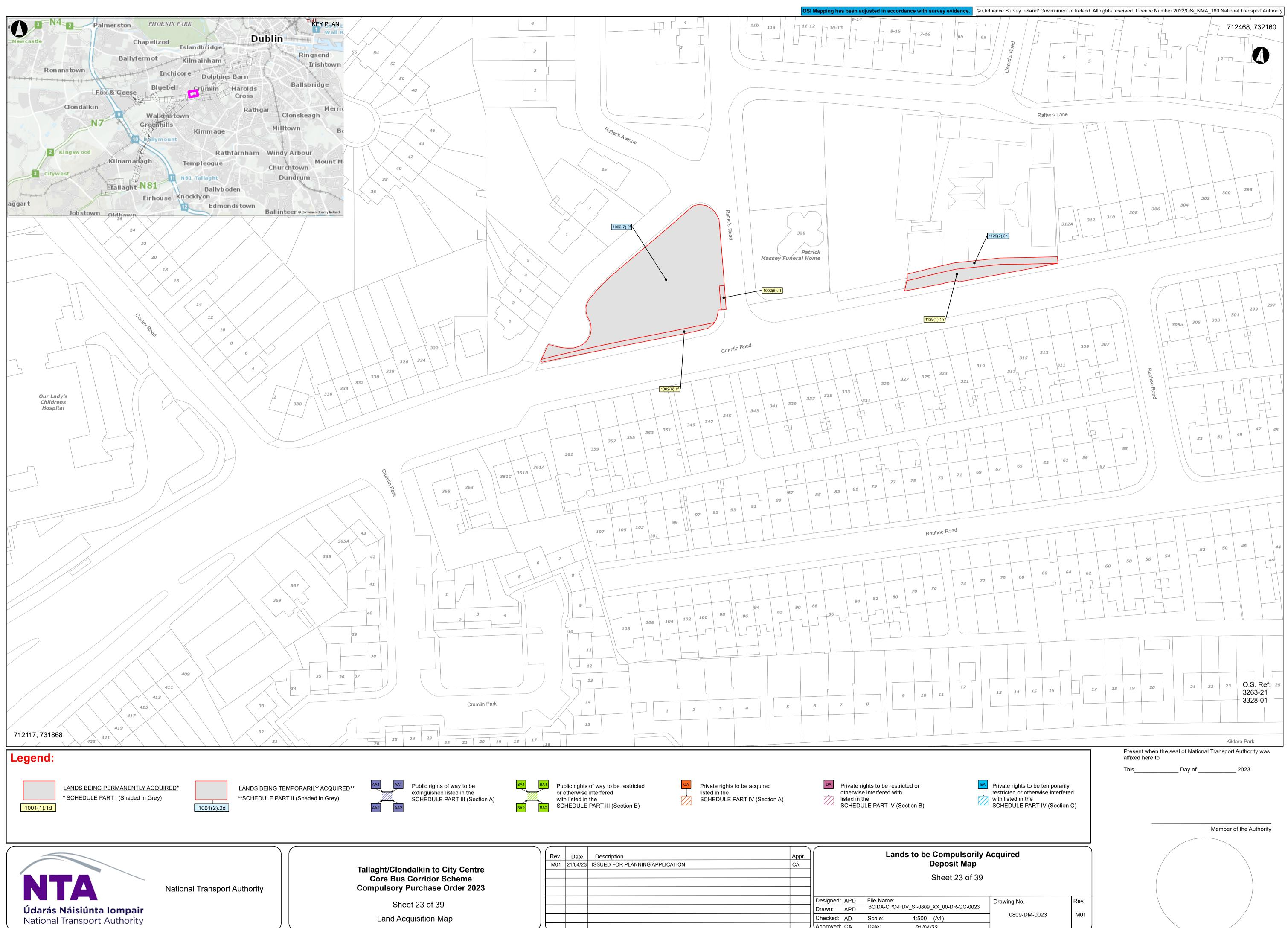
Approved: CA Date: 21/04/23



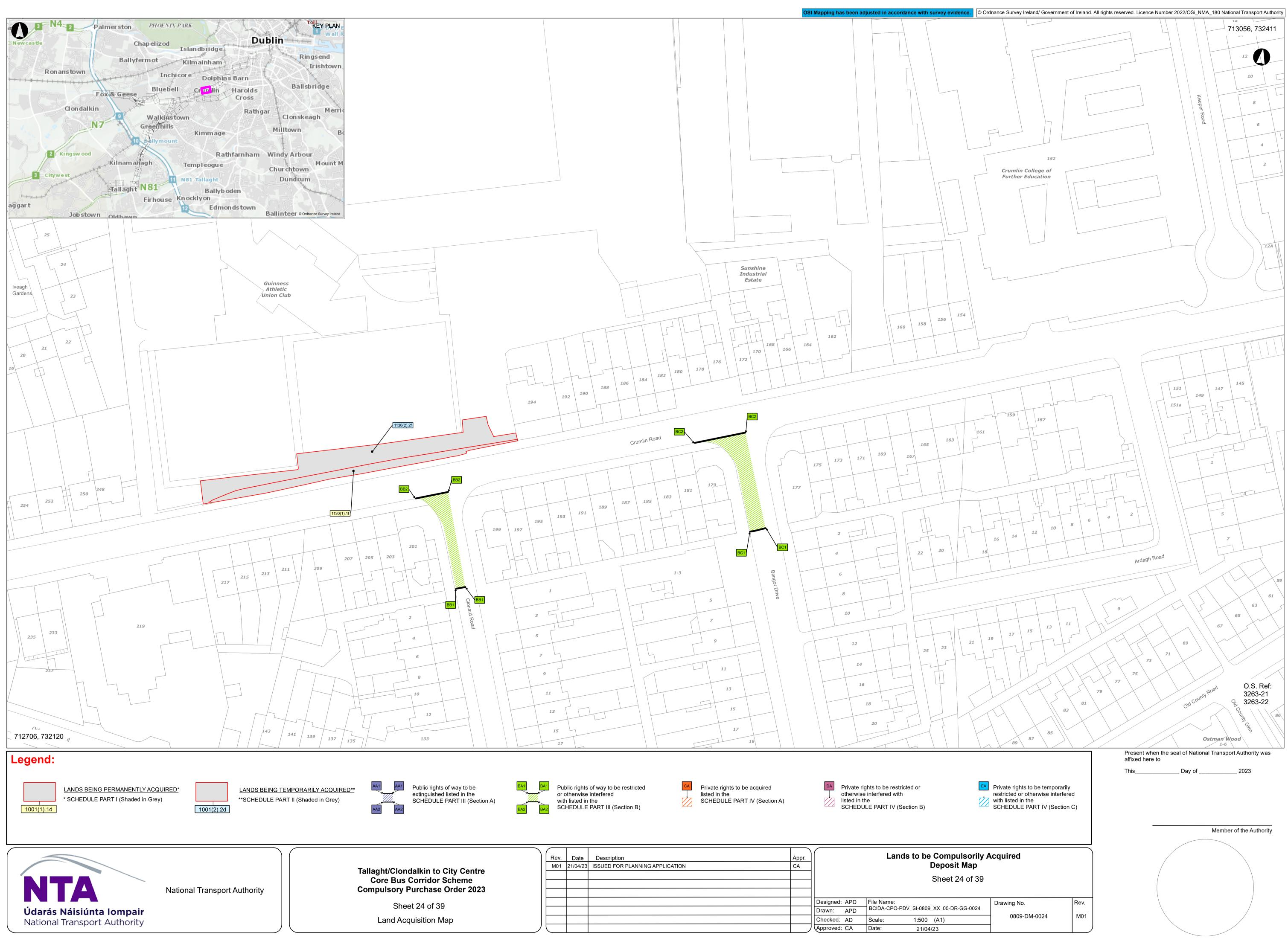


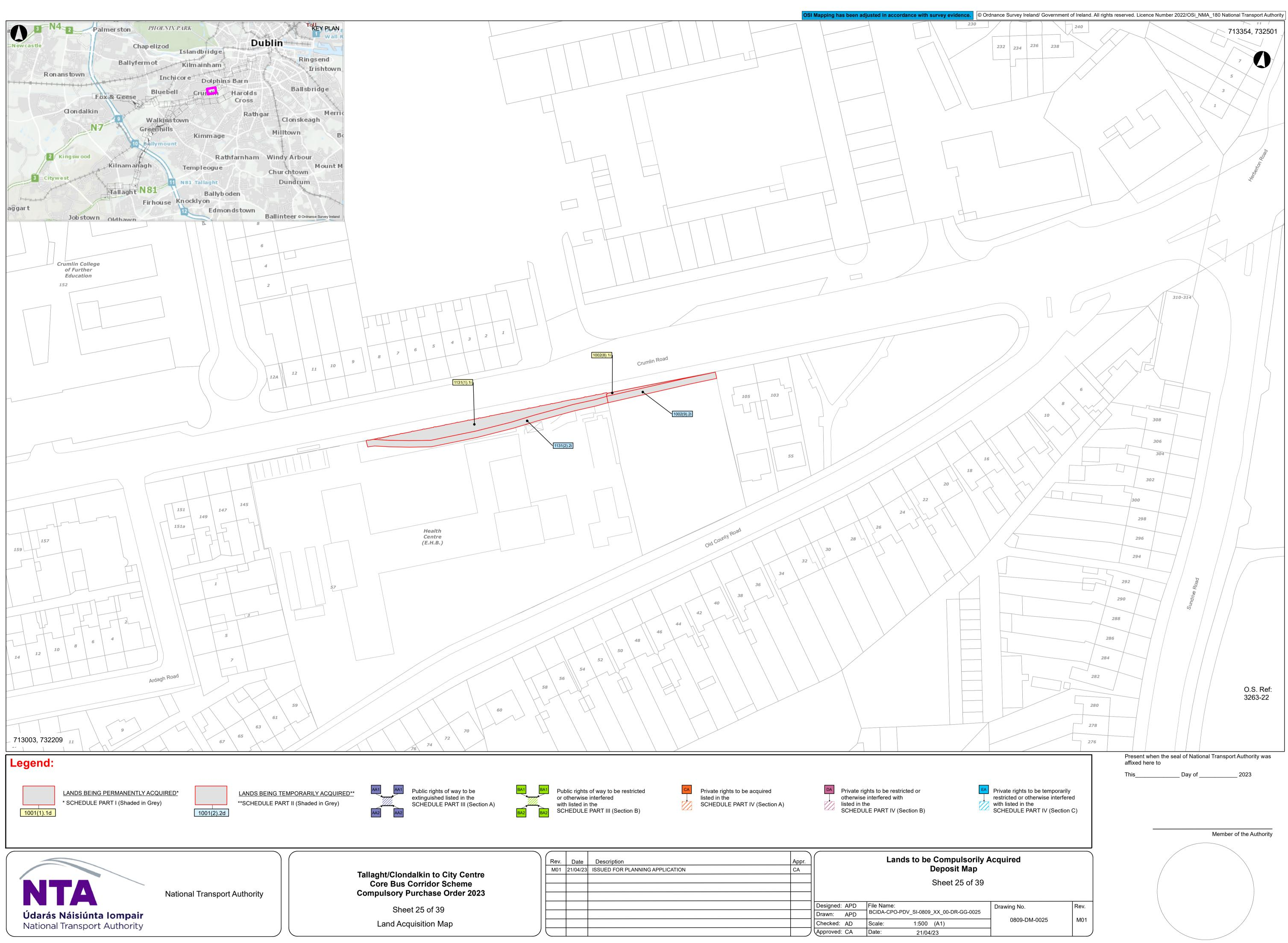
21/04/23

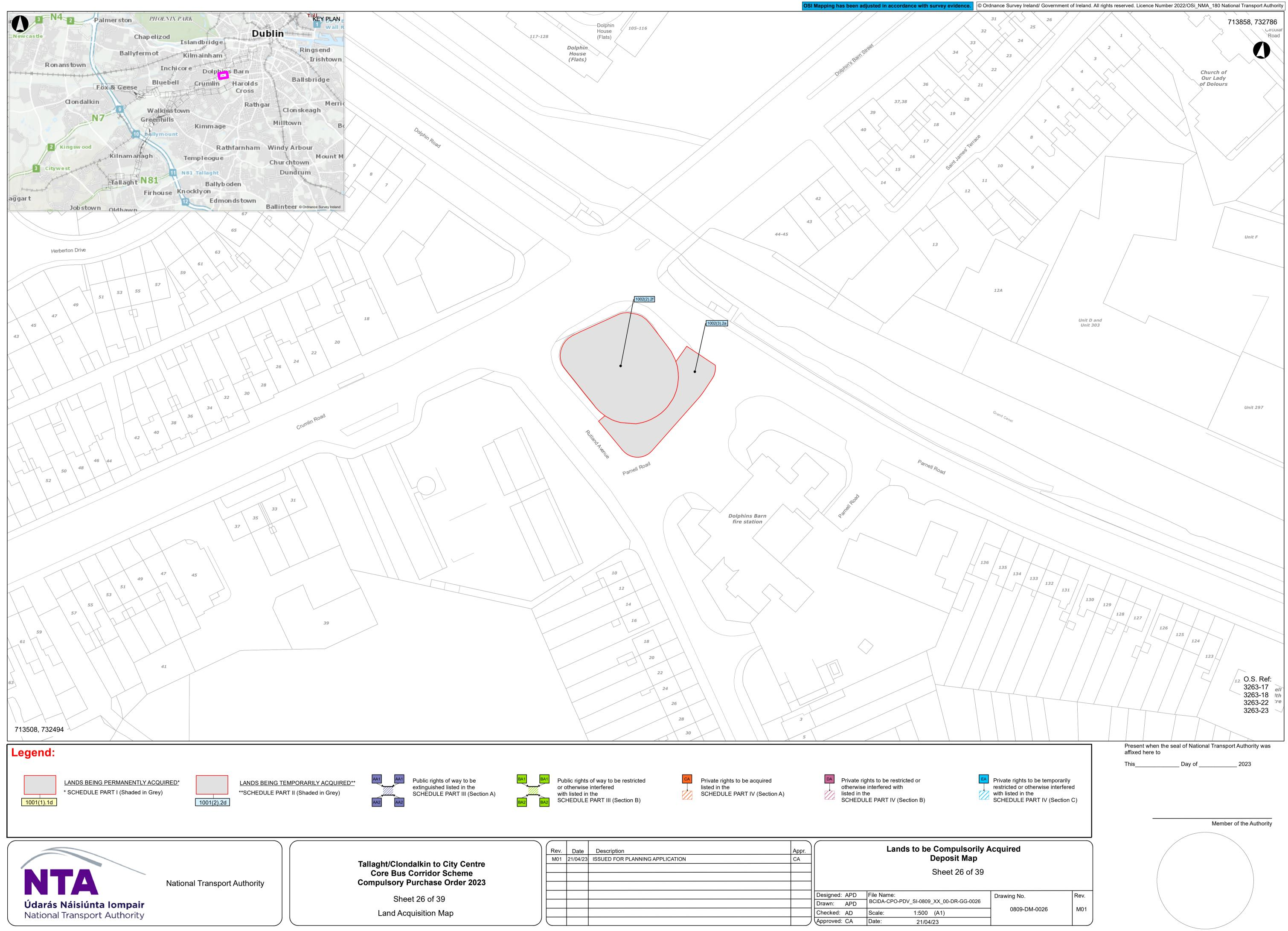


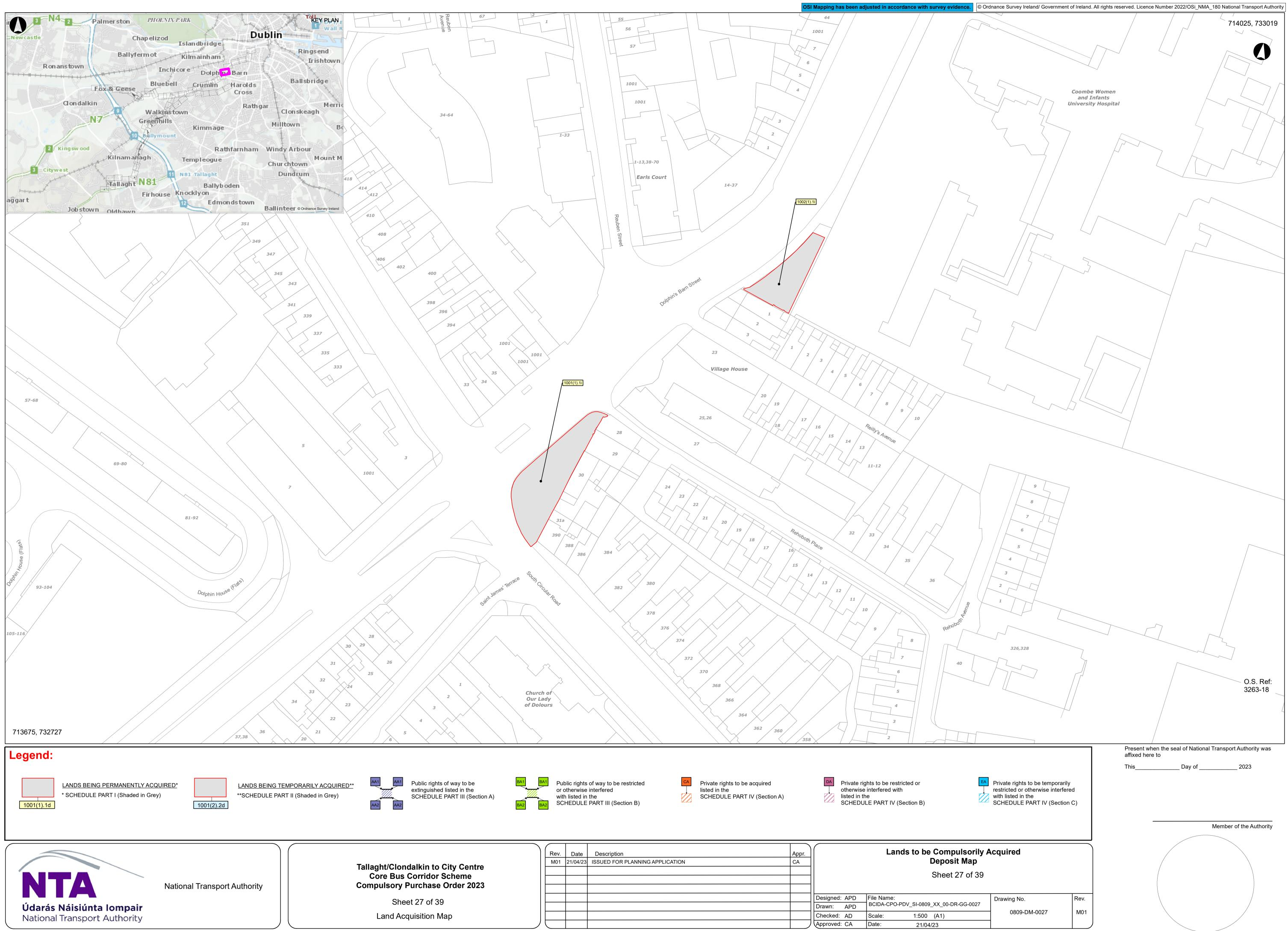


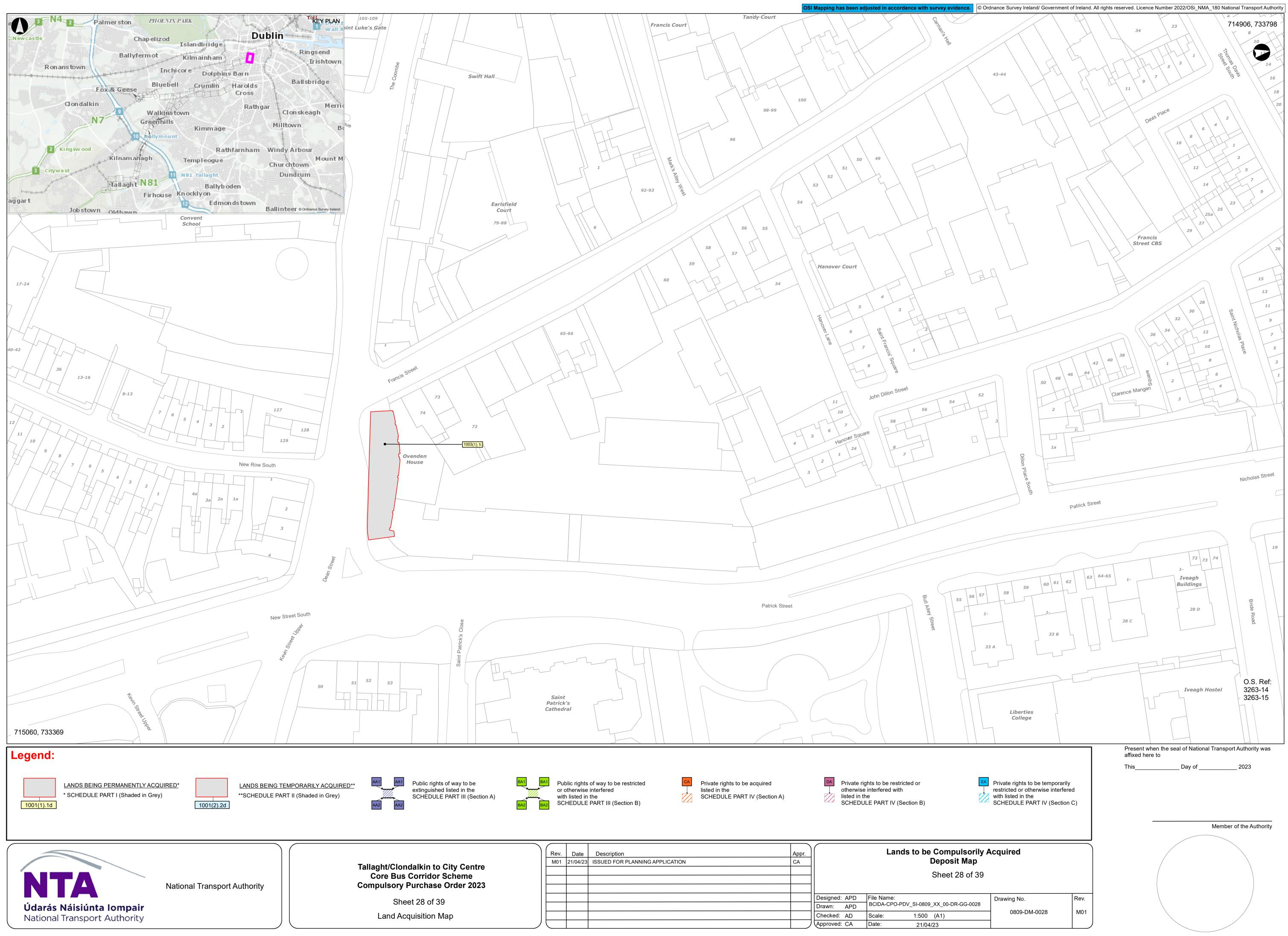
Approved: CA Date: 21/04/23

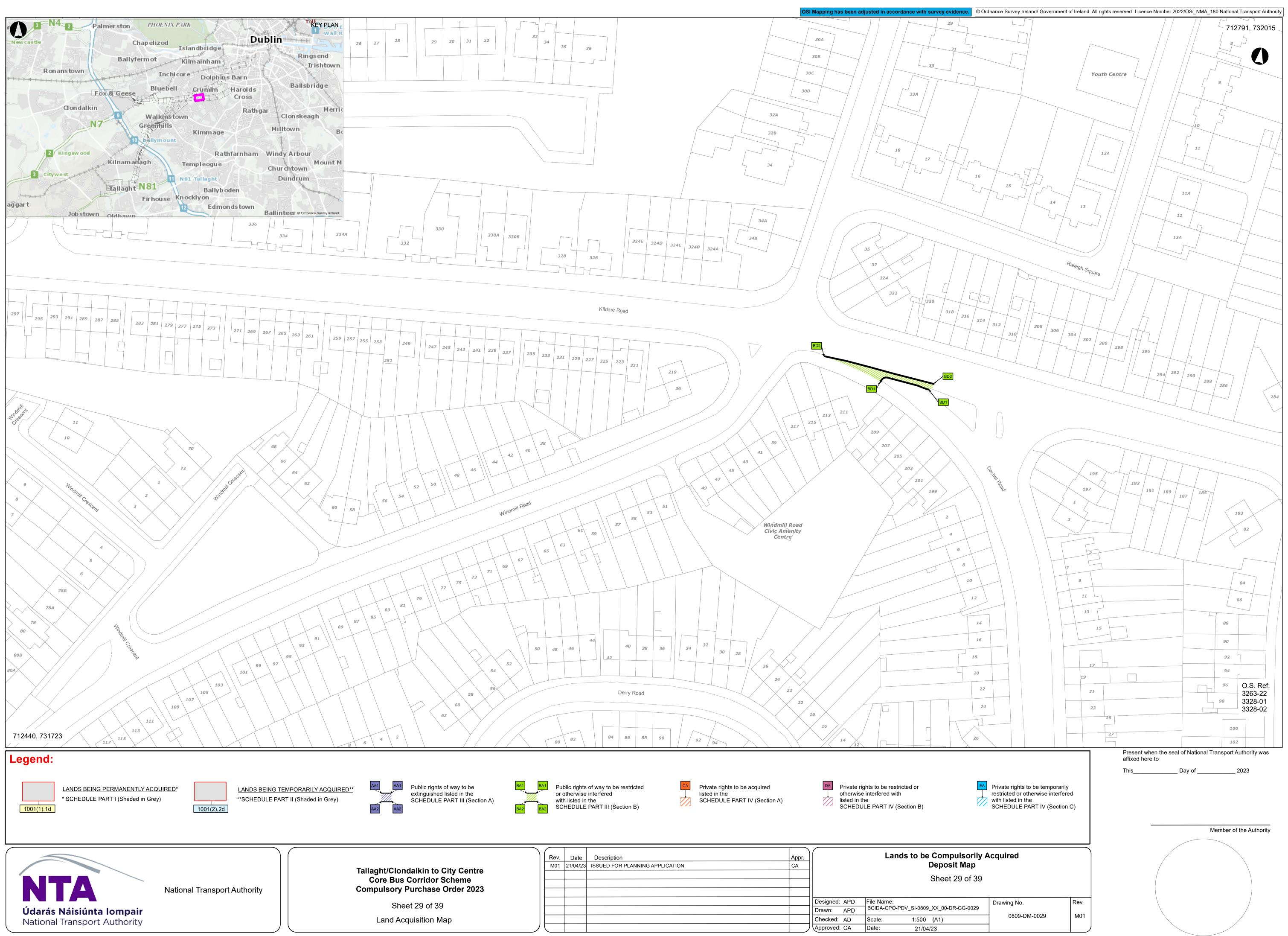


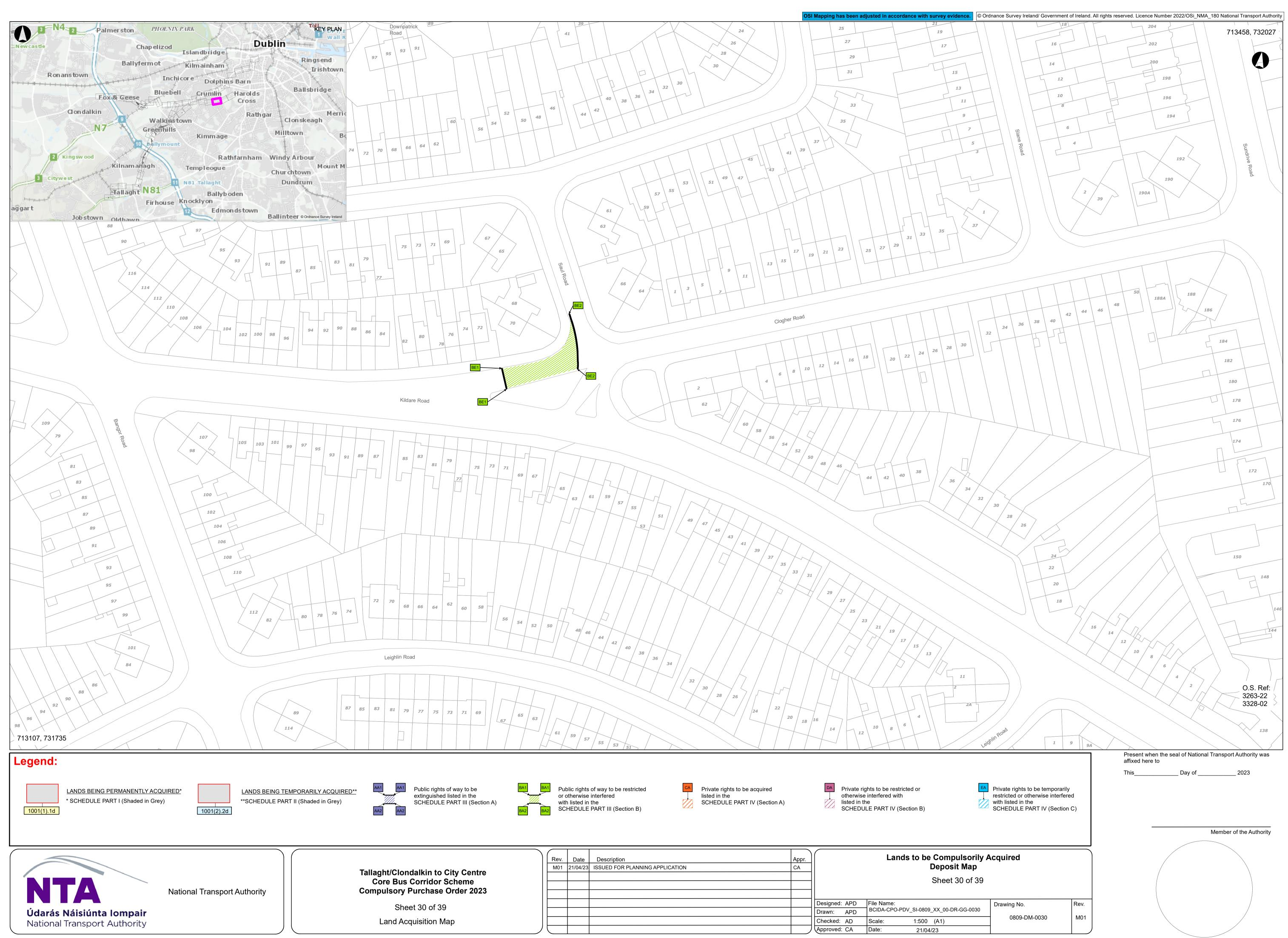




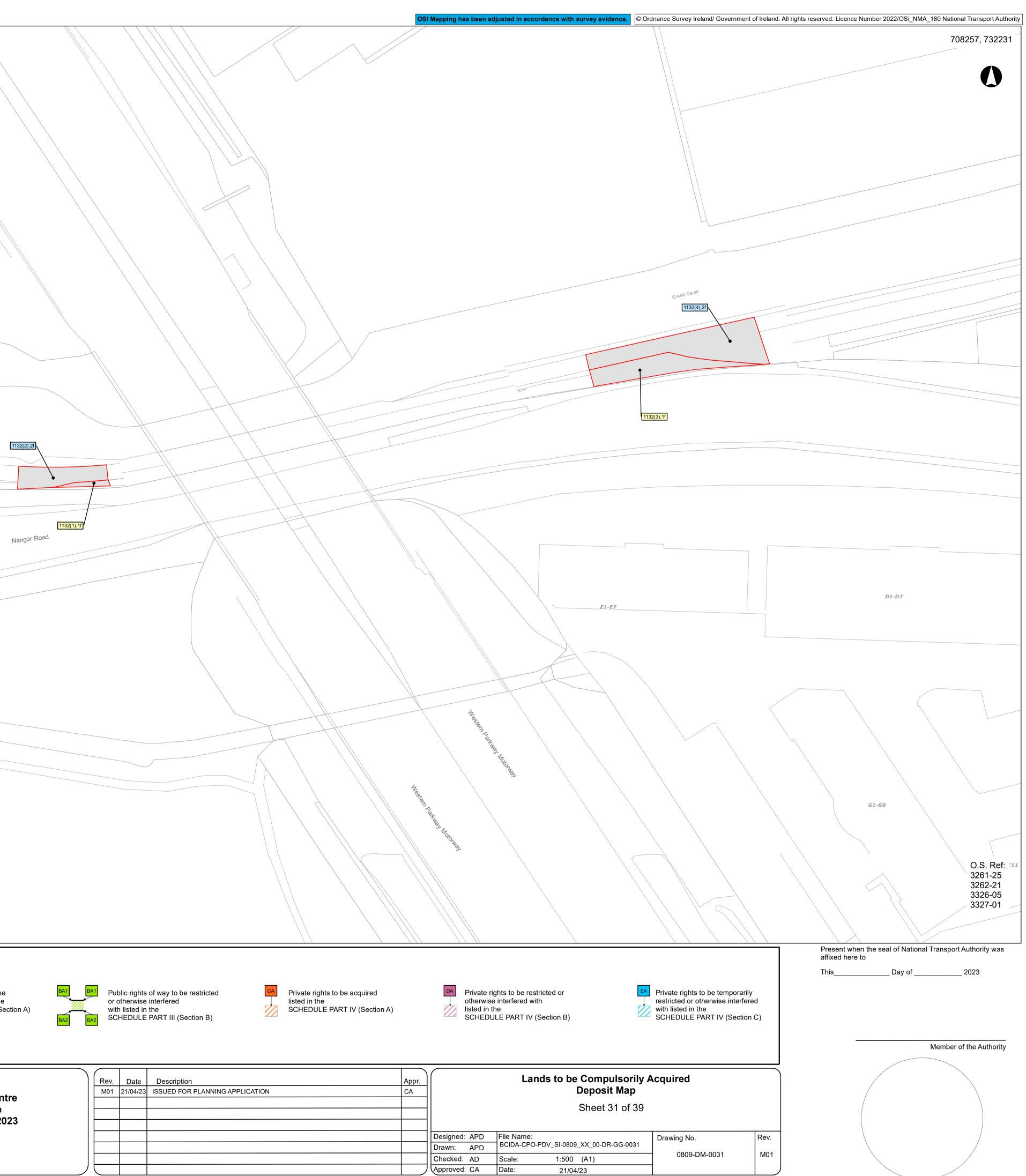









N4 2 KEY PLAN PHOENIX PARK Palmerston Wall Dublin Newcastle Chapelizod Islan dbridge Ringsend Ballyfermot Kilmainham Irishtown Ronanstown Inchicore Dolphins Barn Ballsbridge Bluebell Grunin Harolds E & & Geese Cross Clondalkin Merric Rathgar Walkinstown Clonskeagh Greenhills Milltown Kimmage 2 Kingswood Rathfarnham Windy Arbour Mount M Kilnamanagh Templeogue Chur chtown 3 Citywest Dundrum 181 Tallaght Tallaght N81 Ballyboden 1-t-y-t-Firhouse Knocklyon aggart Edmondstown Ballinteer © Ordnance Survey Ireland Jobstown Oldbawr Yellow 707861, 732005 Meadows 36 Lawn Legend: AA1 AA1 Public rights of way to be extinguished listed in the SCHEDULE PART III (Section A) LANDS BEING PERMANENTLY ACQUIRED* LANDS BEING TEMPORARILY ACQUIRED** * SCHEDULE PART I (Shaded in Grey) **SCHEDULE PART II (Shaded in Grey) AA2 AA2 1001(1).1d 1001(2).2d Tallaght/Clondalkin to City Centre Core Bus Corridor Scheme NTA Compulsory Purchase Order 2023 National Transport Authority Sheet 31 of 39 Údarás Náisiúnta lompair Land Acquisition Map National Transport Authority

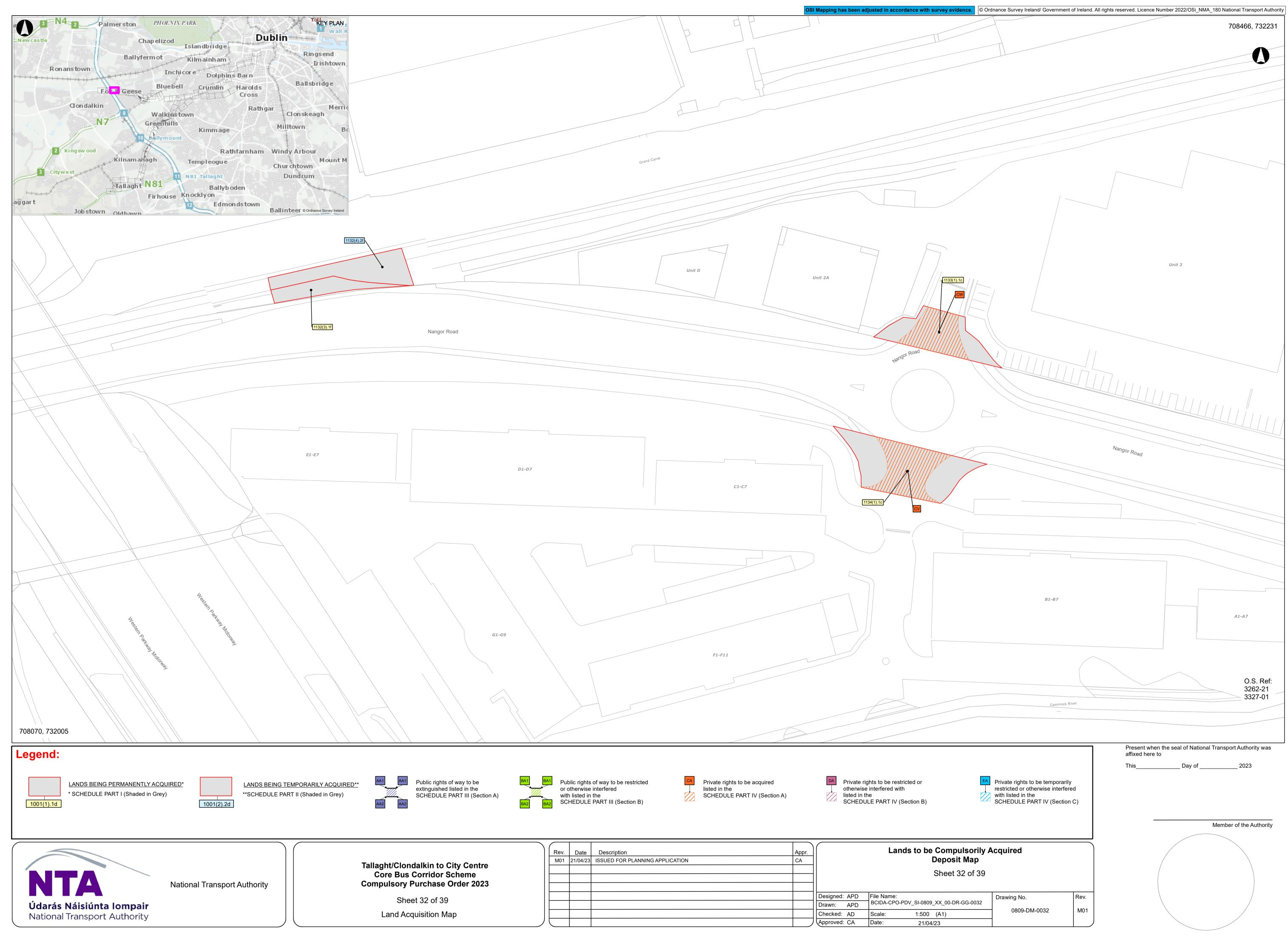


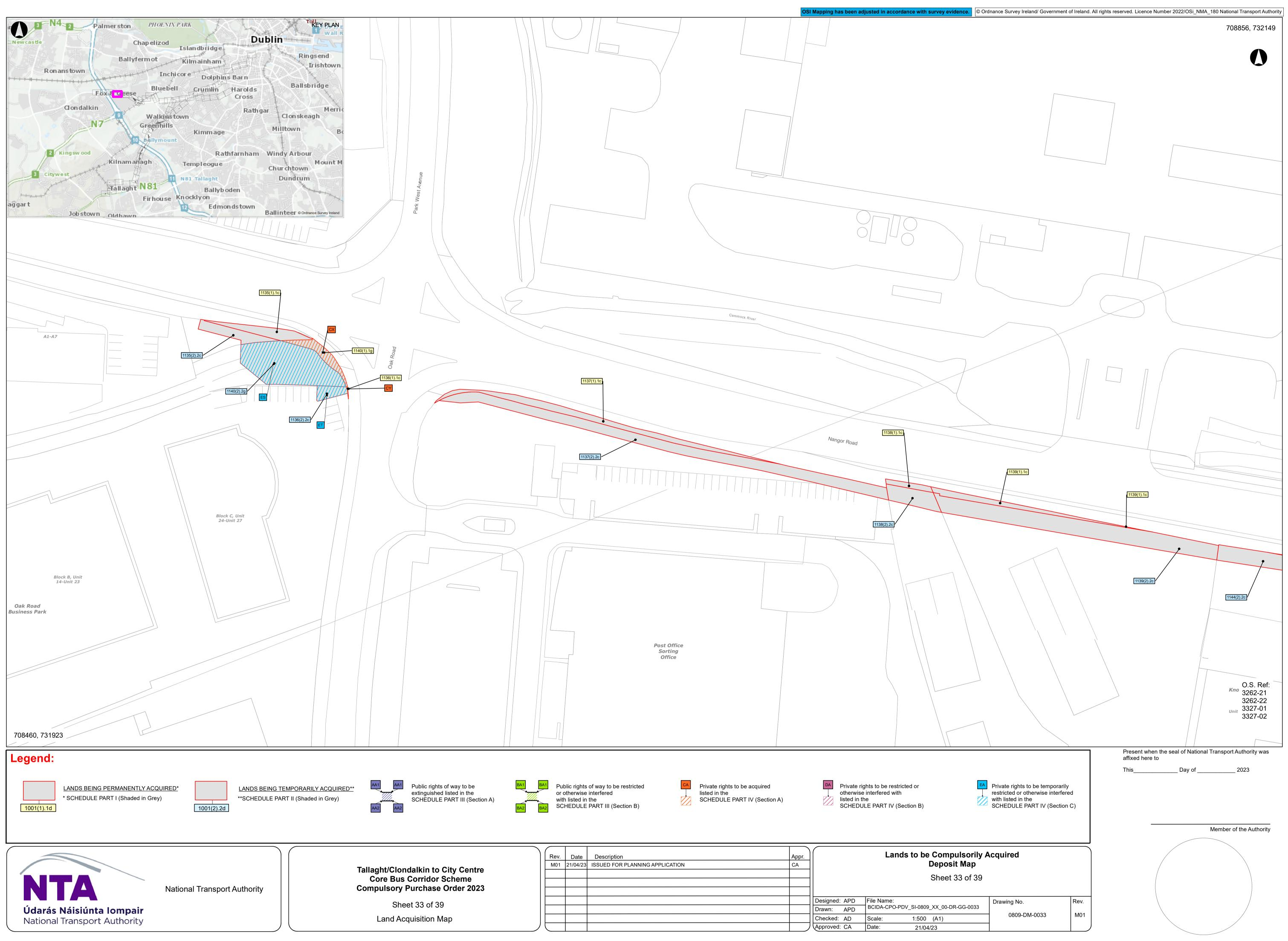


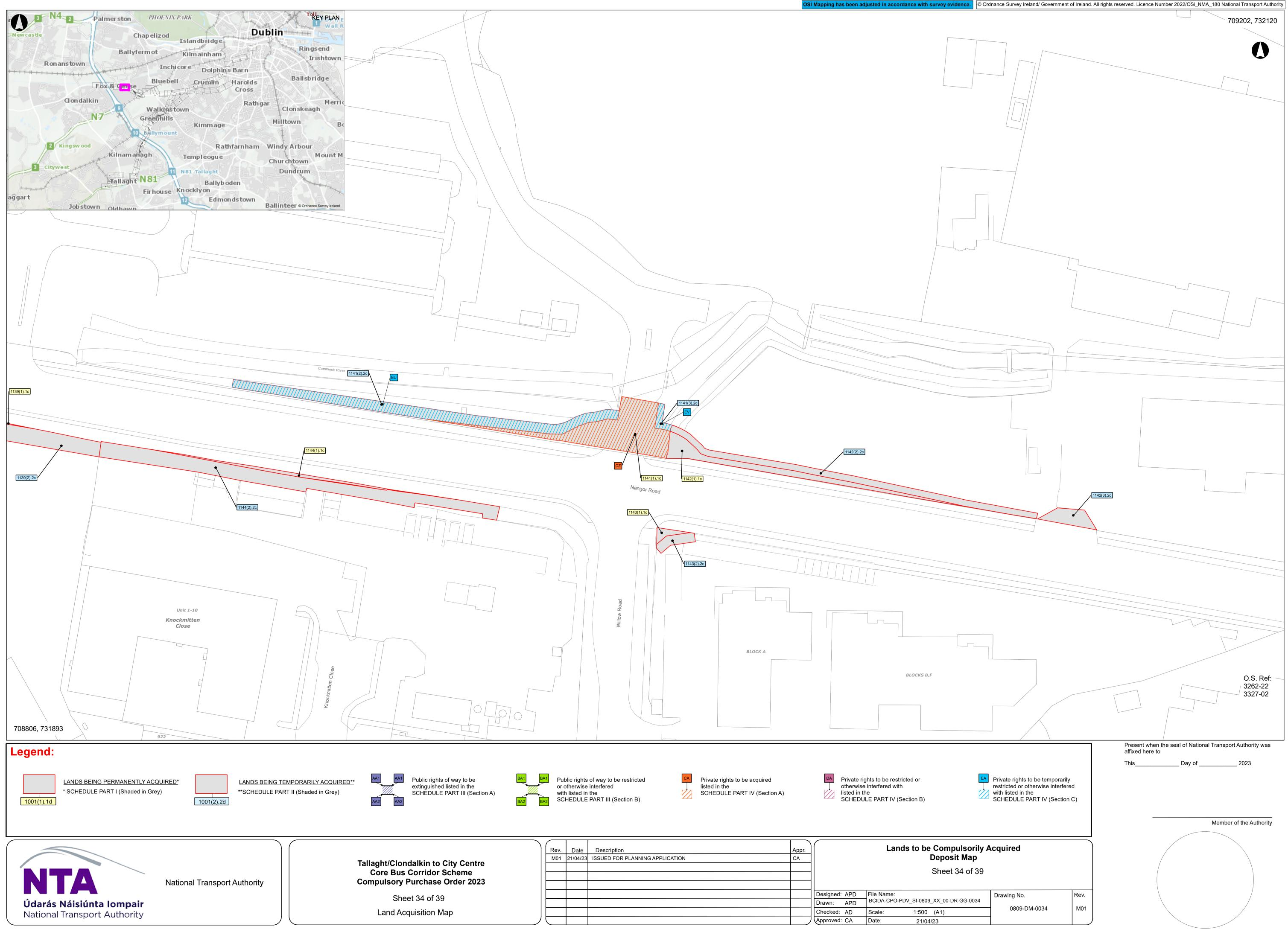


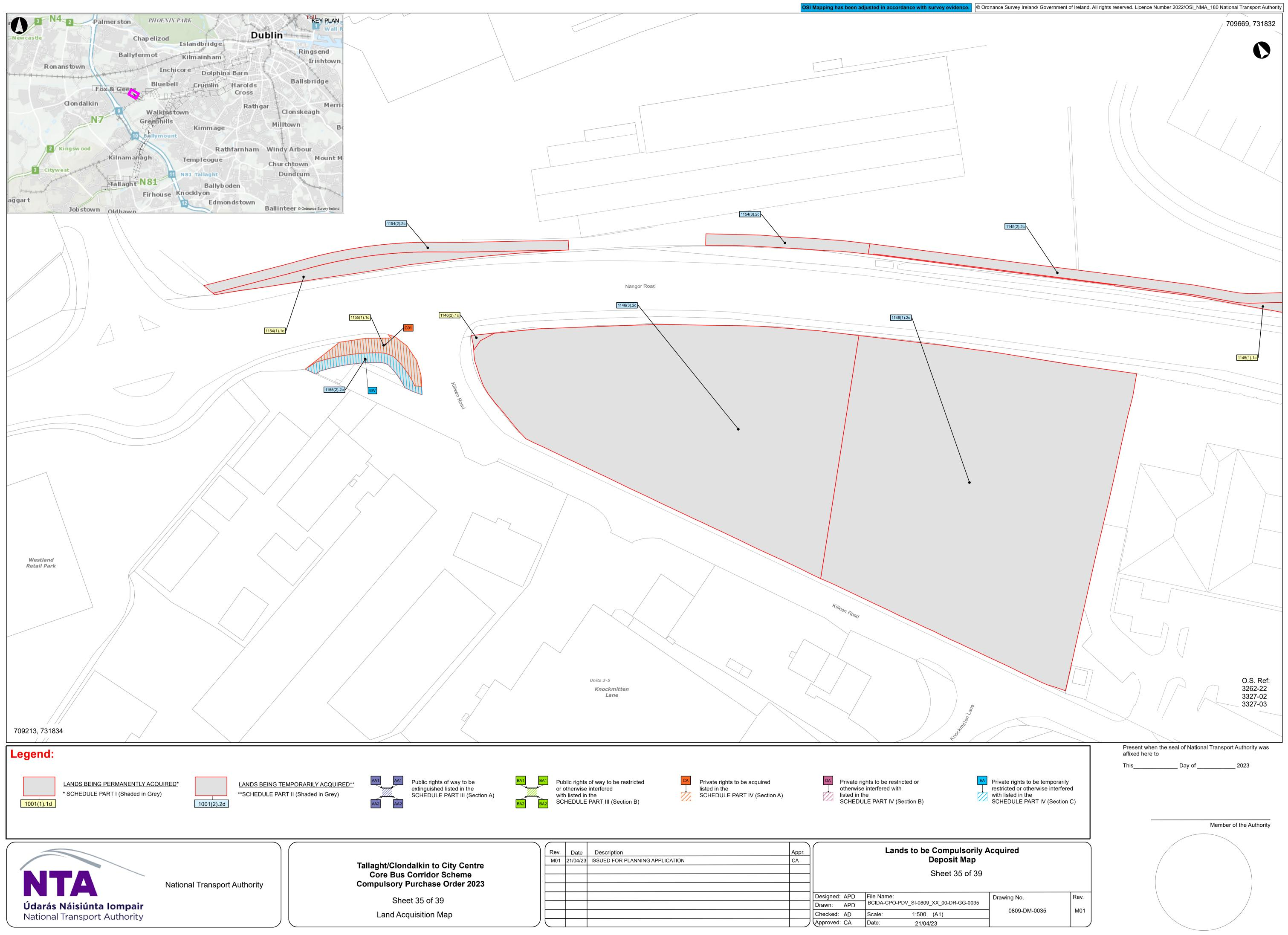


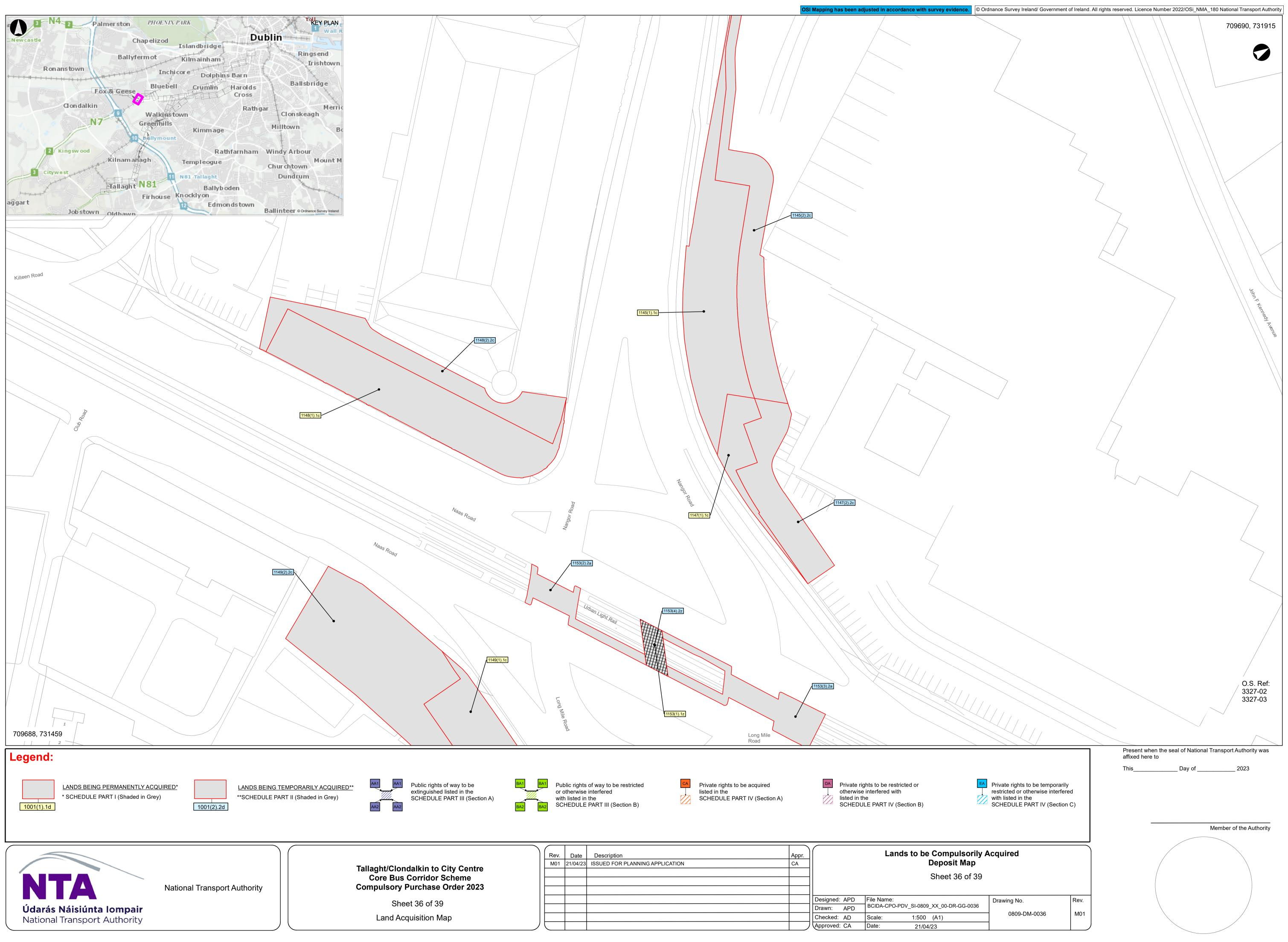


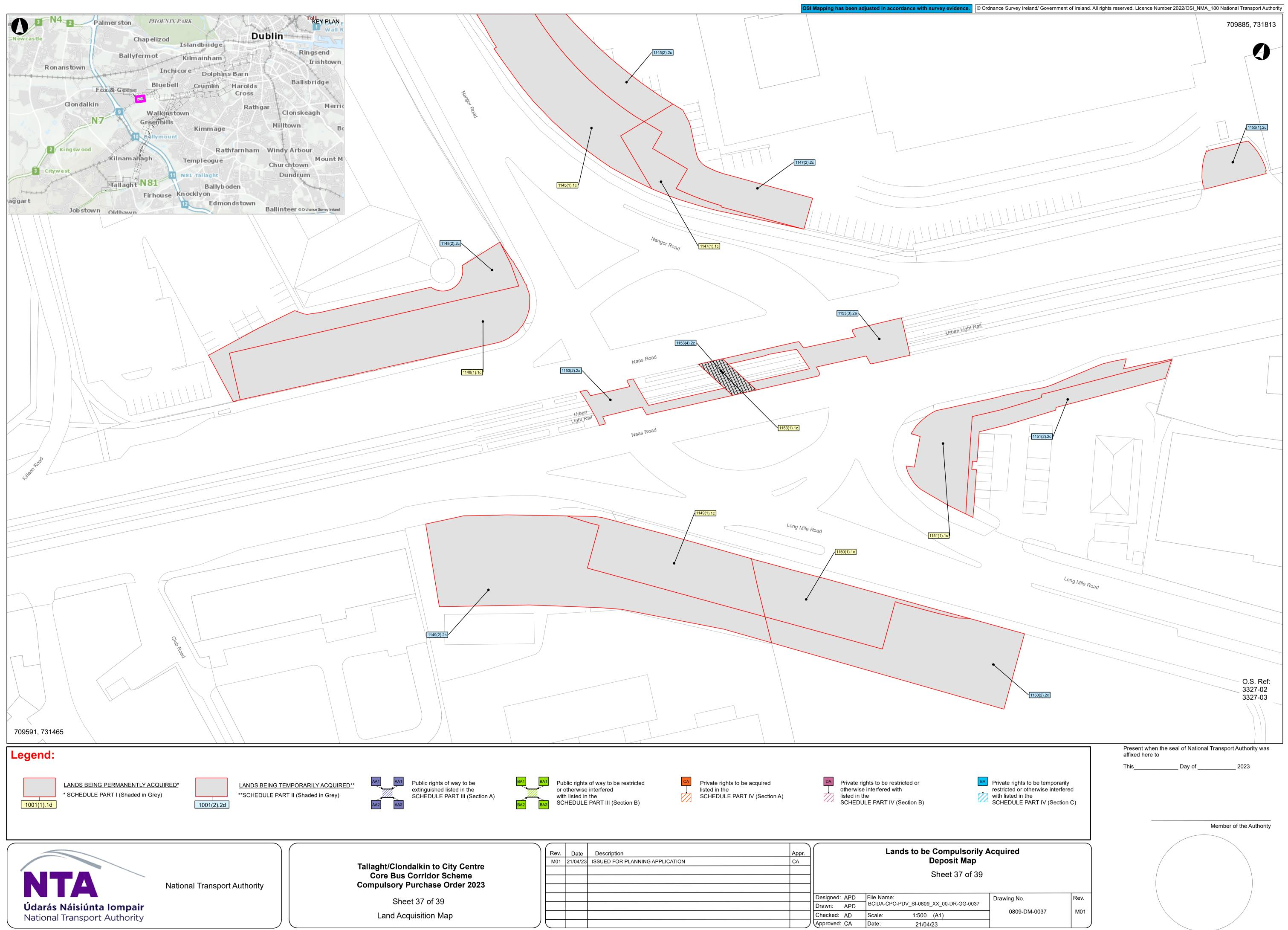


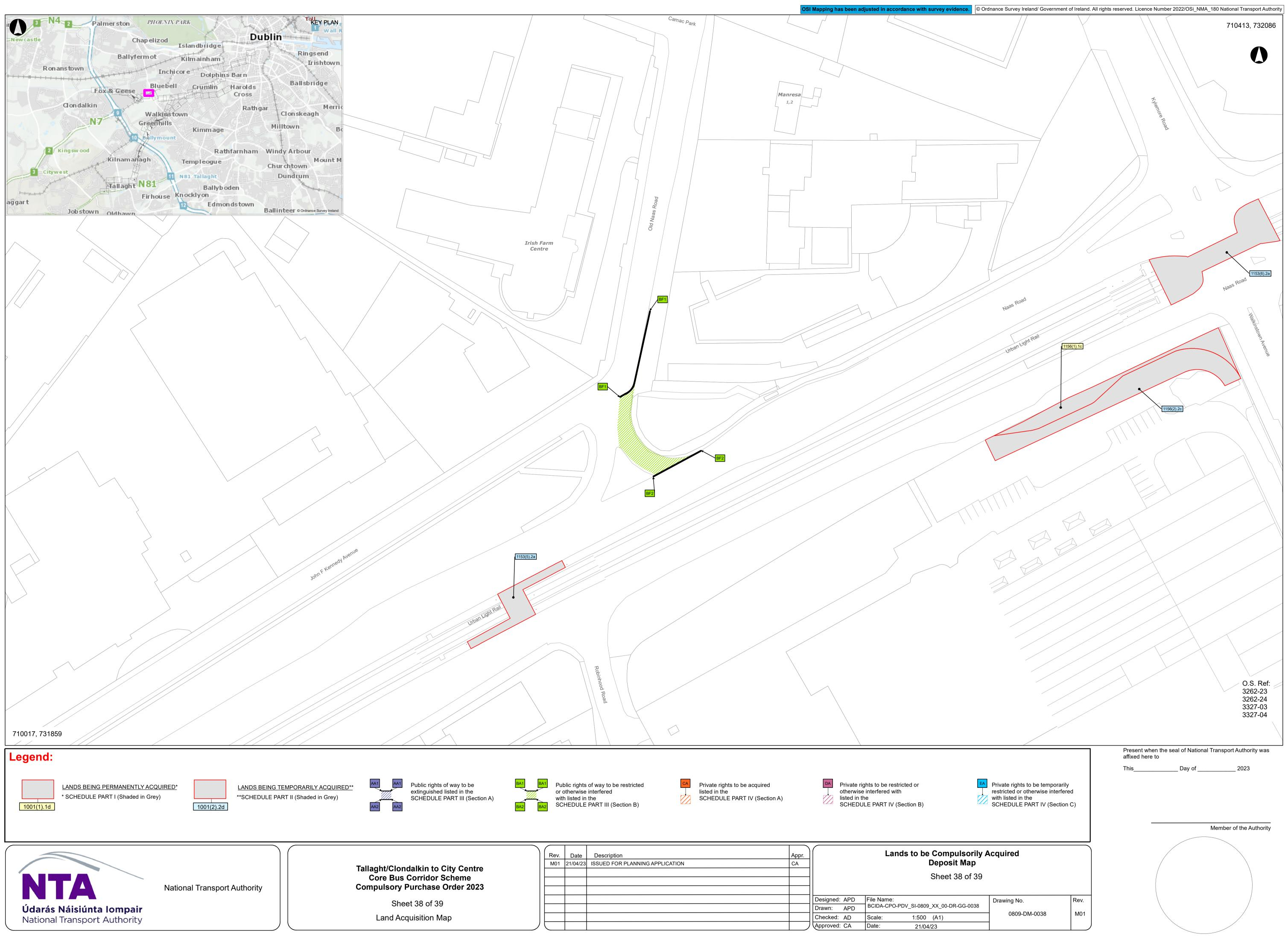


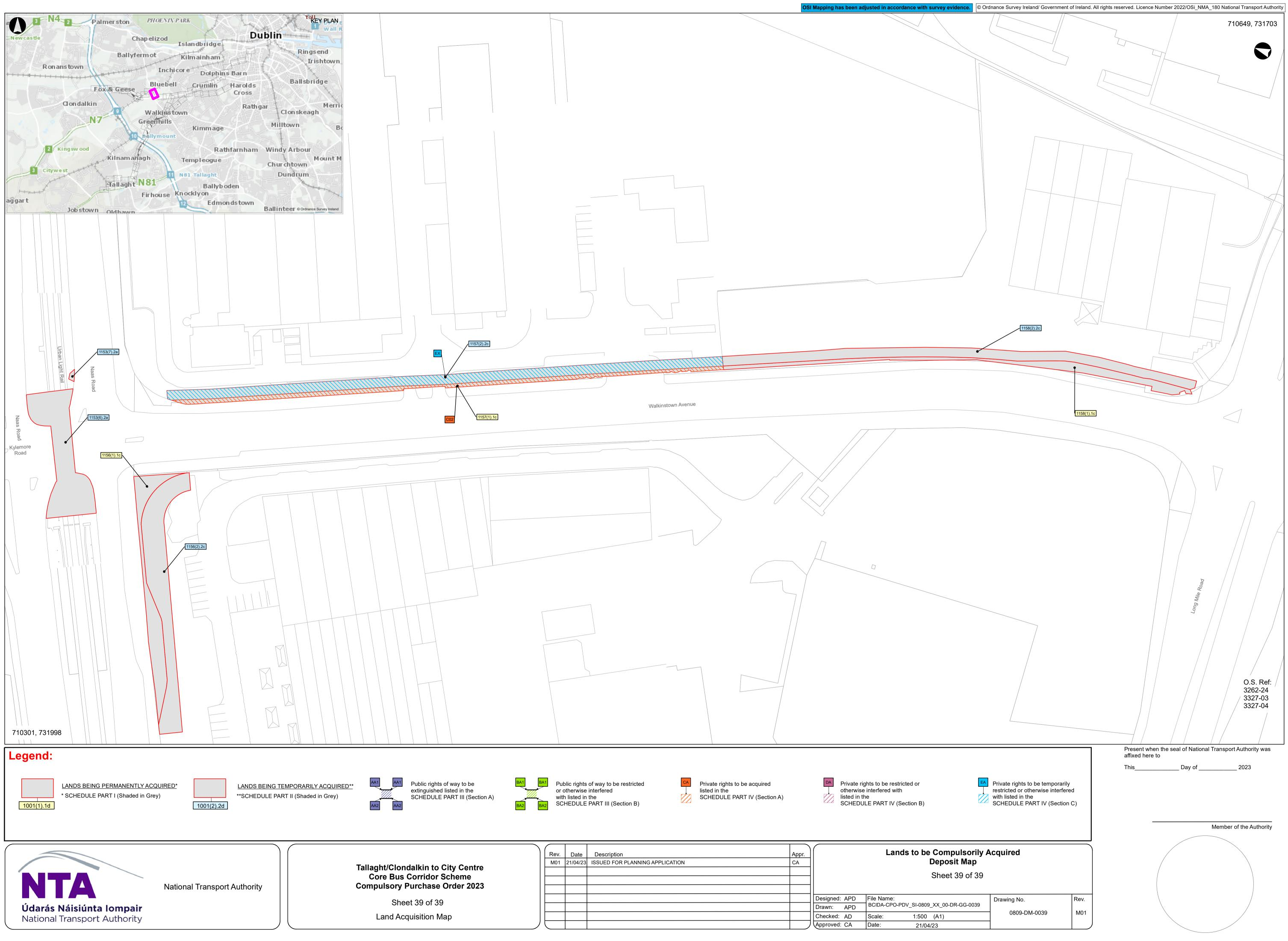
















National Transport Authority Dún Scéine Harcourt Lane Dublin 2 D02 WT20





Project Ireland 2040 Building Ireland's Future

